

April 12, 2022

Gerlinde Bernd
Department of Housing and Community Development
Division of Housing Policy Development
2020 W. El Camino, Suite 500
Sacramento, CA 95833

Subject: Town of Yucca Valley Adopted 2021-2029 Housing Element

Dear Ms. Bernd:

We are pleased to submit the adopted 2021-2029 Yucca Valley Housing Element for its final 60-day review. This Housing Element describes the Town's updated plan for addressing the housing needs of its residents through October 15, 2029. As stated in your letter dated October 11, 2021, the draft housing element submitted on August 12, 2021 would require additional revisions listed in the October 11th letter appendix to be in compliance with state law. The draft housing element was revised to address the October 11th findings letter and resubmitted on October 29th to HCD for a second 60-day review. A second HCD findings letter was received by the Town on December 28, 2021. PlaceWorks emailed additional information to HCD in response to the December 28<sup>th</sup> letter and a discussion between Town staff, HCD, and PlaceWorks staff occurred on January 27, 2022. Based on that discussion and revisions made since then, the City believes that its latest draft fully addresses the issues raised in your previous comment letter. Please find the adopted element and Yucca Valley Town Council Resolution No. 22-15 attached.

The Town is committed to working with the California Department of Housing and Community Development (HCD) to continue to implement the housing element, to ensure the legal adequacy of the general plan, and to preserve local control of land use decisions.

We have greatly appreciated the Department's assistance throughout the process. Please do not hesitate to contact me at (805) 295-1530 or asinsheimer@placeworks.com with any questions.

Sincerely,

**PLACEWORKS** 

Amy Sinsheimer, AICP Senior Associate

Amy Sinshamer

Attached:

Town of Yucca Valley Adopted 2021-2029 Housing Element

Town Council Resolution No. 22-15

#### **RESOLUTION NO. 22-15**

A RESOLUTION OF THE TOWN COUNCIL OF THE TOWN OF YUCCA VALLEY, CALIFORNIA, APPROVING THE UPDATES TO THE HOUSING AND SAFETY ELEMENTS OF THE 2014 YUCCA VALLEY GENERAL PLAN (GENERAL PLAN)

WHEREAS, Section 65300 of the California Government Code of the State of California authorizes cities to prepare long-range comprehensive guides known as general plans; and

WHEREAS, the Town of Yucca Valley has been operating under the General Plan adopted in 1995 along with their respective General Plan text and maps; and

WHEREAS, the Town of Yucca Valley's General Plan complies with Section 65300 in that it meets the state mandate of a general plan; and

WHEREAS, the General Plan advances regional planning policies; and

WHEREAS, Section 65361 limits the amendment of a mandatory element of the General Plan to not more than four (4) times per year; and

WHEREAS, the General Plan contains seven elements: 1) Land Use, 2) Housing; 3) Circulation; 4) Open Space; 5) Conservation; 6) Safety; 7) Noise; and

WHEREAS the Land Use, Housing, Circulation, Open Space, Conservation, Safety and Noise elements are mandatory elements of the General Plan per Section 65302; and

WHEREAS, the Town of Yucca Valley has determined that the existing General Plan required revision to bring the document into conformance with state law and to make all the elements internally consistent; and

WHEREAS, the Town of Yucca Valley has prepared the updates to the 2014 General Plan Update; and

WHEREAS, The Yucca Valley General Plan Update- General Plan Environmental Impact Report (EIR, SCH No. 2012111021) was reviewed, studied, and found to comply with the California Environmental Quality Act (CEQA); and

WHEREAS, the Town of Yucca Valley made The Yucca Valley General Plan Housing and Safety Updates available on the Town's website; and

WHEREAS, the Town of Yucca Valley has developed a Local Hazard Mitigation Plan; and

WHEREAS, the Town's Local Hazard Mitigation Plan adopted on May 2, 2018 has been approved by the Federal Emergency Management Agency; and

WHEREAS, incorporation of the Town of Yucca Valley Hazard Mitigation Plan into the Safety Element of the Town's General Plan by reference, as required by Assembly Bill 2140 to increase opportunities for financial assistance under the California Disaster Assistance Act, will satisfy Government Code Sections 8685.9 and 65302.6 and Commit the Town of Yucca Valley to fulfill the mitigation goals and objectives in the LHMP to reduce potential harm to people and property from future hazard occurrences; and

WHEREAS, the proposed General Plan amendments are hereby declared to be severable and if any proposed amendment is adjudged unconstitutional or otherwise invalid, the remaining proposed amendments shall not be affected thereby; and

WHEREAS, the Planning Commission is responsible for reviewing updates to the General Plan, including associated maps and graphics and related documents and forwarding a recommendation to the Town Council on the adoption of the General Plan and Map; and

WHEREAS, in accordance with California Government Code Section 65300 et. seq., the General Plan has been developed to be comprehensive, internally consistent, long term and to address mandatory elements; and

WHEREAS, the State Department of Housing and community Development (HCD) reviewed the Draft Housing Element for compliance with State Housing Element Law; and

WHEREAS, the Yucca Valley General Plan Elements Update meets all the requirements of such plans as contained in the Planning and Zoning Law (Government Code, sections 65300-65303.4) and all other related laws; and

WHEREAS, the Goals, Policies and Implementation Actions and other relevant content contained in the Yucca Valley General Plan Elements Update, pursuant to Government Code Section 65302.3 (a) are consistent with and do not conflict with the applicable airport land use compatibility policies and criteria contained in the Yucca Valley Airport Comprehensive Land Use Plan; and

WHEREAS, all other legal prerequisites to the adoption of this Resolution have occurred.

NOW, THEREFORE, BE IT RESOLVED BY THE TOWN COUNCIL OF THE TOWN OF YUCCA VALLEY:

SECTION 1. Based on the entire record before the Town Council, all written and oral evidence presented, and the findings made in this Resolution, the Planning Commission of the Town of Yucca Valley recommended that the Town Council amend the General Plan by adoption the 2021 through 2029 Housing Element and the 2021 Safety Element, including incorporating by reference the Town's Local Hazard Mitigation Plan, as adopted in May 2018.

<u>SECTION 2.</u> Based on the entire record before the Town Council and all written and oral evidence presented, the Council finds the General Plan Elements Update promotes the goals and objectives of the Town of Yucca Valley and leaves the General Plan Update a long-term, compatible, integrated, and internally consistent statement of policies.

**SECTION 3.** Based on the entire record before the Town Council and all written and oral evidence presented to the Town Council, the Town Council finds that the environmental effects of the General Plan Update have been analyzed and discussed in compliance with CEQA based upon the attached Addendum to the Yucca Valley General Plan Environmental Impact Report.

<u>SECTION 4.</u> The location and custodian of the documents and any other material which constitute the record of proceedings upon which the Town Council based its decision is as follows: Town Clerk, Town of Yucca Valley, 57090 29 Palms Highway, Yucca Valley CA 92284.

SECTION 5. The Town Clerk shall certify the adoption of the Resolution.

APPROVED AND ADOPTED by the Town of Yucca Valley this 5<sup>th</sup> day of April, 2022.

Mayor

ATTEST:

Town Clerk

APPROVED AS TO FORM:

Town Attorney

#### STATE OF CALIFORNIA

#### **COUNTY OF SAN BERNARDINO**

#### **TOWN OF YUCCA VALLEY**

I, <u>Lesley R. Copeland</u>, Town Clerk of the Town of Yucca Valley, California hereby certify that the foregoing Resolution No. <u>22-15</u> as duly and regularly adopted at a meeting of the Town Council of the Town of Yucca Valley, California at a meeting thereof held on the 5<sup>th</sup> day of April 2022, by the following vote:

Ayes:

Council Members Abel, Denison, Drozd, Lombardo, and Mayor Schooler

Noes:

None

Abstain:

None

Absent:

None

Lesley R. Copeland, CMC

**TOWN CLERK** 



# TOWN OF YUCCA VALLEY

# 2021-2029 HOUSING ELEMENT

Adopted April 5, 2022 Resolution No. 22-15











## TOWN OF YUCCA VALLEY

# 2021-2029 HOUSING ELEMENT

Adopted April 5, 2022 Resolution No. 22-15

for the Town of Yucca Valley



**Prepared By: PlaceWorks** 

3 MacArthur Place, Suite 1100 Santa Ana, California 92707 t: 714.966.9220

# 3. HOUSING









This page intentionally left blank.

## **TABLE OF CONTENTS**

3	Housi	ing Ele	ment	3-1	
	3.1	Housi	ng Diversity	3-3	
	3.2	Neigh	borhood Quality	3-8	
	3.3	Assisted Housing3-12			
	3.4	Housing Conservation and Preservation3-17			
	3.5	Fair Housing3-20			
	3.6	Meeting the RHNA3-26			
3.7 Quantified Objectives		tified Objectives	3-27		
TÆ	ABLES				
Table H-1		I-1 S	Summary of Land Resources, 2021–2029	3-27	
Table H-2			Quantified Objectives by Income Category,	3-28	



This page intentionally left blank.

## 3 HOUSING ELEMENT

The Housing Element is intended to guide residential development and preservation consistent with the overall values of the community and to meet State requirements. The Housing Element provides a framework of housing opportunities designed to meet the specific needs of the towns' existing and future residents. An adequate supply of quality housing that is affordable to a range of household types is fundamental to the economic sustainability and social well-being of Yucca Valley.

#### **Purpose**

The purpose of the Yucca Valley Housing Element is to provide a comprehensive understanding of the existing and projected housing needs within the community and to set forth goals, policies, and programs to enable the Town to address them.

State law (Government Code Section 65580 et seq.) requires every county and incorporated community to prepare a housing plan with programs to meet local housing needs. Unlike most other General Plan elements, which can be updated as the jurisdiction feels appropriate, State law mandates an update to the Housing Element every eight years. Communities that fail to comply with State housing law are subject to updating their Housing Element every four years.

An important part of compliance with State housing law is accommodating the Regional Housing Needs Assessment (RHNA) by identifying opportunities for future housing development. The Town of Yucca Valley was assigned a RHNA of 750 units for the 2021–2029 planning period. This Housing Element contains programs to provide development capacity to meet the RHNA, address other housing concerns such as the improvement and preservation of existing housing, and provide additional content required to comply with State law (Government Code Section 65583).

#### **Relationship to Other Documents**

The Housing Element draws from data provided in the Housing Technical Report. The Housing Technical Report contains a description of the town's housing needs and the constraints and resources to meeting those needs. The Housing Technical Report is organized into five sections:

#### **Regional Housing Needs Assessment:**

The Regional Housing Needs Assessment (RHNA) is an assignment of development potential by income category. Since the RHNA is based on regional growth projections, the RHNA is considered a community's share of the regional projected housing demand. The RHNA represents a minimum amount of residential development that could be accommodated in the town during a time frame established by the State, called a planning period. The current planning period is from 2021 to 2029.





A hillside single-family detached neighborhood.

- Introduction. This includes the statutory authority and requirements for the Housing Element and an overview of the public outreach process.
- Housing Needs. This is an assessment of demographic, housing, economic, and special needs characteristics in the Town of Yucca Valley.
- Housing Constraints. This is an evaluation of existing governmental, market, and environmental constraints to the development, preservation, and conservation of housing in Yucca Valley.
- Land Inventory. This is an analysis of vacant sites that are available to be developed for residential or mixed use during the 2021–2029 planning period.
- Previous Housing Element Progress. This is a summary of progress toward implementing the goals, policies, and programs in the 2014–2021 Housing Element.

The Housing Element is also related to local water and wastewater service planning documents. State law (Government Code Section 65589.7) requires communities to share the Housing Element with water and wastewater service providers. This process is intended to facilitate priority service to affordable housing and ensure that utility plans account for population projections.

Government Code Section 65302 links the updating of the Housing Element with updates to Safety and Open Space and Conservation Elements. This connection was established to ensure adequate flood hazard information and management planning. The Safety and Open Space and Conservation Elements are being updated concurrently with the Housing Element.

Yucca Valley's Housing Element is also related to the San Bernardino County Consolidated Plan. Yucca Valley is a member of the San Bernardino County Urban County Consortium and participates in countywide efforts to receive federal housing and community development funds. These funds are potential resources for affordable housing construction, rehabilitation, and preservation. The San Bernardino County Consolidated Plan is an assessment of existing affordable housing and community development needs that informs the U.S. Department of Housing and Urban Development as part of a federal fund awarding process.

The following goals, policies, and programs are designed to meet State requirements and enable the Town of Yucca Valley to address current and projected housing needs during the 2021–2029 planning period. Program implementation is the responsibility of the Community Development Department, which will coordinate and collaborate with other departments and agencies as needed.

### 3.1 Housing Diversity

An adequate supply of quality housing provides opportunities for residents to live in Yucca Valley, supports future economic growth and our workforce, and raises municipal revenues needed to sustain our community. To meet local needs, the housing stock should include a variety of housing types and supportive community amenities for residents of all ages. A balanced community includes rental and for-sale housing types that are appropriate for different family sizes, lifestyles, and incomes.

#### **GOAL H1**

High quality housing with a variety of development types, sizes, and affordability levels to accommodate the diverse lifestyle and life stage needs of current and future residents.

#### **Policies**

Policy H1-1 Provide a diversity of land uses to encourage residential development with a range of sizes, affordability levels, and amenities.

Policy H1-2 Remove governmental constraints to the development of a variety of housing types, including affordable and multifamily housing.

#### **Programs**

Program H1-1 Incorporate the Corridor Residential Overlay, Mixed Use-Town Center, and Mixed Use-Civic Center land use designations in the adopted General Plan into the Development Code.

Timing: Amend Development Code by the end of 2023.

Responsible Agency: Community Development Department

Funding Source: General Fund



Cactus Garden Apartments.



Program H1-2 Monitor building capacity of all sites within specific plans listed in the Land Inventory to help ensure that adequate lower income capacity is maintained throughout the planning period.

Timing: Annually

Responsible Agency: Community Development

Department

Funding Source: General Fund

**By Right:** When the permitting process does not involve a discretionary review to allow a use in a particular zone. The design of the project, however, is still subject to development standards to ensure quality and protect public health, safety, and welfare. State law requires that several types of housing, including second units, are permitted by right in appropriate zones.

Accessory Dwelling Unit: Small, separate living quarters located on the same site or in the same structure as a primary dwelling. An accessory dwelling unit can be rented, but cannot be sold separately from the main house.

**Single Room Occupancy Unit:** A oneroom rental unit intended to be occupied by one person. These units may contain complete kitchen or bathroom facilities or have shared facilities.

**Emergency Shelter:** Housing for homeless persons that is limited to stays of no more than six months.

**Transitional Housing:** Rental housing operated under programs that provide assistance for stays of at least six months.

**Supportive Housing:** Housing with no limit on length of stay that is linked to on-site or off-site services to assist the resident.

Program H1-3

Encourage housing types that address the housing needs of small, lower income households by continuing to allow accessory dwelling units in multiple zones and also continuing to permit single room occupancy units through a conditional use permit in the Industrial zone. The accessory dwelling unit regulations, including parking requirements, will be updated to comply with current State law. The Town will promote the opportunity to develop accessory dwelling units to the public in high resource neighborhoods located within the area bounded by Highway 62 to Kickapoo Trail, Navajo Trail to Acoma Trail, San Andreas Road to Sage Avenue, Onaga Trail to Balsa Avenue, Arcadia Trail to Avalon Avenue, and Highway 62 to the town boundaries and in neighborhoods of concentrated poverty delineated by Highway 62, the east by Highway 247 and north and west by Sunnyslope Drive to Shawnee Trail, Sunland Drive to Camino del Cielo Trail, Coyote Trail to Camino del Cielo Trail, Benecia Trail to Fairway Drive, and Pinon Drive to Rockaway Avenue as a strategy to increase the supply of affordable housing and reduce displacement risk by raising awareness of this through pre-application meetings, updating the Town's website, and developing marketing strategy to encourage homeowners located in high resource areas south of Highway 62 to develop ADUs affordable to lower income households. The marketing program will include developing engaging materials that will be available at Town meetings and public events, as well as online, and include a strategy to proactively outreach to homeowners, both directly and through community-based partners

to promote ADU development for lower income households.

Timing: Update accessory dwelling unit regulations by the end of 2023 and make necessary updates to the Town's website in early 2024 to reflect updates; develop ADU marketing strategy in early 2024 and implement by July 2024, continuing program throughout planning period; implementation of regulations governing single room occupancy units is ongoing; ongoing public education about accessory dwelling units

Responsible Agency: Community Development Department and Town Council

Funding Source: General Fund, State grants

Quantified Objective: Over the course of the planning period, develop 4 accessory dwelling units in areas designated as high resource with at least 2 units affordable to lower income households.

Program H1-4 Continue to allow emergency shelters without discretionary review in the Industrial zone. Amend the operational standards for emergency shelters for consistency with State law, including standards related to distance between shelters. This is in accordance with Government Code Section 65583(a)(4).

Timing: Amend emergency shelter operational standards by the end of 2023.

Responsible Agency: Community Development Department and Town Council

Funding Source: General Fund, State grants

Program H1-5 Continue to provide technical assistance to facilitate lot consolidation in the Old Town Specific Plan area and seek opportunities to streamline the approval process by meeting with developers annually to identify barriers to housing development, supporting efforts to increase housing supply in the Highway 62 corridor.



Timing: As applications are received or potential applicants approach the Town about projects in the Old Town Specific Plan; meet with developers annually.

Responsible Agency: Community Development Department

Funding Source: General Fund

Program H1-6 Encourage applicants of new multifamily and single-family attached projects to include units with two or more bedrooms to accommodate the housing needs of Yucca Valley families. Raise awareness of this need through pre-application meetings and through the Town's website.

Timing: Update the website by June 2022.

Responsible Agency: Community Development Department

Funding Source: General Fund

Program H1-7 To address AB 686 and County fair housing goals, the Town will amend the Development Code to permit residential care facilities serving seven or more people with a Site Plan and Design Review Permit in all zones that permit residential uses of the same type, in accordance with State law and the Town's definition of family. Residential care facilities would still be subject to State licensing.

Timing: Amend zoning by the end of 2023.

Responsible Agency: Community Development Department

Funding Source: General Fund, State grants

Program H1-8 The Town will review its Development Code to ensure compliance with AB 2162 related to allowing supportive housing. The Development Code will be reviewed to assess whether supportive housing is allowed without discretionary review in all zoning districts that allow multifamily housing or mixed-use development, including nonresidential zoning districts, as applicable. If it is determined that the

Special Use Permit: Review procedure that allows the Town to evaluate proposed development and determine its consistency with the General Plan, the Development code and applicable Town ordinances. This type of permit is a staff-level review, giving the Director reviewing authority. When approving an application for a Special Use Permit, the Director may impose conditions to ensure compliance with the Development Code.

allowed uses in the Development Code are not in compliance with AB 2162, the Town will revise the allowed uses along with corresponding development standards, as detailed in AB 2162.

Timing: Review the Development Code by the summer of 2023; if needed, amend zoning by the end of 2023.

Responsible Agency: Community Development Department

Funding Source: General Fund, State grants

Program H1-9 Amend the Development Code to allow lowbarrier navigation centers without discretionary review in compliance with AB 101 in areas zoned for mixed use and nonresidential zones permitting multifamily uses.

Timing: Amend zoning by the end of 2023.

Responsible Agency: Community Development Department

Funding Source: General Fund, State grants

Program H1-10 To encourage farmworker housing, as needed, the Town will amend the existing relevant regulations in the Development Code to identify farmworker/ employee housing as a residential use in the use tables. The Development Code will be amended to ensure that permit processing procedures for farmworker housing do not conflict with Health and Safety Code, Section 17021.5, which states that farmworker housing for six or fewer employees should be "deemed a single-family structure with a residential land use designation," Section 17021.6, which states that for "employee housing consisting of no more than 36 beds in a group quarters or 12 units or spaces designed for use by a single family or household ... [n]o CUP, zoning variance, or other discretionary zoning clearance shall be required of this employee housing that is not required of any other agricultural activity in the same zone," and Section 17021.8 which requires ministerial approval of certain farmworker housing projects that meet the criteria in that section.



Timing: Within two years of Housing Element adoption

Responsible Agency: Community Development Department

Funding Source: General Fund

Program H1-11 The Town will update the Development Code to specify the maximum allowable dimensions for parcels great than one acre in the R-S zoning districts.

Timing: Within two years of Housing Element adoption

Responsible Agency: Community Development Department

Funding Source: General Fund

## 3.2 Neighborhood Quality

Neighborhoods require infrastructure, public services, and other facilities and amenities to support a variety of household needs. However, many existing residential areas do not have sidewalks or paved roads, and a portion of the community will transition from septic to sewer service during the planning period. Investing in infrastructure improves neighborhoods and adds to economic stability and Yucca Valley's overall quality of life. Yucca Valley's reputation and longevity require that neighborhoods are high quality, sustainable places to live, raise children, and retire.

#### **GOAL H2**

Stable, sustainable neighborhoods served by parks, infrastructure, and other public services and amenities.



Policy H2-1 Revitalize the core of the community with new housing that capitalizes on existing and planned public facilities.

Policy H2-2 Encourage new development and rehabilitation efforts to maximize energy efficiency through architectural and landscape design and the use of renewable resources and conservation.



A neighborhood with curbs, gutters and paved roads.

#### **Programs**

Program H2-1

Concentrate higher density residential with a variety of unit sizes in proximity to public transit, public facilities, and commercial uses. This will create an accessible and convenient living environment for seniors, persons with disabilities, and lower income families. The Town will in promote development high-resource neighborhoods in the area bounded by Highway 62 to Kickapoo Trail, Navajo Trail to Acoma Trail, San Andreas Road to Sage Avenue, Onaga Trail to Balsa Avenue, Arcadia Trail to Avalon Avenue, and Highway 62 to the town boundaries and in lowresource neighborhoods located within the area bounded to the south by Highway 62, the east by Highway 247 and north and west by Sunnyslope Drive to Shawnee Trail, Sunland Drive to Camino del Cielo Trail, Coyote Trail to Camino del Cielo Trail, Benecia Trail to Fairway Drive, and Pinon Drive to Rockaway Avenue. Locating higher density residential in the identified neighborhoods is an important place-based revitalization strategy to increase the supply of affordable housing to reduce displacement risk, particularly for extremely low income households, persons with disabilities, and senior residents. The Town will raise awareness of the option to develop in the identified high resource (on parcels zoned C-MU or RM, which permit high density housing) and low resource neighborhoods during pre-application meetings and through the Town website. To support opportunities for housing mobility for lower income households, including special needs Town will proactively groups, the opportunities to encourage a variety of housing types in high resource areas by developing a marketing program for parcels zoned C-MU or RM in high resource areas in southern Yucca Valley. Elements of the marketing program will include developing a map of sites in high resource areas that permit higher density housing to provide to interested developers and meeting with property owners of sites zoned C-MU and RM on an annual basis to discuss opportunities for housing development.



Timing: Regulations to enforce this program were adopted in 2014. Any needed amendments to the Development Code to implement the General Plan will be completed by the end of 2023. proactive marketing strategy to encourage development of variety of housing types in high resource areas south of Highway 62 by end of 2024 and implement by beginning of 2025, continuing the marketing program on an ongoing basis.

Responsible Agency: Community Development Department, Town Council

Funding Source: General Fund, State grants

Quantified Objective: 56 lower income units in areas along Highway 62 designated as low resource; 20 lower income units in high resource areas south of Highway 62

Program H2-2 Encourage developers of affordable or agerestricted housing to confer with local public transportation providers to ensure adequate service to the project area as feasible, prioritizing opportunities in the Highway 62 corridor to revitalization facilitate place-based neighborhoods along Highway 62. This will further the Town's efforts to support the goals of AB 686 related to fair housing goals by facilitating affordable housing to reduce displacement risk and encourage affordable development near essential services.

> Timing: Ongoing as affordable or age-restricted housing is proposed; consultation will occur in the pre-application meetings.

> Responsible Agency: Community Development Department

Funding Source: General Fund, grants

Quantified Objective: 56 lower income units in areas designated as low resource along Highway 62



A residential neighborhood with unpaved roads.

Program H2-3 Continue to provide local water and wastewater service providers with a copy of the Housing Element to inform them of local housing goals. Water and wastewater service for affordable housing projects is a priority, per Government Code Section 95589.7.

Timing: Upon Housing Element adoption

Responsible Agency: Community Development Department

Funding Source: General Fund

Program H2-4 Encourage the use of LEED design principles and other energy efficiency programs to lower energy costs for residents in the long term. Applicants shall be encouraged to use LEED principles in their designs during the pre-application meeting and application review process.

Timing: On a project-by-project basis; consider codifying opportunities for LEED design in the Development Code update

Responsible Agency: Community Development Department

Funding Source: General Fund

Program H2-5 Continue to maintain a Planned Residential Development (PRD) permit ordinance that allows flexibility in development standards to encourage housing construction while preserving natural resources.

Timing: Ongoing

Responsible Agency: Community Development Department

Funding Source: General Fund

Quantified Objective: 40 units serving all income categories.

**LEED:** A sustainable building certification program—Leadership in Energy and Environmental Design—that is operated by the U.S. Green Building Council.



Program H2-6 Throughout the planning period, the Town will monitor the status of Site Plan and Design Review applications in the C-MU, R-M-4, R-M-8, R-M-10, and R-M-14 zones for potential constraints to proposed housing developments due to the review process.

Timing: Ongoing, as applications are received

Responsible Agency: Community Development Department

Funding Source: General Fund

Program H2-7 Continue to enforce Town Codes on property development and maintenance. Use the Code Enforcement program as the primary tool for the Town to identify and confirm dwelling units that are unsafe to occupy and initiate appropriate action to bring substandard housing units into compliance for the improvement of overall housing conditions in Yucca Valley and to minimize the impact of substandard housing on displacement risk for lower income households.

Timing: Ongoing

Responsible Agency: Code Compliance Division

Funding Source: General Fund

Quantified Objective: Rehabilitation of at least three units.

### 3.3 Assisted Housing

Subsidized housing is an important resource for lower income households. Without tax increment financing through redevelopment agencies, it is a greater challenge to assist residents with securing adequate and affordable housing. Leveraging and combining multiple resources may be necessary to assist lower and moderate income households, but especially to serve extremely low income households.

#### **GOAL H3**

Affordable housing opportunities for extremely low, very low, low, and moderate income households.

#### **Policies**

Policy H3-1 Support participation in federal, State, regional, and local programs aimed at providing housing opportunities for lower and moderate income households. Streamline affordable housing

projects consistent with State law.

Policy H3-2 Collaborate with appropriate agencies and organizations to provide housing assistance to

Yucca Valley residents.

#### **Programs**

Program H3-1

Continue to seek additional financial resources, including Low Income Housing Tax Credits, for the construction of deed-restricted affordable housing projects. In addition, assist qualified nonprofit organizations, developers, agencies in the preparation of applications for county, State, and federal housing grants and loans for the construction of lower and moderate income housing in Yucca Valley, prioritizing opportunities in the Highway 62 corridor to facilitate place-based revitalization. Additionally, identify opportunities for development in high resource areas by raising awareness of these areas through pre-application meetings and through the Town's website to increase the supply of affordable housing and reduce the risk of displacement for low and extremely low income households. The Town shall process requests that require supportive documentation within 30 days of receipt.

Timing: Look for funding opportunities annually; assist applicants on an ongoing basis

Responsible Agency: Community Development Department

Funding Source: LIHTC, grants

Quantified Objective: 50 lower income units



Program H3-2 Continue to update the Density Bonus Ordinance (when amended by the State) to incentivize affordable housing.

Timing: Amend Development Code to update Density Bonus regulations by the end of 2023 and every two years thereafter if changes to State law have occurred

Responsible Agency: Community Development Department, Town Council

Funding Source: General Fund, State grants

Program H3-3 Maintain membership in the San Bernardino County Urban County Consortium and attend regular meetings to participate in the County's efforts to obtain federal funding for affordable housing and community development, prioritizing opportunities in the Highway 62 corridor.

Timing: Ongoing

Responsible Agency: Community Development Department

Funding Source: CDBG, other grants

Program H3-4 Continue to coordinate with the San Bernardino County Housing Authority to ensure that Section 8 housing assistance, an important resource for lower income households, is provided in Yucca Valley. Work with the San Bernardino County Housing Authority to actively emphasize and promote acceptance of vouchers to property owners high-resource neighborhoods, concentrating efforts to the area delineated by Highway 62 to Kickapoo Trail, Navajo Trail to Acoma Trail, San Andreas Road to Sage Avenue, Onaga Trail to Balsa Avenue, Arcadia Trail to Avalon Avenue, and Highway 62 to the town boundaries. Continue to maintain information about this program on the Town website and at Town Hall. Develop an educational program for homeowners and property owners to increase awareness of Section 8 housing assistance that includes proactive measures to engage the public, such as a booth at citywide public events,

holding an educational program for property owners in partnership with the San Bernardino Housing Authority on an annual basis, and identifying community-based partners, such as local realtor groups and/or property owners with tenants supported by Section 8 housing assistance currently, to promote Section 8 housing assistance to homeowners and property owners.

Timing: Ongoing and annually as part of the HCD Annual Report preparation process

Responsible Agency: Community Development Department

Funding Source: General Fund

Quantified Objective: 16 lower income households access rental opportunities with Section 8 housing assistance, including 8 households in areas designated as high resource south of Highway 62

Program H3-5 Continue to distribute San Bernardino County lower and moderate income rental housing, homebuyer assistance program information, and materials for developers that detail the programs available to lower and moderate income households and developers at Town Hall and on the Town's website. In addition, meet with developers annually to promote these options for affordable housing development.

Timing: Ongoing; meet annually with developers.

Responsible Agency: Community Development Department

Funding Source: General Fund

Program H3-6 Establish a written policy or procedure and other guidance as appropriate to specify the SB 35 (2017) streamlining approval process and standards for eligible projects, as set forth under Government Code Section 65913.4.

Timing: Complete in 2022.



Responsible Agency: Community Development Department

Funding Source: General Fund

Program H3-7 Ensure that the needs of extremely low-income households, including homeless youth, are specifically considered in local housing programs.

The Town allows single-room occupancy units, which are suitable for extremely low-income households, with a conditional use permit in four other districts: C-G, C-MU, C-N, and I.

The Town, as feasible, will continue to apply for and use available housing resources, including project-based rental subsidies such as local housing choice vouchers, federal housing assistance payment vouchers, and state Mental Health Services Act vouchers, as well as other resources such as CDBG and HOME funds for the provision of housing for extremely low-income households.

The Town will coordinate with affordable and special needs housing providers to track the number of extremely low-income units produced and preserved to maintain the affordability of existing housing affordable to extremely low-income households.

Timing: Meet with special needs providers annually and ongoing.

Responsible Agency: Community Development Department

Funding Source: General Fund; regional, state, and federal housing grants; loans; and other funding programs

Quantified Objective: Assist in obtaining funds and supporting services for extremely low-income households, including the homeless; 5 extremely low-income households access stable housing during the planning period, with 2 of these units in areas of concentrated poverty to reduce displacement risk and at least 1 unit in a high opportunity area to facilitate mobility.

# 3.4 Housing Conservation and Preservation

Market factors can encourage the conversion of affordable housing projects to market rate. The Town has administrative resources to encourage affordable housing project owners to extend covenants, preventing the affordable units from converting to market rate. In an administrative capacity, the Town also has the ability to oversee mobile home park conversions to ensure that mobile home closures and conversions do not displace residents.

#### **GOAL H4**

Ensured longevity and quality of the affordable housing stock.

#### **Policies**

Policy H4-1 Support the maintenance of the town's deedrestricted affordable housing stock and relatively affordable development types such as mobile homes.

Policy H4-2 Monitor and protect the town's deed-restricted affordable housing stock.

#### **Programs**

Program H4-1 The Town will monitor the list of all dwellings in the town that are subsidized by government funding or low-income housing developed through local regulations or incentives. The list will include, at least, the number of units, the type of government program, and the date on which the units are at risk to convert to market rate. The Town did not identify any units at risk of converting to market rate within 10 years of the beginning of the sixth-round Housing Element planning period. The town has 165 subsidized units, and the Town will work to reduce the potential conversion of any units to market rate through the following actions:

 Monitor the status of affordable projects, rental projects, and mobile homes in Yucca Valley. Should the property owners indicate the desire to convert properties, consider providing technical and financial assistance,



An aging single-family detached home.



- when possible, to ensure long-term affordability.
- If conversion of units is likely, work with local service providers to subsidize the at-risk units in a way that mirrors the HUD Housing Choice Voucher (Section 8) program. Funding sources may include State or local sources.
- Pursuant to State law (Government Code Sections 65853.10, 65863.11, and 65863.13), owners of deed-restricted affordable projects are required to provide notice of restrictions that are expiring to all prospective tenants, existing tenants, and the Town at 3 years, 12 months, and 6 months before the scheduled expiration of rental restrictions. In addition, the Town or owner will provide notice to HUD, HCD, the San Bernardino County Housing Authority, and the local legal aid organization. Owners shall also refer tenants of at-risk units to educational resources regarding:
  - Tenant rights
  - Conversion procedures
  - Information regarding Section 8 rent subsidies
  - Any other affordable housing opportunities in the town

In addition, notice shall be required prior to conversion of any units to market rate for any additional deed-restricted lower-income units that were constructed with the aid of government funding, that were required by inclusionary zoning requirements, that were part of a project granted a density bonus, or that were part of a project that received other incentives.

If a development is offered for sale, HCD must certify persons or entities that are eligible to purchase the development and to receive notice of the pending sale. Placement on the eligibility list will be based on experience with affordable housing.

When necessary, the Town shall continue to work property owners of deed-restricted affordable units who need to sell within 45 years of initial sale. When the seller is unable to sell to an eligible buyer within a specified time period, equity-sharing provisions are established (pursuant to the affordable housing agreement for the property), whereby the difference between the affordable and market values is paid to the Town to eliminate any incentive to sell the converted unit at market rate. Funds generated would be used to develop additional affordable housing in the town. The Town shall continue tracking all residential projects that include affordable housing to ensure that affordability is maintained for at least 45 years for owner-occupied units and 55 years for rental units, and that any sale or change of ownership of these affordable units prior to satisfying the 45or 55-year restriction shall be "rolled over" for another 45 or 55 years to protect "at-risk" units.

Timing: Ongoing communication with owners, service providers, and eligible potential purchasers; work with owners of deed-restricted units on an ongoing basis—particularly at the time of change of ownership. Track through the Annual Report to HCD.

Responsible Agency: Community Development Department, Housing Authority

Funding Sources: CalHFA Help Program; Multifamily Housing Program; HOME, CalHFA (preservation acquisition financing); mortgage insurance for purchase/refinance (HUD)

Quantified Objective: Assist, as needed, in the preservation of 165 subsidized units

Program H4-2 Continue to regulate the conversion of mobile home parks to permanent housing by ordinance to ensure that an appropriate relocation plan for park residents is developed and implemented.

Timing: Ongoing



Responsible Agency: Community Development

Department

Funding Source: General Fund

### 3.5 Fair Housing

Federal and State fair housing laws require all local governments to affirmatively promote fair housing opportunities. Fair housing means equal opportunities without discrimination in the selling or renting of housing on the basis of race, religion, gender, marital status, ancestry, national origin, color, or disability status. Many landlords may not be aware of these laws, making fair housing referral services an important resource for both landlords and tenants. Another way to make housing more equitable is to make reasonable modifications when necessary so that disabled persons can access and enjoy a dwelling.

In 2018, AB 686 amended California Government Code Sections 8899.50, 65008, and 65583, creating new requirements for housing elements due to be revised on or after January 21, 2021. As stated in HCD's 2021 Affirmatively Furthering Fair Housing Guidance Memo, "These requirements include an assessment of fair housing practices, an analysis of the relationship between available sites and areas of high or low resources, and concrete actions in the form of programs to affirmatively further fair housing. The purpose of this assessment and analysis is to replace segregated living patterns with truly integrated and balanced living patterns and to transform racially and ethnically concentrated areas of poverty (R/ECAP) into areas of opportunity."



An apartment complex in town.

#### **GOAL H5**

**Policies** 

Equa	housing	opportunities	for all Yucca	Valle	y residents.
------	---------	---------------	---------------	-------	--------------

Policy H5-1	Enforce discrimina	fair tion.	housing	laws	prohibiting
Policy H5-2			nd regional ng services	_	zations that a Valley.
Policy H5-3					environment for disabled

#### **Programs**

Continue to enforce the Fair Housing Act, Program H5-1 including referring local fair housing complaints to the Inland Fair Housing Mediation Board, which provides landlord and tenant conflict resolution and other fair housing services. Continue to distribute fair housing information from the San Bernardino Housing Authority, Inland Fair Housing Mediation Board, San Bernardino County Community Housing Resource Board, or other appropriate agencies, at Town Hall, other public facilities, religious institutions, and on the Town's website.

Timing: Ongoing

Responsible Agency: Community Development

Department

Funding Source: General Fund

Program H5-2 Amend the reasonable accommodation procedure findings in Section 9.74 of the Development Code to address constraints and conflicts with State law. in particular related to the "potential impact on surrounding uses" approval finding.

Timing: Complete in 2022.

Responsible Agency: Community Development Department

Funding Source: General Fund

Program H5-3 In an effort to comply with AB 686, the Town will develop a plan to Affirmatively Further Fair Housing (AFFH). The AFFH Plan shall take actions to address significant disparities in housing needs and in access to opportunity for all persons regardless of race, color, religion, national origin, familial status, disability, gender, gender identity, gender expression, sexual orientation, marital status, ancestry, veteran or military status, source of income, and genetic information, as protected categories by the California Fair Employment and Housing Act (Part 2.8 [commencing with Section 12900] of Division 3 of Title 2), Section 65008, and



any other State and federal fair housing and planning law.

Specific actions to foster an inclusive community include:

- Implement Programs H1-3, H1-8, H2-1, H2-2, H3-1, H3-2, H3-3, H3-4, H3-5, H3-6, and H3-7 to affirmatively further fair housing by facilitating the development of a variety of affordable housing types, addressing housing needs for extremely low income households, households at-risk for displacement, persons with disabilities, and female-headed households.
- Within two years of Housing Element adoption, develop a targeted program to connect lower-income residents with affordable homeownership and rental opportunities within the town, particularly in high resource areas. Increase the number of qualifying households that can access homeownership opportunities utilizing the San Bernardino County homebuver assistance program by 5 households and the number of qualifying households that can access rental opportunities by 15 households.
- To encourage community conservation, the Town will recruit residents from low resource neighborhoods in central Yucca Valley (delineated to the south by Highway 62, the east by Highway 247 and north and west by Sunnyslope Drive to Shawnee Trail, Sunland Drive to Camino del Cielo Trail, Covote Trail to Camino del Cielo Trail, Benecia Trail to Fairway Drive, and Pinon Drive to Rockaway Avenue) and northwest Yucca Valley (delineated by Highway 62 to the north and west of Highway 247) to serve on boards, committees, task forces and other local government decision-making bodies during the Town's next local election cycle. To further encourage community participation in community meetings and Town Council hearings, the Town will issue a survey to assess what barriers exist to attending

meetings (e.g., language barriers, meeting times, in-person versus virtual, etc.). This survey will be issued within two years of housing element adoption and made available for at least 30 days. Appoint at least 3 residents from low resource neighborhoods to local boards, committees, task forces, and/or government decision making bodies.

- Meet with school districts within one year of Housing Element adoption to determine what, if any, outside factors impede student performance that can be alleviated, such as stable housing opportunities, childcare opportunities for working parents, and more. If a need for such a program or specific issues are identified, the Town will pursue solutions, which may include:
  - Reviewing the Development Code to ensure childcare facilities are permitted in close proximity to schools and employment centers;
  - Meeting with developers to identify sites suitable for housing affordable on a teacher salary;
  - Facilitating coordination between school districts and transit agencies to increase the availability of bussing and transportation, as needed, for students to/from school, childcare, or athletic events.
- Post Housing and Urban Development (HUD)
   Office of Fair Housing and Equal Opportunity bulletins and other fair housing materials and posters twice per year in a variety of locations throughout the community, such as the Town Hall, library, post office, and Chamber of Commerce, and post on the Town's website.
- Provide fair housing materials to all appropriate organizations and agencies working to provide low-income housing in the community.



- Annually provide materials to property managers on the benefits of subsidized housing units. Develop an educational program for homeowners and property owners to increase awareness of subsidized housing units in tandem with Program H3-4. The educational program shall include proactive measures to engage the public, such as a booth at citywide public events, holding an educational program for property owners in partnership with the San Bernardino Housing Authority on an annual basis, and identifying community-based partners, such as local realtor groups and/or property owners with tenants supported by subsidized housing assistance currently, to promote subsidized housing assistance to homeowners and property owners. Through these efforts, assist 16 lower income households access rental opportunities with subsidized housing assistance, including 8 households in areas designated as high resource south of Highway 62.
- Within six months of Housing Element adoption, provide information on the Town's website about affordable homeownership and rental options in the town and update as new opportunities become available. Work with San Bernardino County to establish a training on available resources for Town residents on at least an annual basis. Utilize community-based partners, such as faithbased leaders, to encourage attendance at program trainings. Increase the number of qualifying households that can access homeownership opportunities utilizing the Bernardino County homebuyer assistance program by 5 households and the number of qualifying households that can access rental opportunities by 15 households.
- Within one year of adoption, meet with Morongo Basin Transit Authority and Omnitrans to identify unmet transit demand, particularly determining if Yucca Valley residents would benefit from frequent, direct

access to San Bernardino Valley. Continue to meet with the Morongo Basin Transit Authority and Omnitrans on an annual basis.

- Within one year of adoption, partner with San Bernardino County to promote CalWorks program to provide assistance for eligible low income families with children to meet basic needs and enter or re-enter the workforce. The Town will increase the effectiveness of these programs for lower income residents and special needs groups, particularly in low resource areas, which may include:
  - Reviewing the Development Code to alleviate constraints on small business establishment so interested residents located in rural areas are able to secure home occupation permits;
  - Engage the County to establish opportunities to provide at least annual events where Town and County staff go to communities (such as the neighborhoods in low resource areas along Highway 62 and in northern Yucca Valley) to connect residents with resources and training.
- Within six months of adoption, create a monitoring program to assess the impacts of the growth of short-term rentals on longterm housing options.

Timing: Milestones specified in program above and ongoing

Responsible Agency: Community Development Department

Funding Source: General Fund; CDBG; HOME (administrative funds related to Yucca Valley)

Quantified Objectives: Identified with the specific activities.



Program H5-4 Update the definition of "family" to be compliant with State law.

Timing: Complete in 2022.

Responsible Agency: Community Development Department

Funding Source: General

### 3.6 Meeting the RHNA

The Town of Yucca Valley was allocated a RHNA of 750 housing units divided by income category for the 2021–2029 planning period. The Town is responsible for identifying vacant lands with residential development potential. Higher density housing is typically more affordable to lower and moderate income households, so the Housing Element Land Inventory includes developable vacant sites at a variety of densities. The Town's strategy to address the RHNA is detailed in the policies and programs under Goals H1 and H3.

A variety of land resources will have the potential to comprehensively accommodate the RHNA and help meet the Town's other housing goals. The Town has taken several steps to identify land resources that will exceed the housing development potential assigned in the RHNA. Providing a surplus of sites is important so the Town will not have to amend the land inventory should a large site be rezoned to a nonresidential use during the eight-year planning period.

Vacant land is the Town's critical resource for accommodating the RHNA. Vacant land at a variety of densities facilitates housing development that can meet different affordability targets. As in the previous Housing Element cycle, the C-MU zone provides enough higher density development potential to exceed the lower income RHNA. Several parcels in the R-M-10 zone can accommodate housing to exceed the moderate income RHNA. The town also has an adequate supply of vacant low density sites to exceed the above moderate income need for single-family detached housing. A thorough description of the Land Inventory, including a parcel-by-parcel development potential analysis and maps, is provided in the Housing Technical Report (Appendix A).

Table H-1 provides a summary of the development potential of vacant sites that are readily available for development within the 2021–2029 planning period.

Table H-1 Summary of Land Resources, 2021–2029

Zoning	Acres	Maximum Density	Lower Income Units	Moderate Income Units	Above Moderate Income Units	Total Units
R-L-1	84.7	1	-	-	74	74
R-L-2.5	0.9	2.5	-	-	2	2
R-M-8	9.9	8	-	-	68	68
R-S-2	8.0	2	-	-	14	14
R-S-5	19.0	5	-	-	80	80
R-S-5- Senior	49.8	5	-	-	200	200
R-M-10	21.4	10	-	216	-	216
C-MU	30.5	40	326	111	-	437
OTCR	0.6	24	-	11	-	11
OTIC	0.9	30	9	-	-	9
OTMU	0.8	40	21	5	-	26
Total	N/A	N/A	356	343	438	1,137
RHNA	N/A	N/A	272	145	333	750
Surplus Capacity	N/A	N/A	84	198	105	387

Source: PlaceWorks, 2021.

#### **Quantified Objectives** 3.7

The goals and policies of the Housing Element are implemented through a variety of programs designed to encourage the maintenance, improvement, development, and conservation of housing and neighborhoods in the community. The Town will also seek to achieve the quantified objectives for major housing activities shown in Table H-2. The quantified objectives for new housing construction correspond to the Town's RHNA. The quantified objectives for rehabilitation are based on Program H2-7 and the Town's estimate of current rehabilitation need. The quantified objectives for preservation are based on the number of assisted lower income units in the town.



Table H-2 Quantified Objectives by Income Category, 2021–2029

Activity	Extremely Low	Very Low	Low	Moderate	Above Moderate	Total
Construction	77	78	117	145	333	750
Rehabilitation	0	0	1	2	0	3
Preservation	55	55	55	0	0	165

Source: Town of Yucca Valley, 2021.

Housing Technical Report

This page intentionally left blank.

# **TABLE OF CONTENTS**

In	troduction	
1.1	State Requirements	
1.2	Public Outreach	
Н	ousing Needs	11
2.1	Demographic Information	
2.2	Economic Characteristics	14
2.3	Housing Characteristics	23
2.4	Special Needs	32
2.5	Housing at Risk of Conversion	4
2.6	Assessment of Fair Housing	46
C	onstraints and Resources	113
3.1	Nongovernmental Constraints	113
3.2	Governmental Constraints	119
La	and Inventory	159
4.1	Vacant Land	
Pı	revious Housing Element Progress	171
	1.1 1.2 H 2.1 2.2 2.3 2.4 2.5 2.6 C 3.1 3.2 Late 4.1	Housing Needs  2.1 Demographic Information  2.2 Economic Characteristics  2.3 Housing Characteristics  2.4 Special Needs  2.5 Housing at Risk of Conversion  2.6 Assessment of Fair Housing  Constraints and Resources  3.1 Nongovernmental Constraints  3.2 Governmental Constraints  Land Inventory  4.1 Vacant Land

**Attachment: Sites Inventory** 



<b>TABLES</b>		
Table HTR-1	Regional Population Trends	12
Table HTR-2	Age Distribution of Yucca Valley 2018	12
Table HTR-3	Racial and Ethnic Characteristics 2018 in Yucca	
	Valley	13
Table HTR-4	Population Projections	14
Table HTR-5	Nonmilitary Employment by Industry 2018 in Yuc Valley	
Table HTR-6	Employment Projections	16
Table HTR-7	Major Employers in San Bernardino County	17
Table HTR-8	Worker Wage Earning in Riverside-San Bernardir	10-
	Ontario Metropolitan Statistical Area	19
Table HTR-9	Worker Commuting Patterns in Yucca Valley	21
Table HTR-10	San Bernardino County Area Median Income	22
Table HTR-11	Income Distribution by Household 2018 in Yucca	
T-I-I- LITD 12	Valley	
Table HTR-12	Housing by Units 2019	
Table HTR-13	Housing Unit Growth Projections	
Table HTR-14	Age of Housing Stock in Yucca Valley 2018	
Table HTR-15	Housing Problems for All Households	
Table HTR-16	Household by Tenure	
Table HTR-17	Vacancy Rates	
Table HTR-18	Overcrowded Housing Units 2018	
Table HTR-19	Affordability Analysis, 2021	
Table HTR-20	Median Sales Price	
Table HTR-21	Average Rental Rates in Yucca Valley	
Table HTR-22	Senior Households in Yucca Valley in 2018	
Table HTR-23	Senior Households by Income Group	
Table HTR-24	Disability by Employment Status	
Table HTR-25	Person with Disabilities by Disability Type 2018 in Yucca Valley	
Table HTR-26	Developmentally Disabled Residents by Residence	
Table TTTK-20	Type 2019	
Table HTR-27	Female-Headed Households 2018 in Yucca Valle	y38
Table HTR-28	Household Size by Tenure	39
Table HTR-29	Homeless Population in Yucca Valley	41
Table HTR-30	Assisted Units in Yucca Valley	45
Table HTR-31	Factors That Contribute to Fair Housing Issues	108
Table HTR-32	General Plan Land Use Categories Permitting	
	Residential Uses	
Table HTR-33	Residential Uses Permitted by Zone	
Table HTR-34	Existing Development Standards	125
Table HTR-35	Specific Plan Land Use Categories Permitting	127
	Unced antial Lice	1 ) 7

Table HTR-36	Old Town Specific Plan Standards	127
Table HTR-37	Application Deposits	156
Table HTR-38	Residential Development Fees	157
Table HTR-39	Proportion of Ratio of Planning Fees to Estimated	k
	Total in Overall Development Cost for a Typical	
	Residential Development	
Table HTR-40	Regional Housing Needs Assessment	159
Table HTR-41	Land Inventory Development Potential	
- I I I I I I I I I I I I I I I I I I I	Summary	
Table HTR-42	2014–2021 Housing Element Progress	1/3
FICURES		
FIGURES Figure HTR-1	HCD/TCAC Map 2021	51
Figure HTR-2	HCD/TCAC Map 2020	
Figure HTR-3	Diversity Index 2010	
Figure HTR-4	Diversity Index 2018	
Figure HTR-5	Median Income	
Figure HTR-6	Female-Headed Households 2019	
Figure HTR-7		
9	Population with a Disability 2014	
Figure HTR-8	Population with a Disability 2019	
_	Job Proximity Index 2017	
•	Renter Overpayment 2014	
•	Renter Overpayment 2019	
•	Vacant Land Inventory, Town Scale	167
Figure HTR-14	Vacant Land Inventory, West Side Inventory Scale	160
Eiguro UTD 1E		
_	Vacant Land Inventory, Central Inventory Scale `Vacant Land Inventory, East Side Inventory Scale`	
rigure mrk-16	vacant Land Inventory, East Side Inventory Scale	170
CHARTS		
	nits and Site Acreage by 2021 TCAC/HCD	
	Opportunity Map Category	.83
	nits and Site Acreage by Median Income	
Chart HTR-3 Pe	ercent Racial/Ethnic Population, Unit Count, and S	ite
	Acreage by 2021 TCAC/HCD Opportunity Map	
	Category	.87
Chart HTR-4 U	nit Count and Site Acreage by Percent Female	
	Headed Households	.90
Chart HTR-5 U	nit Count and Site Acreage by Population with	
	Disability	
	nit Count and Site Acreage by Job Proximity	.97
Chart HTR-7 U	nit Count and Site Acreage by Renter	
	Overpayment	102



This page intentionally left blank.

## 1 INTRODUCTION

The State of California recognizes that an adequate supply of affordable housing for all income levels is a fundamental need for all communities. To achieve that goal, it is critical that local governments share in the responsibility of implementing solutions to address local and regional housing needs. To that end, California local governments are required to prepare a housing element (or housing chapter of the General Plan) with a coordinated and comprehensive strategy that specifies how the community will plan for its housing needs and promote the production of safe, decent, and affordable housing, a priority of both state and local governments.

The detailed statutory requirements for preparing a housing element are codified in the California Government Code (Sections 65580–65589). As stated therein, the housing element must contain an identification and analysis of its existing and projected housing needs; an analysis of the various governmental and nongovernmental constraints to meeting that need; and a series of goals, policies, and scheduled programs to further the development, improvement, and preservation of housing.

The housing element is an eight-year plan for the 2021–2029 period. This differs from other general plan elements, which have a longer time horizon and/or fewer review requirements by State agencies. During the general plan time horizon, the housing element will need to be updated multiple times. The housing element serves as an integral part of the general plan but is updated more frequently to ensure its relevancy, accuracy, and compliance with State law. The housing element contains the Town's plan to address identified housing needs through housing goals, policies, and programs.

The Yucca Valley Housing Element is supported by the Housing Technical Report—a reference document that contains a description of the town's housing needs, potential constraints to development, and existing vacant land resources to meet local needs. The Technical Report is organized into five sections:

- Introduction. The statutory authority and requirements for the Housing Element and an overview of the public outreach process.
- Housing Needs. Assessment of demographic, housing, economic, and special needs characteristics in the Town of Yucca Valley.



- Housing Constraints and Resources. Evaluation of existing governmental, market, and environmental constraints and resources that pertain to the development, preservation, and conservation of housing in Yucca Valley.
- Land Inventory. Analysis of vacant sites that are available to be developed for residential use during the 2021–2029 planning period.
- Previous Housing Element Progress. Summary of progress toward implementing the goals, policies, and programs in the 2014–2021 Housing Element.

### 1.1 State Requirements

The California Legislature has identified the attainment of a decent home and suitable living environment for every resident as a major housing goal. Recognizing the important role of local planning programs in pursuing this goal, the legislature has mandated that all cities and counties prepare housing elements as part of their comprehensive general plans. Section 65302(c) of the Government Code sets forth the specific components to be contained in a community's housing element.

State law establishes a schedule for updates to housing elements to reflect a community's changing housing needs. A critical measure of compliance with State housing element law is the ability of a jurisdiction to accommodate its share of the regional housing construction need. The Town of Yucca Valley is part of the six-county Southern California Association of Governments, which adopted a Regional Housing Needs Plan on March 4, 2021. This plan covers the period from October 2021 through October 2029.

### 1.2 General Plan Consistency

State law requires the Housing Element to contain a statement of "the means by which consistency will be achieved with other General Plan elements and community goals" (GC § 65583[c][6][B]). There are two aspects of this analysis: 1) an identification of other General Plan goals, policies, and programs that could affect implementation of the Housing Element or that could be affected by the implementation of the Housing Element, and 2) an identification of actions to ensure consistency between the Housing Element and affected parts of other General Plan elements.

The Town is concurrently updating the Safety Element of the General Plan, and it will be consistent with the Housing Element Update. The Town is not required under State law to complete a stand alone Environmental Justice Element. This Housing Element Update is consistent with the adopted 2035 General Plan. If amendments are needed, the Housing Element will be amended to be consistent with the existing elements. In the future the Town will continue to ensure that the Housing Element's goals and policies are consistent with—and supported by—goals and policies in the other elements, amending the Housing Elements or other elements as necessary to maintain consistency.

### 1.3 Public Outreach

California law requires that local governments include public participation as part of the housing element. Specifically, Government Code Section 65583(c)(7) states "that the local government shall make a diligent effort to achieve public participation of all economic segments of the community in the development of the housing element, and the program shall describe this effort."

The following section describes the Town's efforts to engage all segments of the community during the preparation of the updated Housing Element, including the individuals, organizations, and agencies with which the Town consulted; the methods of community outreach; and a summary of comments received and how these comments have been addressed. All segments of the community were encouraged by the Town to participate in the preparation of the Housing Element through a combination of an email blast (sent in the May 14th Issue of the Community Update to 4,756 recipients), general public notices published in local newspapers, or posted to the Spotlight section on the Town's website, and direct contacts by email with organizations serving low-income and special needs groups. The Town invited representatives of these groups to attend the public workshop on the Housing Element.

#### Consultations

In April through July 2021, five consultations were conducted with stakeholders to offer opportunities for each of them to provide one-on-one input. Representatives from the following stakeholders were interviewed:

- Desert Arc on April 30, 2021
- East Valley Steering Committee on May 6, 2021



- Morongo Basin Unity Home on April 29, 2021
- Housing Authority of the County of San Bernardino on July 20, 2021
- Inland Fair Housing and Mediation Board on July 23, 2021

In each of the consultations, the stakeholders were asked some or all of the following questions, depending on the type of organization interviewed:

- What services do you currently provide?
- What are your organization's funding sources (federal funds, EDHSA funds, grants from foundations, donations, etc.)?
- What are the 3 top opportunities you see for the future of housing in this jurisdiction? What are your 3 top concerns for the future of housing in this jurisdiction?
- What types of housing types do your clients prefer? Is there
  adequate rental housing in the community? Are there
  opportunities for home ownership? Are there accessible
  rental units for seniors and persons with disabilities?
- What are the biggest barriers to finding affordable, decent housing? What are the unmet housing needs in this jurisdiction?
- How would you characterize the physical condition of housing in this jurisdiction? What opportunities do you see to improve housing in the future?
- How many homeless individuals are in the jurisdiction? Is the Point-In-Time count accurate?
- What factors limit or deny civil rights, fair housing choice, or equitable access to opportunity? What actions can be taken to transform racially and ethnically concentrated areas of poverty into areas of opportunity (without displacement)? What actions can be taken to make living patterns more integrated and balanced?
- How has COVID affected the housing situation?

Through these interviews, the stakeholders expressed concerns over current challenges and barriers to housing in the town. These included lack of affordable housing and heightened displacement risk for lower-income households and fixed-income households (including seniors) as housing costs rise with increased tourism. In addition, stakeholders noted that there is a lack of rental properties, and existing rentals often do not accept Section 8 Housing Choice Vouchers, are old or in disrepair, and are inaccessible by public transit.

With regard to fair housing choice and equitable access to opportunity, the Inland Fair Housing and Mediation Board (IFHMB) identified that the lack of affordable housing in the largest unmet housing need, including affordable housing appropriate for persons with disabilities. Available affordable housing is often older and in need of rehabilitation and requesting rehabilitation can result in fair housing complaints. IFHMB additionally reported that the limited access to public transportation in Yucca Valley deprives residents access to resources. In particular, Yucca Valley residents have limited access to fair housing education, legal services, and fair housing service providers.

However, the stakeholders also identified several opportunities to address these concerns moving forward. The stakeholders discussed potential partnerships between the Town and affordable housing developers, opportunities for shared housing, and a refurbished mobile home park for lower-income households. In light of the COVID-19 pandemic, stakeholders identified an increased risk of evictions, despite the eviction moratorium, due to the trend of increasing home sales in the area.

### Workshop

A virtual public workshop was held on May 25, 2021, at 6 p.m. on Zoom, an online video/audio conference platform, due to COVID-19 pandemic health concerns. In addition, some community members attended the meeting in person at the Yucca Valley Community Center. English and Spanish versions of the workshop flyer and presentation were published on the Town website and made available for pick up at various locations throughout the town. Spanish translation was also available at the workshop. No attendees utilized the translation services at the workshop The meeting was hosted jointly with a Town Planning Commission meeting to bolster attendance. Five planning commissioners and over nineteen community members joined, including a representative from the Morongo Basin Aligning Resources



Challenging Homelessness (ARCH). The Town presented information on the following topics:

- Housing Element Requirements and the Importance of Compliance
- New Legislation
- Regional Housing Needs Allocation (RHNA)
- Schedule
- Question and Answer

Four meeting attendees and all five planning commissioners commented or asked questions. Input received at the meeting was generally focused on making housing affordable and preserving existing open space by focusing on infill development of denser, multifamily housing. The public and planning commissioners were also interested in seeking balance between Airbnb's impact on housing for local residents with the economic revenue brought in by the associated tourism. Other comments cited the need to keep regulatory costs low to encourage housing development, acknowledged that Yucca Valley's median income is lower than the countywide median income, and asked the Town to consider the needs of the homeless population. Mobile home parks and tiny homes were both referenced as potential solutions to homelessness in Yucca Valley. Questions at the meeting included:

- Are newly constructed single-family units considered above moderate income units unless otherwise specified?
- Are there specific grants that the Town can use to help developers construct affordable housing units?
- Are short-term vacation rentals evaluated as a potential barrier to housing as part of the Housing Element Update?

### Hearings

On Tuesday, August 10, 2021, the Town held a virtual public meeting at its regularly-scheduled joint Planning Commission and Town Council Hearing. Approximately 14 community members attended the meeting virtually, and 20 people attended in person. The Planning Commission and Town Council discussed the General Plan Draft Housing, Safety, and Open Space & Conservation Elements. They had questions about limiting development in the Very High Fire Hazard Severity Zone, the age of the housing stock, the barriers to housing development in Yucca Valley, the implications of

supportive housing ministerial review, the implementation timeline for Program H1-1, accessory dwelling units (ADUs) in relation to the RHNA, and funding available to support affordable housing development. Public commenters asked the following questions and comments:

- If the RHNA was 930 units in the previous Housing Element, and only one-sixth of those units were actually developed during that planning period, does that indicate that onesixth of the 750 units allocated to the Town for this planning period will be developed? Were all of the vacant sites in the previous Housing Element's site inventory included in the updated site inventory?
- Do any of the identified sites qualify as Surplus Land under AB-1486 Surplus Land Act of 2020?
- What process will the Town be using to make identified land available to qualified affordable housing developers, and is there a timeline?
- Town of Yucca Valley should continue to preserve, protect and save the Joshua Trees when building new homes. Please include public opinions about the future acquisition of land for these projects.
- The rising cost of housing, caused by short-term vacation rentals, indicates that we need affordable housing for people who have a low income and to address our homeless population.

The Planning Commission and Town Council then provided direction to staff to submit the draft to HCD.

On February 22, 2022, the Town presented the adoption draft of the Housing Element to the Planning Commission. The Town highlighted the changes to the Housing Element since the Planning Commission had seen the draft in Summer 2021. The Planning Commission had questions about how the Town treats Joshua Trees on parcels in the Land Inventory. Commissioners were supportive of the changes to residential uses in commercial zones, as updated in the Housing Element. The Planning Commission reviewed the element and recommended it for approval by the Town Council.

On April 5, 2022, the Town brought the adoption draft of the Housing Element to the Town Council. The Town Council asked how the Town can encourage multi-family developments in Yucca Valley in the future, which Town staff clarified are addressed in programs



in the Housing Element. Councilmembers also asked about the environmental protections for Joshua Trees and if there are other communities in California providing attractive, deed-restricted housing for seniors. One councilmember was supportive of Program H3-4, which educates property owners to increase awareness of Section 8 housing assistance. The Town Council adopted the Housing Element unanimously per Resolution 22-15.

### Response to Input Received

The Town received four comment letters on the public draft Housing Element from members of the community. They requested that the Housing Element Update address constraints to housing development imposed by short-term vacation rentals, the development standard constraints on single-family residential development, the lack of available rental housing, and supportive services for persons experiencing homelessness. The draft Housing Element was reviewed before the revised draft was submitted to HCD for review to confirm that the policies and programs address the commenters' concerns.

The Town received three comment letters on the version of the Housing Element submitted to HCD for review. The specific comments and Town's response are listed below:

- One commenter requested that the Town remove unnecessary building regulations. The Town regulates buildings with the 2019 California Building Code with amendments necessary to accommodate local climactic, geological, and topographic conditions. The California Building Code is enforced by the California Department of General Services and this is consistent with building regulations in other jurisdictions.
- Two comments indicated that the Town reverse the zoning on single-family residential lots and industrial use lots that were rezoned from multi-family residential uses in the 2014 General Plan Update. In 2014, the Town designated some areas for single-family zoning in order to preserve hillside views and natural habitat based on feedback from community.
- One comment asked that the Town rezone commercial properties to be mixed use. The Town underwent a major rezoning of sites in 2014 with the General Plan Update, which was informed by significant public outreach, to zone adequate sites to allow both commercial and residential

uses on the same site. In addition, the Town promotes concentration of higher-density residential uses in zones that also allow commercial uses as part of Program H2-1.

- A comment recommended that the Town increase the Community Development Department staff to increase the approval of new development projects. The Town operates with limited resources and does not have sufficient budget to hire additional staff at this time.
- One commenter asked that the Town educate the community about the accessory dwelling unit (ADU) approval process. Program H1-3 enacts the Town to promote the opportunity to develop ADUs through actions such as updating the Town Code and educating the public.
- A comment asked that the Town provide more affordable housing, including rentals, in the community. Programs H3-1 through H3-7 in this Housing Element support affordable housing opportunities, including creation of affordable rental housing, in Yucca Valley.
- One commenter requested that the Town remove requirements for a geologic survey on land within the earthquake fault zone to reduce the cost of development. The Town requires this survey to ensure that new development is safe, and this requirement should not be removed.

### Circulation of the Housing Element

The public draft Housing Element was made available on the Town website on July 23, 2021. The Town notified stakeholders of its availability including the Hi-Desert Water District and all organizations contacted for consultations during the Housing Element update.



This page intentionally left blank.

#### 2 **HOUSING NEEDS**

#### **Demographic Information** 2.1

This section of the Housing Element provides the demographic basis for the analysis that follows. The information provided below is primarily based on data workbook prepared by the Southern California Association of Governments (SCAG), which relies on data reported by American Community Survey (ACS), California Department of Finance (DOF), California Economic Development Department, U.S. Department of Housing and Urban Development (HUD) Comprehensive Housing Affordability Strategy (CHAS), and the Department of Agriculture Agricultural Census. Where more current information is available, it has been provided. Please note that numbers for the same type of data (e.g., households) may not exactly match in different tables and sections because of the different data sources and samples used.

### **Population Growth**

The town's population was 16,865 in 2000 and increased to 20,700 persons in 2010. Based on California DOF population estimates, the population of the town increased to 22,236 in 2020, an increase of 7.4 percent over 10 years and an estimated annual growth rate of 1.4 percent during those 10 years. As a point of comparison, the SCAG region grew from a population of 18,051,534 in 2010 to 19,021,787 in 2020, an increase of 5.4 percent for that 10-year period.

As shown in Table HTR-1, Yucca Valley's population growth rate (6.7 percent) exceeded the growth rate for San Bernardino County, which only saw a growth of 5.8 percent from 2010 to 2018. According to DOF's modeling, Twentynine Palms and Yucaipa had the largest growth since 2010; each had a growth rate of 7.3 percent. Conversely, Big Bear Lake grew by less than 100 residents since 2010, a growth rate of 3.2 percent. Overall, Yucca Valley and its neighboring jurisdictions experienced limited growth since 2010, similar to San Bernardino County as a whole.



Table HTR-1 **Regional Population Trends** 

Age	2010	2018	% Change
Yucca Valley	20,700	22,082	6.7%
Twentynine Palms	25,048	26,872	7.3%
Yucaipa	51,367	55,138	7.3%
Big Bear Lake	5,019	5,178	3.2%
San Bernardino County	2,035,210	2,152,845	5.8%

Source: E-5 2010 and 2018 Population and Housing Estimates for Cities, Counties, and the State, January 2011-2020, with 2010 Benchmark.

### Age Distribution

Yucca Valley's residents had a median age of 44 years in 2018. The table below illustrates the number of persons in various age ranges and the percentage of total population for each group. As shown in the table, the town's population is primarily composed of adults between 25 and 54 years (33.7 percent) and seniors aged 65 and over (33.5 percent). Senior residents have special needs when it comes to housing; often they need a low maintenance home with access to public transportation. Options for senior residents are discussed further in the Special Needs section.

Table HTR-2 Age Distribution of Yucca Valley 2018

Age	Number	% of Total Population
0–19 years	5,437	23.7%
20–24 years	708	3.1%
25–54 years	7,715	33.7%
55–64 years	1,365	6.0%
65–84 years	7,204	31.4%
85+ years	479	2.1%
Total	22,908	100.0%
Median Age	44	N/A

Source: 2014-2018 ACS Data, Table S0101.

### Race and Ethnicity

While the majority of Yucca Valley residents self-identify as white, the community is becoming more diverse. Nearly 20 percent of Yucca Valley's population identified their ethnicity as being from Hispanic origin. The greatest change in race between 2010 and 2018 was the increase of residents identifying as black, which increased from 3.2 to 4.9 percent. The following table illustrates the estimated racial and ethnic makeup of the town for 2018.

Table HTR-3 Racial and Ethnic Characteristics 2018 in Yucca Vallev

Race	Number	% of Total Population
Race		
White	17,860	82.9%
Black or African American	1,059	4.9%
Asian	252	1.2%
American Indian & Alaska Native	323	1.5%
Native Hawaiian & Other Pacific Islander	48	0.2%
Some Other Race	1,109	5.1%
Two or More Races	892	4.1%
Total*	21,543	100.0%
Ethnicity		
Hispanic Origin*	4,121	19.1%

Source: 2014-2018 ACS Data, Table DP05. \*Hispanic Origin not included in the total.

### Household Size

The town's average household size was 2.32 persons in 2010. By 2020, the Department of Finance estimates that there are on average 2.51 persons per household, expressed as the population to housing unit ratio. Household size is important because it influences the type and size of housing stock needed to meet the needs of the population.

### **Population Projections**

According to SCAG projections, Yucca Valley's population is estimated to grow to 25,800 in 2045, an increase of 20.6 percent since 2016. Table HTR-4 shows that this translates to an annual growth rate of 0.7 percent over the time period. Yucca Valley is



expected to have the slowest growth rate of other nearby jurisdictions in San Bernardino County. Yucaipa and Big Bear Lake are projected to grow by at least a third of their 2016 population, with Yucaipa expected to grow by nearly 40 percent. Twentynine Palms does not exceed the County's expected growth rate (31.5 percent) but is expected to grow by over a quarter. In 2019, the Town reported that the area experienced an unusual level of growth which has been attributed to the COVID-19 pandemic. It is unclear at this time whether the population increase will be temporary or sustained in the long term.

Table HTR-4
Population Projections

, op allaware response to				
Jurisdiction	2016	2045	Percent Change	
Yucca Valley	21,400	25,800	20.6%	
Twentynine Palms	26,500	33,300	25.6%	
Yucaipa	53,800	75,200	39.7%	
Big Bear Lake	4,900	6,600	34.7%	
San Bernardino County	2,141,000	2,815,000	31.5%	

Source: SCAG RTP/SCS, 2020, Table 14. 2016-2045.

### 2.2 Economic Characteristics

### **Employment**

In 2010, a total of 8,367 persons residing in the Town of Yucca Valley were employed. The education, social services, or health care, and retail trade industries were the two largest employment sectors in town. By 2018, the labor force had decreased to 7,910 total employed residents. Of the residents in the civilian labor force, 30 percent were employed in education, health or social services; 15 percent were employed in retail trade; and 9.2 percent were employed in arts, entertainment, and recreation, and accommodation and food services industry. Table HTR-5 provides a breakdown of nonmilitary employment by industry.

Table HTR-5 Nonmilitary Employment by Industry 2018 in Yucca Valley

Industry	Number	% of Total
Agriculture, Forestry, Fishing and Hunting, and Mining	-	0.0%
Construction	571	7.2%
Manufacturing	321	4.1%
Wholesale Trade	83	1.0%
Retail Trade	1,188	15.0%
Transportation and Warehousing, and Utilities	331	4.2%
Information	199	2.5%
Finance and Insurance, Real Estate, and Rental and Leasing	394	5.0%
Professional, Scientific, and Management, and Administrative and Waste Management Services	592	7.5%
Educational Services, and Health Care and Social Assistance	2,371	30.0%
Arts, Entertainment, and Recreation, and Accommodation and Food Services	728	9.2%
Other Services, except Public Administration	524	6.6%
Public Administration	608	7.7%
Total	7,910	100.0%

Source: ACS 2014-2018 5-year estimates using groupings of 2-digit NAICS codes.

### **Employment Projections**

Table HTR-6 shows the SCAG job forecasts for Yucca Valley in 2040 compared to the 2016 baseline total employment figures used in the SCAG Regional Transportation Plan/Sustainable Communities Strategy (RTP/SCS). From 2016 to 2040, Yucca Valley is expected to add 4,000 jobs, a 58 percent increase from 2016. Yucca Valley's employment growth rate exceeds San Bernardino County as a whole and will be similar to the growth projected for Yucaipa. Twentynine Palms has the highest growth rate; its job forecast is expected to grow by nearly 100 percent.



Table HTR-6 Employment Projections

Jurisdiction	2016	2045	Percent Change
Yucca Valley	6,900	10,900	58.0%
Twentynine Palms	4,400	8,600	95.4%
Yucaipa	10,800	17,600	63.0%
Big Bear Lake	4,700	5,800	23.4%
San Bernardino County	791,000	1,064,000	34.5%

Source: SCAG RTP/SCS, 2020, Table 14. 2016-2045.

### **Major Employers**

Table HTR-7 shows the major employers in San Bernardino County. The largest employers are the Loma Linda Health Board and Loma Linda University Health Center, both located in Loma Linda, and Ontario International Airport in Ontario, which each employ between 5,000 and 9,999 employees. None of the largest employers are in Yucca Valley.

Table HTR-7 Major Employers in San Bernardino County

Employer Name	Location	Industry	Number of Employees
Amazon Fulfillment Center	Redlands	Mail Order Fulfillment Service	1,000-4,999
Amazon Fulfillment Center	San Bernardino	Mail Order Fulfillment Service	1,000-4,999
Arrowhead Regional Medical Center	Colton	Hospitals	1,000-4,999
Bear Mountain	Big Bear Lake	Skiing Centers & Resorts	1,000-4,999
Big Bear Mountain Resorts	Big Bear Lake	Resorts	1,000-4,999
Burlington Distribution Center	San Bernardino	Distribution Services	1,000-4,999
California State University San Bernardino	San Bernardino	Schools-Universities & Colleges Academic	1,000-4,999
Community Hospital-San Bernardino	San Bernardino	Hospitals	1,000-4,999
Environmental Systems Research	Redlands	Geographics Information Systems	1,000-4,999
FedEx Ground	Bloomington	Delivery Service	1,000-4,999
Inland Empire Health Plan	Rancho Cucamonga	Health Plans	1,000-4,999
Mountain High Ski Resort	Wrightwood	Skiing Centers & Resorts	1,000-4,999
Ontario Montclair School District	Ontario	School Districts	1,000-4,999
Patton State Hospital	Patton	Hospitals	1,000-4,999
Redlands Community Hospital	Redlands	Hospitals	1,000-4,999
San Antonio Regional Hospital	Upland	Hospitals	1,000-4,999
San Bernardino County School	San Bernardino	Schools & Educational Services NEC	1,000-4,999
San Bernardino County Sheriff	San Bernardino	County Government-General Offices	1,000-4,999
St Bernardine Medical Center	San Bernardino	Hospitals	1,000-4,999
St Mary's Medical Center	Apple Valley	Hospitals	1,000-4,999
Transportation Department	San Bernardino	Government Offices-State	1,000-4,999
YRC Freight	Bloomington	Trucking-Motor Freight	1,000-4,999
Loma Linda University Medical Center	Loma Linda	Hospitals	5,000-9,1000
Ontario International Airport	Ontario	Airports	5,000-9,1000
Loma Linda University Health Board	Loma Linda	University/College Governing Body/ Regent/Trustee	5,000-9,999

Source: EDD Labor Market Information, San Bernardino County, 2021.



### **Worker Earnings**

As shown in Table HTR-8, the State Economic Development Department produces occupational employment and wage data for the Riverside-San Bernardino-Ontario Metropolitan Statistical Area, which includes Yucca Valley as part of the larger region. When comparing annual incomes to the median San Bernardino County income in 2021 for a family of four of \$75,500 (see Table HTR-10), only six of the occupational groups exhibited in Table HTR-8 offer mean annual salaries above this median income.

Of the 22 occupational groups, the highest mean annual salaries are in the management occupations and legal occupations at \$113,451 and \$109,895, respectively. The lowest mean annual salary is in the farming, fishing, and forestry occupation, which earns \$26,322 annually.

Table HTR-8 Worker Wage Earning in Riverside-San Bernardino-Ontario Metropolitan Statistical Area

Occupational Title	May 2017 Employment Estimates	Mean Hourly Wage	Mean Annual Salary
Total occupations	1,435,200	\$23.27	\$48,414
Management Occupations	60,090	\$54.54	\$113,451
Business and Financial Operations Occupations	51,410	\$32.97	\$68,575
Computer and Mathematical Occupations	14,740	\$37.86	\$78,739
Architecture and Engineering Occupations	14,510	\$40.49	\$84,203
Life, Physical, and Social Science Occupations	8,180	\$37.47	\$77,927
Community and Social Services Occupations	21,160	\$26.86	\$55,871
Legal Occupations	5,630	\$52.88	\$109,985
Education, Training, and Library Occupations	99,050	\$30.23	\$62,878
Arts, Design, Entertainment, Sports, and Media Occupations	10,910	\$24.56	\$51,088
Healthcare Practitioners and Technical Occupations	75,620	\$44.17	\$91,880
Healthcare Support Occupations	31,050	\$17.21	\$35,796
Protective Service Occupations	36,270	\$26.18	\$54,455
Food Preparation and Serving-Related Occupations	142,940	\$13.06	\$27,166
Building and Grounds Cleaning and Maintenance Occupations	44,470	\$15.41	\$32,062
Personal Care and Service Occupations	81,210	\$13.11	\$27,279
Sales and Related Occupations	150,070	\$18.59	\$38,677
Office and Administrative Support Occupations	215,150	\$18.70	\$38,886
Farming, Fishing, and Forestry Occupations	6,860	\$12.65	\$26,322
Construction and Extraction Occupations	72,400	\$26.45	\$55,015
Installation, Maintenance, and Repair Occupations	55,820	\$24.31	\$50,573
Production Occupations	81,760	\$17.72	\$36,858
Transportation and Material Moving Occupations	155,890	\$18.07	\$37,580

Source: EDD Occupational Employment (May 2017) & Wage (2018 - 1st Quarter) Data.



### **Commuting Patterns**

Commute distance is an important factor in housing need and affordability and is also an indicator of jobs/housing balance. Communities with extended commute distances (60 minutes or more) generally have a poor jobs/housing balance, while those with shorter average commutes tend to have a strong jobs/housing balance. The burden of the additional costs associated with extended commuting disproportionately affects lower-income households, who must spend a larger portion of their overall income on fuel and vehicle maintenance. This in turn affects a household's ability to find decent, affordable housing. Table HTR-9 indicates that most of Yucca Valley residents travel less than 30 minutes from home to work, and about 10 percent travel an extended amount of time (60 or more minutes). The number of employed persons in Yucca Valley (7,617) divided by the number of households (8,895) shows that while there is less than one job for each household, the ratio is close to one (0.86:1). This analysis indicates that many of the jobs are within 20 miles of the town and that there is a relatively strong jobs/housing balance, meaning that the available jobs are within relatively close distance to the employees' places of residence, and commuting does not place a large financial burden on the majority of town residents. While commuting does not pose an issue for the majority of residents, access to low wage jobs attainable for residents who did not attain college-level degrees remains an issue for much of Yucca Valley, as shown in Figure HTR-10. Overall Yucca Valley has a relatively strong jobs/housing balance; however, the available jobs are not attainable for all residents, creating areas of limited economic mobility within Yucca Valley.

Table HTR-9 Worker Commuting Patterns in Yucca Valley

Time	Number	% of Total Population
Total:	7,617	100.0%
Less than 5 minutes	425	5.6%
5 to 9 minutes	1,166	15.3%
10 to 14 minutes	1,901	25.0%
15 to 19 minutes	567	7.4%
20 to 24 minutes	574	7.5%
25 to 29 minutes	48	0.6%
30 to 34 minutes	645	8.5%
35 to 39 minutes	324	4.3%
40 to 44 minutes	361	4.7%
45 to 59 minutes	862	11.3%
60 to 89 minutes	489	6.4%
90 or more minutes	255	3.3%

Source: 2014-2018 ACS. Table B08303.

### Household Income

Household income is one of the most important factors affecting housing opportunity since it determines a household's ability to purchase or rent housing and balance housing costs with other necessities. Income levels vary considerably among households, affecting household choices regarding tenure, location, and housing type. While higher-income households have more discretionary income to spend on housing, low- and moderate-income households are limited in the range of housing that they can afford. Typically, as the income of households decreases, the incidence of cost burden/overpayment and overcrowding increases.

For the purpose of evaluating housing affordability, housing need, and eligibility for housing assistance, income levels are defined by guidelines adopted each year by the California Department of Housing and Community Development (HCD). For San Bernardino County, the area median income (AMI) for 2021 is \$77,500 according to HCD's annual Income Limits report, as shown in Table HTR-10.



Table HTR-10 San Bernardino County Area Median Income

Income	1	2	3	4	5	6
Category	Person	Person	Person	Person	Person	Person
Extremely Low Income	\$16,600	\$19,000	\$21,960	\$26,500	\$31,040	\$35,580
Very Low Income	\$27,650	\$31,600	\$35,550	\$39,500	\$42,700	\$45,850
Low Income	\$44,250	\$50,600	\$56,900	\$63,200	\$68,300	\$73,350
Median Income	\$54,250	\$62,000	\$69,750	\$77,500	\$83,700	\$89,900
Moderate Income	\$65,100	\$74,400	\$83,700	\$93,000	\$100,450	\$107,900

Source: 2021 HCD income limits.

According to the Table HTR-11, approximately two-thirds of Yucca Valley homeowners earn less than the median income for a fourperson household (\$77,500) in San Bernardino County. One-third of homeowners earn up to \$25,000 and are considered extremely low income for a four-person household. Similarly, over one-third of Yucca Valley renting households are extremely low income, earning less than \$25,000. Nearly 75 percent of renting households earn less than the median income for a four-person household. Above moderate income households (earning more than \$93,000 for a four-person household) represent more of the owner-occupied households than renting households: approximately 23 percent of homeowners are known to earn more than \$93,000, while only 9 percent of renting households fall in the same income category.

Table HTR-11 Income Distribution by Household 2018 in Yucca Valley

Income	Number of Households				
	Owner Occupied		Renter Occupied		
	Number	% of	Number	% of	
		Total		Total	
\$0-\$10,000	409	7.1%	349	11.2%	
\$10,000-\$14,999	205	3.6%	422	13.5%	
\$15,000-\$24,999	1025	17.8%	388	12.4%	
\$25,000-\$34,999	524	9.1%	342	10.9%	
\$35,000-\$49,999	742	12.9%	534	17.1%	
\$50,000-\$74,999	866	15.0%	287	9.2%	
\$75,000-\$99,999	656	11.4%	523	16.7%	
\$100,000-\$149,000	925	16.0%	220	7.0%	
\$150,000+	414	7.2%	64	2.0%	
Total	5,766		3,129		

Source: ACS 2014-2018, Table B25118.

### 2.3 Housing Characteristics

### **Housing Mix**

Yucca Valley has traditionally been a single-family residential community. In 2019, nearly 80 percent of the town's housing stock was single-family detached units. Recent specific plans and updated land uses in the 2014 General Plan encourage a greater variety of housing types, including apartments and senior housing. As the Town seeks opportunities to develop and grow, clustered residential uses with higher densities may be implemented to minimize impacts to natural open space areas. Table HTR-12 describes the types of units found in town in 2019.



Table HTR-12 Housing by Units 2019

Housing Type	Number	% of Total
Single-Family Detached	7,552	77.2%
Single-Family Attached	299	3.1%
Multifamily 2 to 4 Units	702	7.2%
Multifamily 5 Units Plus	470	4.8%
Mobile Home	756	7.7%
Total	9,779	100%

Source: SCAG Housing Element Data. Department of Finance, E-5 Population and Housing Estimates for Cities, Counties, and the State – January 2010-2019.

### **Housing Unit Projections**

The SCAG Detailed Modeling Projections for 2045 updated projections for population, households, and jobs for 2045 for low-, mid-, and high-growth scenarios, using 2016 as a baseline for comparison. Table HTR-13 reports the midgrowth scenario as a 29.8 percent increase in housing units in Yucca Valley, from 8,400 in 2016 to 10,900 housing units in 2045. This prediction is consistent with Yucca Valley's current positioning as supplying employees to major employers in San Bernardino County. None of the major employers are in the town limits. The Yucca Valley housing unit growth rate is lower than the expected growth rate of similar cities and of San Bernardino County as a whole. Twentynine Palms is expected to have the highest housing unit growth rate (40.5 percent), followed closely by Yucaipa (39.6 percent).

Table HTR-13 Housing Unit Growth Projections

Jurisdiction	2016	2045	Percent Change
Yucca Valley	8,400	10,900	29.8%
Twentynine Palms	8,400	11,800	40.5%
Yucaipa	18,700	26,100	39.6%
Big Bear Lake	2,100	2,800	33.3%
San Bernardino County	630,000	875,000	38.8%

Source: SCAG RTP/SCS, 2020, Table 14.

### Age of Housing Stock

One measure of housing condition is age. Safe and attractive housing improves the town's image and quality of life for its residents. Older housing can be costly to maintain and may require replacement. Table HTR-14 shows the number of units, by year built, in the town. Currently (2018), 5,361 units, or 53.8 percent of the housing stock is between 30 and 50 years old. Units constructed 30 years ago often require minor rehabilitation to comply with new safety standards and repair signs of inadequate maintenance. About 13.9 percent of the town's homes are 50 years or older. Homes built over 50 years ago are more likely to be in need of substantial rehabilitation.

Table HTR-14

Age of Housing Stock in Yucca Valley 2018

Year Built	Number	% of Total
Built 2014 or later	63	0.6%
Built 2010 to 2013	6	0.1%
Built 2000 to 2009	2,221	22.3%
Built 1990 to 1999	924	9.3%
Built 1980 to 1989	1,462	14.7%
Built 1970 to 1979	2,506	25.2%
Built 1960 to 1969	1,393	14.0%
Built 1950 to 1959	1,093	11.0%
Built 1949 or Earlier	296	3.0%
Total	9,964	

Source: ACS 2014-2018 5-year estimate. SCAG Housing Element Data.

### **Condition of Housing Stock**

The condition of the housing stock reflects its ability to adequately shelter residents and contribute to neighborhood quality and community pride. The condition of the housing stock can be demonstrated by the activities of the Code Compliance Division. For the period from 2014 through 2020, a total of 315 homes were cited for substandard conditions. A majority of the citations (205) were rectified by homeowner action. There were 110 substandard condition Code Compliance cases open in April 2021. Code Compliance estimates all 110 units require varying levels of rehabilitation, but only 3 units are in significant need of rehabilitation due to fire damage.



### **Housing Problems**

Table HTR-15 shows the number of households by tenure that have any housing problems according to the 2013-2017 ACS-based CHAS database. A housing problem includes conditions such as lack of kitchen or plumbing, more than one person per room, or a cost burden greater than 30 percent of the area median income (AMI) by income category. As shown in Table HTR-15, housing problems are experienced by the majority of extremely low- and very low-income households. Overall, 3,390 (64.6 percent) of the total very low- and extremely low-income households reported having any of the housing problems. Of extremely low- and very low-income renters, 68.1 percent reported having any housing problem, and 60.7 percent of owner-occupied households experienced any of the housing problems.

Table HTR-15 Housing Problems for All Households

Category	Renter- Occupied	Owner- Occupied	Total Households
Household income < 30% AMI with any housing problem	685	520	1,205
Household income > 30% to < 50% AMI with any housing problem	530	455	985
Total with a Housing Problem	1,785	1,605	3,390
Percentage of households (< 50% AMI) with any housing problem	68.1%	60.7%	64.6%

Source: HUD CHAS Data 2013-2017.

### Tenure and Vacancy

Tenure refers to whether a housing unit is owner or renter occupied. Adequate ownership and rental opportunities allow people of all incomes, household sizes, and lifestyles to choose the type of housing and location best suited to their needs and preferences. Tenure rates reflect the ability of the housing stock to meet the needs of households looking for investment or those looking for housing with fewer responsibilities and maintenance costs. Table HTR-16 shows that there were 5,766 owner-occupied housing units

in Yucca Valley in 2018 (64.8 percent of the occupied units), and 3,129 renter-occupied housing units (35.2 percent of the occupied units). Yucca Valley varies from the SCAG region as a whole because most of the town's units are owner occupied. Regionally, the majority of occupied units are renters (47.5 percent).

Table HTR-16 Household by Tenure

	Yucca Valley		SCAG		
	Number	Percentage	Number	Percentage	
Owner Occupied	5,766	64.8%	3,150,310	35.2%	
Renter Occupied	3,129	35.2%	2,852,437	47.5%	
Total Households	8,895		6,002,747		

Source: 2014-2018 5-year estimates. SCAG Housing Element Data.

Vacancy rates, in combination with housing tenure, also affect the price and rents charged for housing. A vacancy rate measures the overall housing availability in a community and is often a good indicator of how efficiently for-sale and rental housing units are meeting the current demand for housing. A vacancy rate of 5 percent for rental housing and 2 percent for ownership housing is generally considered healthy and suggests that there is a balance between the demand for and supply of housing. A lower vacancy rate may indicate that households are having difficulty in finding housing that is affordable, leading to overcrowding or households having to pay more than they can afford.

The town's vacancy rate was 10.9 percent in 2018, and 5.4 percent when considering seasonal units, as shown in Table HTR-17. The 10.9 percent rate is slightly lower than that reported in the previous Housing Element. Approximately 50 percent of all vacancies are due to seasonal occupation. These vacancies reflect vacation homes (typically occupied in the winter months) and a potential oversupply of housing. A high vacancy rate allows Yucca Valley residents and employees a variety of options when selecting housing. Having too many units on the market can result in a reduction in asking rents and sales prices, making the community more affordable to lower and moderate income households. Overall, Yucca Valley's vacancy rate is higher than the vacancy rate experienced in the SCAG region, and it is considered healthy when seasonal units are excluded. However, Town staff report a trend of few to no rental housing units available due to low turnover rates since 2018.



Table HTR-17 Vacancy Rates

vacancy hates	Yucca Valley		S	CAG
Housing Units by Occupancy Status	Number	Percentage of Total Units	Number	Percentage of Total Units
Housing Units	9,779	100%	6,634,320	100%
Total Occupied Housing Units	8,710	89.1%	6,126,631	92.3%
Vacant Housing Units	1,069	10.9%	507,689	7.7%
Vacant Housing Unit Subcategories	Number	Percentage of Vacant Units	Number	Percentage of Vacant Units
For Rent	148	13.8%	105,306	20.7%
Rented, not occupied	0	0.0%	27,532	5.4%
For Sale	123	11.5%	40,104	7.9%
Sold, not occupied	140	13.1%	22,839	4.5%
Seasonal	544	50.9%	170,043	33.5%
Migrant	0	0.0%	1,302	0.3%
Other	114	10.7%	140,563	27.7%
Vacancy Rates	10.9%		7.7%	
Vacancy Rates minus Seasonal Units	5.4%		5	.1%

Source: 2014-2018 5-year estimates. SCAG Housing Element Data.

Overcrowding: When occupancy exceeds more than one person per room (excluding the kitchen and bathrooms).

**Severe Overcrowding:** When occupancy exceeds more than 1.5 persons per room.

### Overcrowding

An overcrowded household is defined as one with more than one person per room. Households may be forced to overcrowd because they are unable to afford an adequately sized home. Overcrowding can overtax a home's utilities, such as plumbing, and create parking problems in residential areas. Table HTR-18 presents persons per room by occupied housing unit. Overcrowding is clearly not a significant issue in Yucca Valley, where less than 1 percent of owneroccupied housing units and less than 2 percent of renter-occupied housing units experience overcrowded conditions. In comparison, approximately 6.2 percent of owner-occupied housing units and 15.6 percent of renter-occupied housing units in the SCAG region experience overcrowded conditions.

Table HTR-18 Overcrowded Housing Units 2018

	Yucca \	Yucca Valley		\G	
Occupants Per Room	Housing	% of	Housing	% of	
Owner Occupied:	Units	Total	Units	Total	
1.00 to 1.50	22	0.4%	113,670	4.9%	
1.51 or more	0	0.0%	40,745	1.3%	
Renter Occupied:					
1.01 to 1.50	34	1.6%	261,085	15.6%	
1.51 or more	17	0.5%	182,873	0.0%	
Total	73		598,373		

Source: ACS 2014-2018 5-year estimates. SCAG Housing Element Data.

As shown in the table above, 73 housing units within the town met the HCD criteria for "overcrowded" conditions in 2010, representing less than 1 percent of the total occupied housing units. This low percentage of overcrowded households suggests the number and type of units available in the community are adequate to meet the housing needs of Yucca Valley residents.

### **Housing Affordability**

For decades Yucca Valley has been celebrated as an affordable place for seniors to retire. Residents of all ages are attracted to the community's affordable housing prices and rents, among other features such as natural open spaces and clean air. The affordability of housing in Yucca Valley is determined by market factors and residents' ability to pay.

Cost burden (overpayment for housing-related costs) for households making less than \$35,000 – putting them in the very low-income category – impacts almost 41 percent of renting households and 45 percent of ownership households in Yucca Valley. More information about cost burden impacts on residents within Yucca Valley are discussed in the Assessment of Fair Housing section.

As discussed in the following section, housing prices continue to rise in Yucca Valley following economic recovery from the housing market crash 2008. High housing costs can lead to a number of unwanted situations, such as overcrowding, overpayment, and deferred maintenance. The calculation for rental housing



affordability assumes that a household can expend up to 30 percent of its monthly income on housing. The calculation for ownership affordability assumes that a household can contribute 10 percent of the total mortgage on a down payment because of the equity and tax benefits of homeownership. Table HTR-19 shows the maximum rent and purchase price for two- and four-person households by income category, compared to the median rent and average home price in Yucca Valley. This shows that in Yucca Valley, homes for rent and homes for sale are affordable to the community's low-, moderate-, and above-moderate-income households.

Table HTR-19 Affordability Analysis, 2021

Income Category	Maximum Annual Income <sup>1</sup>	Maximum Affordable Rent <sup>2</sup>	Median Rent <sup>3</sup>	Maximum Affordable Price <sup>4</sup>	Average Home Price (Single Family) <sup>5</sup>	
Two-Person Ho	ousehold					
Extremely Low	\$19,000	\$475		\$89,700		
Very Low	\$31,600	\$790		\$149,100		
Low	\$50,600	\$1,265	\$858	\$238,800	\$200,000	
Moderate	\$74,400	\$1,860		\$351,200		
Above Moderate	N/A	>\$1,860		>\$351,200		
Four-Person H	ousehold					
Extremely Low	\$26,500	\$663		\$125,100		
Very Low	\$39,500	\$988		\$186,400		
Low	\$63,200	\$1,580	\$1,225	\$298,300	\$200,000	
Moderate	\$93,000	\$2,325		\$438,900		
Above Moderate	N/A	>\$2,325		>\$438,900		

Source: Zillow.com, 2021; HCD 2021 Income Limits, 2020; PlaceWorks, 2021.

- State of California income limits for San Bernardino County, 2021. Area Median Income = \$77,500. Note that the median income in Yucca Valley is lower than the median income for the greater region.
- <sup>2</sup> Calculated as 30% of income.
- <sup>3</sup> Assumes 1-bedroom unit for a family of two and a 2-bedroom unit for a family of four.
- 4 Affordable housing sales prices are based on the following assumed variables: a down payment that is 10% of total housing cost, a 1.2% property tax rate, 0.33% monthly interest rate, and a 30-year fixedrate mortgage at 4.00% annual interest rate (Zillow affordable payment calculator).
- <sup>5</sup> Most recent year available with this data was 2018, so 2018 data is used in this column.

### For-Sale Affordability

According to Core Logic/Data Quick data collected by SCAG, home sales in Yucca Valley from 2011 to 2018 more than doubled but consistently remained less than 36 percent of the average home sales price in the SCAG region.

According to DataQuick, the median home sales price for 2018 was \$200,000. Overall, the annual increase in median home prices did not exceed 20 percent and was highest between 2012 and 2013 (20.8 percent increase) and between 2017 and 2018 (17.6 percent increase). As shown in Table HTR-20, Yucca Valley home prices do not exceed SCAG prices, but rising prices in Yucca Valley have steadily closed the gap between the price discrepancy locally and regionally. In 2018, Yucca Valley median home prices were 35.7 percent of the median home prices for the SCAG region.

Table HTR-20 Median Sales Price

Sale Year	Yucca Valley	SCAG	Yucca Valley Percentage of SCAG Price
2011	\$84,000	\$305,119	27.5%
2012	\$90,000	\$313,168	28.7%
2013	\$108,750	\$391,613	27.8%
2014	\$125,000	\$432,797	28.9%
2015	\$135,000	\$460,367	29.3%
2016	\$155,000	\$491,504	31.5%
2017	\$170,000	\$527,515	32.2%
2018	\$200,000	\$560,977	35.7%

Source: SCAG Local Profiles, Core Logic/Data Quick. SCAG median home sales price calculated as household-weighted average of county medians. SCAG Housing Element Data.

#### Rental Affordability

Rental housing plays a vital role in providing housing affordable for a variety of household sizes and special needs. Apartments and multiplexes are a good fit for households that are not ready for the cost or responsibilities of homeownership, such as a large down payment and ongoing building and property maintenance. Singlefamily home rentals can meet the housing size and amenity needs of large lower and moderate-income families.



Looking at asking rents by number of bedrooms provides a clear understanding of the affordability of rental housing in Yucca Valley. An internet survey conducted in March 2021 found rents between \$867 and \$2,698 per month, with average prices being most expensive for 3-bedroom units. However, there was only one 4bedroom unit and one 5-bedroom unit available for rent at the time of the internet survey, so the average price of the largest homes may be skewed given the small sample size.

Table HTR-21 is a snapshot of rental housing prices in Yucca Valley. The multifamily and single-family rental stock is affordable to low-, moderate-, and above-moderate-income households, but not necessarily very low-, extremely low-, or larger low-income households (five or more members).

Table HTR-21 Average Rental Rates in Yucca Valley

<b>Unit Size</b>	Average	Median	Lowest	Highest
1 Bedroom	\$867	\$858	\$850	\$900
2 Bedroom	\$1,275	\$1,225	\$1,100	\$1,550
3 Bedroom	\$2,698	\$2,995	\$1,600	\$3,500
4 Bedroom <sup>1</sup>	\$1,700			
5 Bedroom <sup>1</sup>	\$2,600			

Source: Zillow, Apartments.com, Trulia, Hotpads, retrieved March 3, 2021.

#### 2.4 Special Needs

Individuals and families in certain subpopulations have traditionally faced significant challenges to finding and affording adequate housing. As determined by State housing element law, subpopulations with special circumstances affecting housing include seniors, persons with disabilities (including those with developmental disabilities), female-headed households, large households, farmworkers, and the homeless.

#### Seniors

Senior persons often seek housing based on affordability, proximity to services, proximity to public transportation, and accessibility. Senior households may reside on fixed incomes, resulting in limited housing opportunities and sensitivity to market increases in housing costs.

<sup>&</sup>lt;sup>1</sup> There was only one unit at this size available on rental listings at the time of the survey.

Seniors are a significant demographic group in Yucca Valley. The 2018 ACS identified a total of 2,673 householders in Yucca Valley over the age of 65, representing 30.1 percent of the total households in Yucca Valley, as shown in Table HTR-22. Yucca Valley's senior population increased since 2010, when people over the age of 65 comprised about 18 percent of the town's total population. Housing needs for seniors vary. Depending on income and health, seniors can reside comfortably in a variety of housing types, including single-family homes, low-maintenance apartments, age-restricted communities, and assisted living facilities. Senior renter households exceeded senior homeowner households in 2018: there were 2,294 senior homeowner and 2.673 senior renter households.

Table HTR-22 Senior Households in Yucca Valley in 2018

Householders	Owner-Occup	ied	Renter-Occup	Renter-Occupied		
by Age	Number of Households	Percent of Total	Number of Households	Percent of Total	Number of Households	Percent of Total
Total 65 and over	2,294	39.8%	379	12.1%	2,673	30.1%
65 to 74 years	1,252	21.7%	270	8.6%	1,522	17.1%
75 to 84 years	772	13.4%	49	1.6%	821	9.2%
85 years and over	270	4.7%	60	1.9%	330	3.7%
Total 64 and under	3,472	60.2%	2,750	87.9%	6,222	69.9%
Total (all ages)	5,766		3,129		8,895	

Source: ACS 2014-2018 5-year estimates. SCAG Housing Element Data.

Disabilities can create special housing needs for seniors. Limited mobility or sensory abilities make accessible, barrier-free housing and proximity to public transportation a priority for some senior households. According to the 2018 ACS data, 31.8 percent of all Yucca Valley residents aged 65 years and over have a disability, a total of 4,268 persons. Physical, self-care, and sensory disabilities are typically prevalent in senior communities. Senior residents seeking to remain independent benefit from housing in proximity to transit and programs that help them maintain and improve their homes.



As shown in Table HTR-23, most senior households fall within lower income categories, with over one-third living within the very lowincome category. Approximately 23 percent of senior households are considered low-income, and 38 percent of senior households are considered very low income.

Table HTR-23 Senior Households by Income Group

Income Group	Number	Percentage
Very Low (\$0 to < 50% of the AMI)	1,305	38%
Low (50% to 80% of the AMI)	765	23%
Moderate and Above Moderate (>80% AMI)	1,325	39%

Source: HUD CHAS, 2012-2016. SCAG Housing Element Data.

Numerous housing opportunities target seniors in Yucca Valley. There are six age-restricted mobile home parks and one agerestricted master planned manufactured home community. According to HCD, mobile and manufactured homes are an important source of affordable housing. According to the California Department of Health and Human Services, there are seven residential care facilities for seniors in Yucca Valley, with a combined capacity to serve 180 individuals.

In addition to these existing resources, a new senior housing complex is planned. In October 2012, the Yucca Valley Senior Apartments Specific Plan received low-income housing tax credits that completed the financial needs of the project. Other financial resources for this lower income multifamily senior project include funds from the Town of Yucca Valley, traditional lending, and the County of San Bernardino HOME program. The project opened in 2014. The Yucca Valley Senior Apartments site is adjacent to Town Hall, the Senior Center, Community Center, Library, Hi-Desert Nature Museum, and public transit stops.

In Yucca Valley various services are available for seniors, including the Senior Center, which provides numerous activities for seniors to promote their health, lifelong learning, and involvement in the community. The Senior Center offers a daily lunch program as well as Meals on Wheels. The County Department of Social Services provides adult protection services for those who are neglected and in-home supportive services, which is an alternative to nursing homes or other long-term care facilities. The Center for Healthy Generations (previously the Morongo Basin Senior Support Center) offers a variety of programs to enhance the quality of life for senior

citizens, including a pool open daily and activities and special events. Reach Out Morongo Basin matches seniors and volunteers to help with shopping, minor home repairs and yard care, and social visits.

#### Persons with Disabilities

Disabled persons often have special housing needs with regard to accessibility, location, and transportation. They may face employment hardships and many rely on fixed incomes, reducing their ability to afford adequate housing. The breadth and variety of disabilities present a range of challenges for meeting the needs of disabled persons, including persons with developmental disabilities.

As shown in Table HTR-24, in 2018 there were approximately 2,117 persons living with a disability in Yucca Valley. Within this population, 26.5 percent are within the labor force, with 20.5 percent employed and 6.3 percent unemployed. Most of Yucca Valley's population with disabilities is not in the labor force.

Table HTR-24 Disability by Employment Status

Disability by Employment status						
Disability Status	Number	% of Total				
People with a Disability						
Employed	433	20.5%				
Unemployed	134	6.3%				
Not in Labor Force	1,550	73.2%				
Total	2,117	100.0%				
People with no Disability						
Employed	6,872	69.6%				
Unemployed	850	8.6%				
Not in Labor Force	2,151	21.8%				
Total	9,873	100.0%				

Source: ACS 2014-2018 5-year Estimates. SCAG Housing Element Data.

The American Community Survey for 2018 collected data for persons with types of disabilities, including hearing, vision, cognitive, ambulatory, self-care, and independent living difficulty. Table HTR-25 shows the types of disabilities experienced by adults in Yucca Valley. Almost a third of Yucca Valley residents living with a disability experience an ambulatory disability, and 14.9 percent live with a cognitive disability.



Table HTR-25
Person with Disabilities by Disability Type 2018 in Yucca Valley

Persons with Disability by Disability Type	Number	% of Total Disabilities <sup>1</sup>
Hearing	908	9.4%
Vision	676	7.0%
Cognitive	1,449	14.9%
Ambulatory	2,824	29.1%
Self-care	1,686	17.4%
Independent Living	2,151	22.2%

Source: ACS 2014-2018 5-year Estimates. SCAG Housing Element Data.

Some disabilities are not closely tracked by the Census or American Community Survey. For example, the surveys do not specifically record persons or households affected by developmental disabilities, including autism spectrum disorders. Federal law defines developmental disability as a severe, chronic disability that:

- Is attributable to a mental or physical impairment or a combination of mental and physical impairments.
- Is manifested before the individual attains age 22.
- Is likely to continue indefinitely.
- Results in substantial functional limitations to three or more
  of the following areas of major life activities; self-care,
  receptive and expressive language, learning, mobility, selfdirection, capacity for independent living, and economic
  self-sufficiency.
- Reflects the individual's need for a combination and sequence of special, interdisciplinary, or generic services, supports, or other assistance that is of lifelong or extended duration and is individually planned and coordinated, except that such term, when applied to infants and young children means individuals from birth to age 5, inclusive, who have substantial developmental delay or specific congenital or acquired conditions with a high probability of resulting in developmental disabilities if services are not provided.

Since some disability types are not recorded for children below a certain age and some people may have more than one disability, calculating disability as a percentage of total population may not add to 100 percent.

Some residents with developmental disabilities may live comfortably without special accommodations, but others require a supervised living situation such as group housing or an assisted living facility, as shown in Table HTR-26. Yucca Valley residents with a developmental disability often live in the home of a parent, family, or guardian (126 residents). Those who do not live with a parent, family, or guardian reside in an independent living or supported living situation, community care facility, or foster care. Residents in the Town of Yucca Valley with developmental disabilities can seek assistance from Desert Arc. The facilities and programs of Desert Arc serve the greater Coachella Valley and the Morongo Basin. Desert Arc serves over 125 clients in the Morongo Basin area through a combination of day programs, employment and social service trainings, and case management /referral services. Their programs include a spectrum of services such as vocational training, job placement, independent living support, meals, and transportation. Desert Arc also operates an adult day care facility in Yucca Valley, which is a safe place for disabled adults to stay while their caregivers are away for a short time.

Table HTR-26
Developmentally Disabled Residents by Residence Type 2019

Yucca Valley Residences	Number			
By Residence:				
Home of Parent/Family/Guardian	126			
Independent/Supported Living	28			
Community Care Facility	5			
Intermediate Care Facility	0			
Foster/Family Home	5			
Other	0			
Total	164			
By Age:				
0–17 Years	59			
18+ Years	97			
Total	156			

Source: CA DDS consumer count by CA ZIP, age group and residence type for the end of June 2019. SCAG Housing Element Data.

People with disabilities may require modifications to allow freedom of movement to/from and within a housing unit. California Code of Regulations Title 24 sets forth accessibility and adaptability requirements for public buildings. The Town inspects plans to ensure compliance with Americans with Disabilities Act (ADA) standards. The Town's building code requires new residential



construction to comply with the ADA, which requires design standards for "qualified" buildings consisting of three or more units. These requirements include the incorporation of (1) adaptive design features for the interior of the unit; (2) accessible public use and common use areas; and (3) sufficiently wide doors to allow wheelchair access. The Town requires compliance with these standards as part of the building permit review, issuance, and inspection process. However, because these standards are not mandatory for single-family homes, in-home accessibility can be an issue for people with disabilities.

The Town has regulations allowing for reasonable accommodation in their zoning to allow accessibility ramps in residential setbacks and allow a process for disabled individuals or those acting on their behalf to make requests for relief from the various land use, zoning, or building laws, rules, policies, practices, and/or procedures of the Town.

#### Female-Headed Households

Female-headed households often have special housing needs for affordable housing, accessible childcare, health care, and other supportive services. In 2018, there were 1,225 female-headed households in the Town of Yucca Valley, with 643 of these households also having children, as shown in Table HTR-27. Femaleheaded single-parent families tend to have a lower rate of home ownership and lower household incomes in comparison to other households. Female-headed households with young children face additional challenges as the sole income earner, especially in affording adequate housing if they expend a high percentage of income on child care or if they are only employed part-time. Of the 643 female-headed households with children, 158 have children under 6 years old. Within Yucca Valley, there are four licensed child care facilities and seven in-home child care programs, including a Head Start and a State Preschool that serve lower income families.

Table HTR-27 Female-Headed Households 2018 in Yucca Valley

Householder Type	Housing Units	% of Total
Total Households	8,895	
Total Female-Headed Households (FHH)	1,225	13.8%
FHH with children	643	7.2%
FHH with children under 6	158	1.8%

Source: ACS 2014-2018 5-year Estimates. SCAG Housing Element Data.

### Large Households

A large family or household is one with five or more members. Large households are considered a special needs group because there is typically a limited supply of affordable housing, particularly rentals, with an adequate number of bedrooms.

As shown in Table HTR-28, there were 667 households with five or more members in town in 2018, of which 391 were homeowners and 276 were renters. This represents a decrease since 2010, when there were 887 such households. Large families are not a significant demographic group in Yucca Valley. Large families have a special need for three, four, or more bedrooms in a unit. The American Community Survey estimated that there were 4,441 three-bedroom units, 945 four-bedroom units, and 47 units with five or more bedrooms in 2018. Unlike other communities where most of the affordable rental units are small apartments, the majority of Yucca Valley's rental housing stock is single-family detached homes. These homes are more likely to accommodate large households, as indicated by the low rates of overcrowding mentioned previously.

Table HTR-28 Household Size by Tenure

Household	Owner-Occupied		Renter-Occupied		Total	
Size	Number of Households	Percentage of Total	Number of Households	Percentage of Total	Number of Households	Percentage of Total
1 Person Household	2,049	35.5%	826	26.4%	2,875	32.3%
2 Person Household	2,222	38.5%	975	31.2%	3,197	35.9%
3 Person Household	554	9.6%	513	16.4%	1,067	12.0%
4 Person Household	550	9.5%	539	17.2%	1,089	12.2%
5 Person Household	363	6.3%	145	4.6%	508	5.7%
6 Person Household	28	0.5%	114	3.6%	142	1.6%
7+ Person Household	0	0.0%	17	0.5%	17	0.2%
Total	5,766		3,129		8,895	

Source: ACS 2014-2018 5-year Estimate. SCAG Housing Element Data.



#### **Farmworkers**

Farmworkers typically have quite low incomes and sometimes have to relocate based on growing seasons, making finding and affording adequate housing more difficult. Based on the U.S. Department of Agriculture's Agricultural Census for San Bernardino County, there were 1,579 seasonal farmworkers working in San Bernardino County in 2017 and 667 permanent farmworkers. The 2017 Agricultural Census reported that 106 of the farmworkers were migrant workers. The 2018 ACS did not identify any Yucca Valley residents employed in "Agriculture, forestry, fishing and hunting, and mining," indicating that the County's farmworkers do not reside in Yucca Valley. Additionally, there is no commercial agricultural activity in town and therefore no need for farmworker housing.

### People Who Are Homeless

Numerous factors can contribute to homelessness, such as unemployment, domestic violence, mental illness, and substance abuse. In addition to housing, homeless people typically have a variety of other unmet needs like adequate medical care, job training, childcare, mental health care, financial counseling, substance abuse treatment, or English language education. People who are homeless are the community's most vulnerable residents.

Due to the mobile nature of homelessness, it can be difficult to identify the number of homeless persons in a community. The Morongo Unified School District records the number of homeless students because it receives McKinney-Vento Homeless Education funding to support local homeless children and teens. The District serves students from Yucca Valley, Joshua Tree, Morongo Valley, Marine Corps Air Ground Combat Center, and Landers. The District identified 680 students experiencing homelessness, approximately 8 percent of the student population. The Morongo Basin School District shared through consultation during the outreach process that students experiencing homelessness are either unsheltered or live "doubled- or tripled-up" with other families, leading to overcrowded housing situations and high risks for displacement.

As shown in Table HTR-29, a point-in-time survey of homeless persons conducted by the County of San Bernardino in 2019 identified 72 homeless persons in Yucca Valley. Of these, 27 self-reported as being sheltered and 45 reported as being unsheltered and lived in camps, cars, RVs, or vans. However, a point-in-time survey does not identify homeless persons who double or triple up to afford housing or shuffle between the houses of their friends and relatives.

Table HTR-29 Homeless Population in Yucca Valley

Category	Yucca Valley	SCAG Region
Sheltered	27	13,587
Unsheltered	45	53,231
Total Homeless	72	66,818
Total Population	22,236	19,021,787
Homeless Percent of Total Population	0.32%	0.35%

Source: 2019 San Bernardino County Point-In-Time Count. SCAG Housing Element Data.

In 2008, the Town signed a Letter of Commitment with the San Bernardino County Homeless Partnership and is participating in that program. The Partnership adopted the 10 Year Strategy to End Homelessness in San Bernardino County in 2009 and has a number of goals and tasks, including identifying and securing funds; coordinating participating agencies to encourage greater sharing of resources; and establishing multiple service centers throughout the county.

Although there are no homeless shelters in Yucca Valley, various agencies and organizations assist the homeless population. Regionally, a total of 703 beds are available year-round to persons experiencing homelessness. Many of the beds are available through programs that offer permanent housing (3,307 beds), permanent supportive housing (1,528 beds), and rapid rehousing (1,779 beds). Over 400 beds are available in emergency shelters. The closest emergency shelters to Yucca Valley are Morongo Basin Unity Home and American Red Cross, which are both in Joshua Tree. Numerous local faith-based organizations assist homeless persons with meals, personal item drives, coat drives, and other important needs, but do not provide residential facilities. Additionally, the Salvation Army provides emergency services, including food, clothing, and rent assistance. The County of San Bernardino operates a Transitional Assistance Department office in Yucca Valley, providing referrals and assistance from the County Department of Social Services. Some of the programs administered from this office include assistance for temporary housing, child care, and food stamps.



The Town's Development Code allows emergency shelters with a Special Use Permit in the Industrial zone. A Special Use Permit is a staff level review and does not necessitate a public hearing. The findings for approval are:

- 1. The conditions stated in the approval are deemed necessary to protect the public health, safety, and general welfare. The Conditions of Approval ensure the proposed project is in compliance with the requirements of the Town of Yucca Valley in relation to access, circulation, fire protection, building construction, and compatibility with surrounding land uses.
- 2. The proposed project is consistent with the goals, policies, standards, and maps of the Town of Yucca Valley General Plan.
- 3. The proposed use is consistent with development in the zone in which it is proposed.
- 4. The site is physically suitable for the proposed type and intensity of development.
- 5. The site for the proposed use is adequate in size and shape to accommodate the proposed use, and all yards, open spaces, setbacks, walls and fences, parking areas, landscaping, and other features have been included in the proposed site plan and conditions of approval.
- 6. The site for the proposed use has adequate access.
- 7. The proposed use will not have a substantial adverse effect on abutting property or on the permitted use thereof.
- 8. The lawful conditions stated in the approval are deemed necessary to protect the public health, safety, and general welfare.

There are currently over 500 acres of vacant Industrial land in town. These lands are more than sufficient to support the construction of homeless shelters during the planning period. However, the approval of a Special Use Permit may pose a constraint to development, and Program H1-4 is proposed to update the Development Code to allow emergency shelters by right in the industrial zone, in compliance with State law.

### Extremely Low-Income Households

Extremely low-income households earn annual incomes that are 30 percent or less of the area median income. Based on State income limits for 2021, a four-person extremely low-income household earns no more than \$26,500 and can afford \$663 per month for rent (expending up to 30 percent of annual income on housing). These households are generally living paycheck to paycheck and could be at risk of homelessness in the event of unemployment or a large expense such as medical treatment.

According to the HUD CHAS data for 2016, there were 1,545 extremely low-income households in town in 2016, representing 18.2 percent of all households. Of these households, 800 were renter occupied (25.2 percent of all renter households) and 745 were owner occupied (14.0 percent of all owner-occupied households). While most extremely low-income households were white (1,020 households, or 65.8 percent of extremely low-income households), this only represents about 16.1 percent of Yucca Valley's white households. Approximately 26.1 percent of black households, 24.9 percent of Hispanic households, and 22.3 percent of Asian households fall within Yucca Valley's extremely low-income group.

In January 2007, AB 2634 took effect, which requires housing elements to include an analysis of extremely low-income needs and address those needs in proposed programs. According to Government Code Section 65583(a)(1), the Town may "presume that 50 percent of the very low-income households qualify as extremely low-income households." For this reason, the number of very low-income units provided in the RHNA number has been split equally between these two income categories; HCD projects the need for 77 extremely low income-restricted housing units.

Extremely low income individuals or small households can be accommodated through accessory dwelling units, mobile homes, single room occupancy units, or renting a room in a private home. The Town permits a variety of housing opportunities by allowing single room occupancy units in the Industrial zone through a conditional use permit and accessory dwelling units by right in single family residential districts. Larger, extremely low income households may face greater difficulty in finding adequate and affordable housing, although the town does have many market rate, low-cost housing opportunities for families.



Many extremely low income households need public assistance, such as Housing Choice Vouchers (HCV), CalWORKS, SNAP, and Medi-Cal. State law requires that all landlords accept HCVs at apartment complexes and single-family rentals throughout Yucca Valley. Eligible households utilize HCVs to find housing in Yucca Valley, administered by the Housing Authority of County of San Bernardino (HACSB). As of April 2021, HACSB supported nearly 10,000 households countywide with rental assistance payments through the HCV program. Of those, 65 households elected to rent homes in Yucca Valley. Currently, the waitlist for HACSB's HCV program is closed, pending additional funding to expand the number of households the program can serve. Program H3-7 is proposed to address the needs of extremely low-income households and residents.

Deed-restricted housing is another important resource for extremely low income households. In 2021 there were four federally funded affordable housing projects in Yucca Valley, including 49 units at Sun West Villas Apartments, 32 units at Sunnyslope Apartments, 10 units at Yucca Valley Oasis, and 74 units at Yucca Valley Senior Apartments. The San Bernardino County Housing Authority owns and administers 30 apartment units in Yucca Valley that are affordable to lower income households.

### 2.5 Housing at Risk of Conversion

California law requires that all housing elements include an analysis of assisted multifamily housing projects. These assisted housing developments are multifamily rental housing complexes that receive government assistance under federal, State, and/or local programs. Housing that falls under this statute includes new construction assistance, rehabilitation assistance, and/or rental assistance. The analysis must verify units that are not at risk of conversion to market rents.

The reasons why publicly assisted housing might convert to market rate include mortgage prepayments and expiration of affordability restrictions. Affordable housing owned by a for-profit company is most likely to convert to market rents during inflationary times when market rents are increasing much faster than subsidized rents, and the project owner has a greater financial incentive to convert the project to market rents. Affordable housing owned by a public agency or nonprofit typically remains affordable.

In Yucca Valley there are four apartment complexes that are restricted to lower income households, as shown in Table HTR-30. None of these projects are at risk of converting to market rents within 10 years of the planning period.

Table HTR-30 Assisted Units in Yucca Valley

Name	Address	Affordable Units	Total Units	Expiration Date
Yucca Valley Senior Apartments	57110 Twentynine Palms Highway	74	75	2068
Sunwest Villas Apartments	6971 Mohawk Trail	49	50	2065
Sunnyslope Apartments	6947 Mohawk Trail	32	33	2065
Yucca Valley Oasis	7163 Sage Avenue	10	10	2032
<b>Total Units</b>		165	168	

Source: California Housing Partnership, 2021.

Sunwest Villas Apartments. This 50-unit apartment complex at 6971 Mohawk Trail offers 5 units affordable to households earning up to 50 percent of the area median income and 44 units to households earning up to 60 percent. Sunwest Villas Apartments has units sized for families; 38 units have two bedrooms and 12 have three.

Sunnyslope Apartments. This 33-unit apartment complex at 6947 Mohawk Trail includes 4 units affordable to households earning up to 50 percent of the area median income and 28 units to households earning up to 60 percent. Sunnyslope Apartments is a family housing project that includes small units for individuals and couples as well as larger units for families with children. Of the 33 units, 13 have one bedroom, 10 have two, and 10 have three. In 2011, the U.S. Department of Agriculture Section 515: Multifamily Rental Program funding was extended by 55 years.

Yucca Valley Oasis Apartments. This 10-unit apartment complex at Sage Avenue includes units affordable to very low-income households (2 units) and low-income households (8 units). Yucca Valley Oasis Apartments offers two-bedroom units. The 10 apartments in Yucca Valley Oasis are due to expire in 2032, three years after the end of the planning period in 2029.

**Community Housing Development Organization:** A private nonprofit community-based service organization that has the capacity to develop affordable housing for the community it serves.

**Qualified Entity:** Housing nonprofits that have been approved by the California Department of Housing and Community Development. To qualify, an entity must be able to maintain affordability for at least 30 years or the remaining term of assistance.



Yucca Valley Senior Apartments. This 75-unit senior apartment complex at 57110 Twentynine Palms Highway includes 8 units for senior households earning up to 30 percent of the area median income, 26 units to households earning up to 45 percent, 26 units earning up to 50 percent, and 14 units earning up to 55 percent. There are 74 one-bedroom units and 1 two-bedroom unit. The Yucca Valley Senior Apartments affordability is set to expire in 2068.

Housing Partners I, Inc. In 2011, the Housing Authority of the County of San Bernardino transferred all four of their lower income apartment complexes (7441 Cherokee Trail, 7333 Dumosa Avenue, 55730 Pueblo Trail, and 56021 Papago Trail) in Yucca Valley to their affiliate nonprofit, Housing Partners I Inc. Housing Partners I rehabilitates and preserves lower and moderate income housing at scattered sites throughout the county. As a Community Housing Development Organization, Housing Partners I is able to seek and secure funding to preserve affordable housing beyond what is available to the Housing Authority. By transferring the 30 units in Yucca Valley to Housing Partners I, the Housing Authority has ensured that they will remain affordable.

Although none of the affordability covenants are expected to expire within 10 years of the planning period, there are several resources available to preserve multifamily affordable housing in Yucca Valley. These resources include Low Income Housing Tax Credits, HOME Program funds, Substance Abuse and Mental Health Services Administration funds, Multifamily Mortgage Revenue Bonds, Housing Authority of San Bernardino County Housing Voucher Program, and other qualified entities. In addition, Program H4-1 is proposed to address a situation if any units become at risk during the planning period.

### 2.6 Assessment of Fair Housing

Assembly Bill (AB) 686 requires that all housing elements due on or after January 1, 2021, contain an Assessment of Fair Housing (AFH) consistent with the core elements of the analysis required by the federal AFFH Final Rule of July 16, 2015.

Under State law, affirmatively further fair housing means "taking meaningful actions, in addition to combatting discrimination, that overcome patterns of segregation and foster inclusive communities free from barriers that restrict access to opportunity based on protected characteristics."

AB 686 requires the Town of Yucca Valley and all jurisdictions in the state to complete three major requirements as part of the housing element update:

- Conduct an AFH that includes a summary of fair housing issues; an analysis of available federal, state, and local data knowledge to identify patterns of segregation or other barriers to fair housing; and prioritization of contributing factors to fair housing issues.
- 2. Prepare the Housing Element Land Inventory and identification of sites through the lens of AFFH.
- Include a program in the Housing Element that affirmatively furthers fair housing and promotes housing opportunities throughout the community for protected classes and addresses contributing factors identified in the AFH (applies to housing elements beginning January 1, 2019).

In order to comply with AB 686, the Town has completed the following outreach and analysis. Some of the information is based on the 2020-2025 San Bernardino County Regional Analysis of Impediments to Fair Housing Choice (Regional AI) that the Town participated in. The San Bernardino County Regional AI was completed in April 2020.

#### Outreach

As discussed in the Public Participation section of this Housing Element, the Town has used a variety of outreach methods, in addition to the standard public hearing process, to reach stakeholders and members of all socioeconomic segments of the town.

The San Bernardino County Regional Al used a variety of approaches to achieve meaningful public engagement with residents and stakeholders, including 20 public meetings, 20 stakeholder interviews, and a communitywide survey. Yucca Valley residents could participate and provide input by attending the public meeting held in Yucca Valley on July 16, 2019, which included an interactive discussion of fair housing, neighborhood conditions, and community resources in the region. Additionally, Yucca Valley residents could complete the 24-question communitywide survey available online and in hard-copy form. Responses from Yucca Valley residents primarily concerned the limited resources available to residents and accessibility issues. Residents acknowledged that the Town provides adequate services considering its limited resources, citing the Town is "trying to reach all with limited



resources" and "Code enforcement gets addressed pretty quickly." However, it's difficult for residents to access regional resources, due to being outside the service area ("help was denied because the area wasn't in the jurisdiction") and limitations such as unpaved roads ("Many roads are not paved"). Residents also identified a need for a variety of affordable housing types; specifically, units appropriate for persons with disabilities and affordable units to accommodate large families. As shown in Table HTR-28, large families do not represent a significant demographic group in Yucca Valley, and the number of large families decreased from 2010 to 2018. This could indicate that housing suitable for large families is not sufficiently available, forcing large families to search for housing outside of Yucca Valley.

Stakeholder interviews were conducted with 20 local providers of fair housing/legal advocacy, affordable housing, persons with seniors. low-income households, and Stakeholders spoke about housing conditions and fair housing issues regionally, but offered insights specific to the High Desert, which includes Yucca Valley. Stakeholders identified that "commuting and transportation," "lack of access to public transportation," and "lack of jobs" keep the High Desert from being an area of opportunity. In response to "Are there any barriers other than income/savings that might impact housing choices?" stakeholders found that "the prevalence of short-term rentals" and "access to needed services" affect housing choice in the eastern part of the county, including the High Desert. Thirty percent of stakeholders identified rental qualification requirements (e.g., credit history, eviction history, foreclosures) as a barrier to accessing housing countywide.

### Town of Yucca Valley History

The Serrano and Chemehuevi Peoples were the first residents of Yucca Valley. The Chemehuevi, part of the Southern Paiute, have been inhabitants of the Mojave Desert for thousands of years, and in the last few centuries migrated to the eastern parts of Joshua Tree National Park. The Serrano territory surrounded the oasis of Mara (near Twentynine Palms) and northern parts of Joshua Tree National Park. The influx of Mexican and American settlers into the Yucca Valley area in the 19th century for cattle ranching and gold mining in the San Bernardino Mountains led to the decimation of the Serrano and Chemehuevi Peoples' populations in the area due to smallpox epidemics and loss of land. In 1853, the Serrano and Chemehuevi Peoples lost their traditional lands when the federal government declared them public domain through the 1851 Land Claims Act. Remaining displaced Serrano were relocated to the Morongo Indian Reservation established in 1876, and the

Chemehuevi relocated to the Chemehuevi Valley Reservation in 1907.

The Town of Yucca Valley as its known today grew up around the prominent stagecoach stop and stock-watering location established by Mark Warren in 1878 known as Warren's Well. Over the early 20th century, homesteaders took up residence in the Morongo Basin. First veterans of the Spanish-American War on 160-acre parcels, then veterans of World War I in the 1920s. The establishment of a gas station in 1923 catalyzed Yucca Valley's development, leading to markets, additional gas stations, and homes. The Small Tract Act of 1938 allowed for development of 2.5- to 5-acre parcels around Yucca Valley, raising livestock and growing alfalfa, beans, and other crops. Yucca Valley was established with the purchase of 3,000 acres, installation of waterlines, and subsequent subdivision in 1946. The Town was incorporated in 1991.

Growth over the latter half the 20th century was tempered by the availability of water supply and water quality. A building moratorium was instituted in 1980 to address overdraft conditions of Warren Basin, the groundwater basin that supplies Yucca Valley water. The moratorium was overturned in 1990 when residents voted to approve funding the construction of the Morongo Basin Pipeline. The Town incorporated in 1991 with a population of 16,000 residents. To support future town growth and protect the local aquifer from contamination, the Hi-Desert Water District prepared plans to construct a new water treatment plant. The Town will finish construction of the water treatment plant in January 2022, providing a centralized sewer system with over 75 miles of pipes to transport waste water. With the completion of the new water treatment plant, Yucca Valley residents will not have to rely on septic systems.

### Assessment of Fair Housing Issues

The California Government Code Section 65583 (10)(A)(ii) requires the Town of Yucca Valley to analyze areas of segregation, racially or ethnically concentrated areas of poverty, disparities in access to opportunity, and disproportionate housing needs, including displacement risk. According to HCD and the 2021 California Tax Credit Committee (TCAC) Opportunity Map (Figure HTR-1), Yucca Valley contains a mixture of high resource, moderate resource, and low resource areas.

The 2021 TCAC map includes a census tract with missing/insufficient data (census tract 104.11) that encompasses Yucca Valley north of Sunnyslope Drive and east of Highway 247. The TCAC map will exclude census tracts from being categorized as "high resource,"

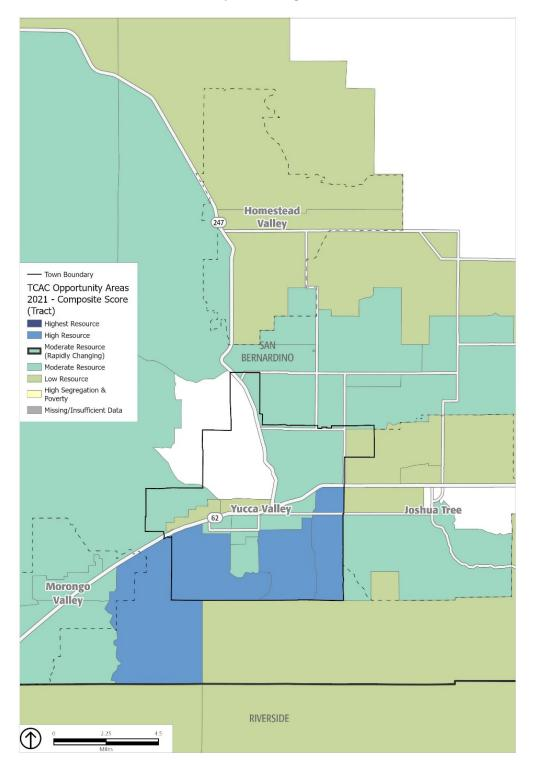


"medium resource," or "low resource" when there is unreliable or insufficient data. The California Census Office identified this census tract as "hard to count" due to high vacancy rate (12.4 percent, including seasonal), an unemployment rate potentially leading to unsettled housing situations (14.5 percent), the number of households receiving public assistance, the potential reluctance to share true household size (8.5 percent), and limited broadband internet in the area (20 to 40 percent of households without internet). Town staff reviewed the 2020 TCAC Map (Figure HTR-1), which identifies this census tract as low resource and found that categorization accurate.

The HCD/TCAC opportunity area map identifies areas in every region of the state whose characteristics have been shown by research to support positive economic, educational, and health outcomes for low-income families—particularly long-term outcomes for children. Specifically, the TCAC Opportunity Map uses a composite score based on education, economic, and environmental indicators to categorize areas as "high resource," "medium resource," and "low resource." HCD describes its approach to assigning resource areas thusly:

Calculating index scores for nonfiltered areas. The TCAC/HCD Opportunity Map calculates regionally derived opportunity index scores for non-filtered tracts and rural block groups using twentyone indicators described later in [the Methodology for the 2021 TCAC/HCD Opportunity Map document]. These index scores make it possible to sort each non-filtered tract or rural block group into opportunity categories according to their rank within the region or rural county. To allow TCAC and HCD to incentivize equitable development patterns in each region to the same degree, the TCAC/HCD Opportunity Map allocates the 20 percent of tracts or rural block groups in each region or rural county, respectively, with the highest relative index scores to the "Highest Resource" designation and the next 20 percent to the "High Resource" designation. Each region thus ends up with 40 percent of its total tracts with reliable data as Highest or High Resource (or 40 percent of block groups in rural counties). The remaining non-filtered tracts or rural block groups are then evenly divided into "Low Resource" and "Moderate Resource" categories.

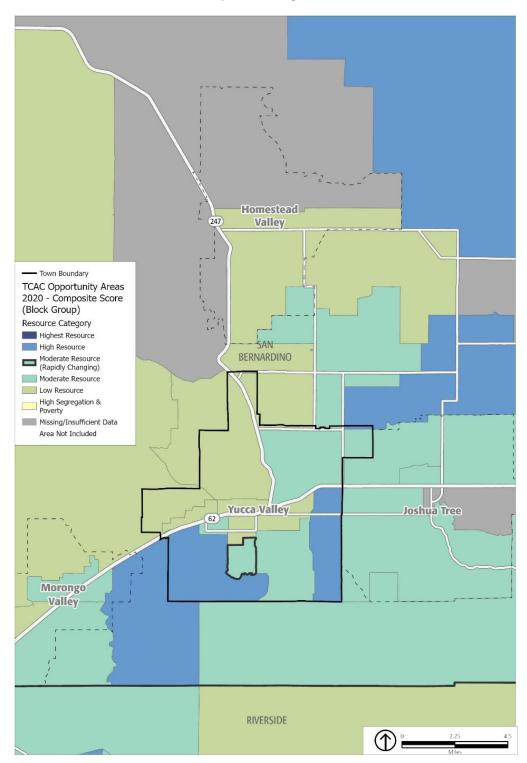
Figure HTR-1 HCD/TCAC Map 2021



TCAC 2021, census tracts



Figure HTR-2 HCD/TCAC Map 2020



TCAC 2021, census tracts

Yucca Valley's high resource areas are concentrated in the southern half of the town, south of Highway 62 to Kickapoo Trail, Navajo Trail to Acoma Trail, San Andreas Road to Sage Avenue, Onaga Trail to Balsa Avenue, Arcadia Trail to Avalon Avenue, and Highway 62 to the town boundaries. This area is largely residential, with larger lots in the foothills of the San Bernardino Mountains that provide views of Yucca Valley. The larger lots can support keeping livestock and horses. Other areas south of Highway 62 are designated as moderate resource, as is much of Yucca Valley west of Pioneertown Road and the area east of Highway 247. These areas have access to many of the same resources as the high resource areas but may have lower median home values, fewer educational opportunities, or other factors that lower their indexes for economic, environmental, and educational indicators. The moderate resource areas in Yucca Valley score similarly to the high resource areas for environment and education indicators but score lower than the high resource areas for economic indicators, suggesting the moderate resource areas have less economic mobility due to increased poverty, lower rates post-secondary school attainment, higher rates unemployment, and low proximity to jobs. Yucca Valley's moderate resource areas are predominantly single-family residential, though typically smaller lot sizes than south Yucca Valley. The moderate areas also include higher integration of commercial areas, especially along Highway 62.

The low resource areas are concentrated in central Yucca Valley, bounded to the south by Highway 62, the east by Highway 247 and north and west by Sunnyslope Drive to Shawnee Trail, Sunland Drive to Camino del Cielo Trail, Coyote Trail to Camino del Cielo Trail, Benecia Trail to Fairway Drive, and Pinon Drive to Rockaway Avenue. Low resource areas typically have limited access to education and employment opportunities and may have poor environmental quality. In Yucca Valley, the low resource areas score poorly for economic indicators, which demonstrates low economic mobility due to high rates of poverty and unemployment and low rates of post-secondary school attainment and proximity to jobs. Based on the TCAC methodology, Yucca Valley does not have areas of high segregation and poverty. In an areas of high segregation and poverty, at least 30 percent of the population is below the federal poverty level, and patterns of racial segregation exist. The Town also individually analyzed these factors and several other factors, described below, to assess patterns that may further constrain fair housing and identify actions to combat these.



The Town has conducted the following analysis of available data to assess local access to opportunities and indicators of fair housing issues, in addition to the designations provided by the TCAC/HCD Opportunity Areas map. Data for disability, poverty, and familial status was available at the census tract level, and data for rates of opportunity areas, median income, overpayment, jobs proximity, and diversity were available at the block group level. The Town has used the most localized level of data available for the analysis.

#### Patterns of Integration and Segregation

To assess patterns of segregation and integration, the Town analyzed four characteristics: diversity index, income, familial status, and disability as of 2019 (2018 for Diversity Index). This information is displayed in Figures HTR-3 through HTR-8.

While there are no racially or ethnically concentrated areas of poverty (R/ECAPs) in Yucca Valley, there is a census tract with a higher rate of poverty, with over 40 percent of the population experiencing poverty. That tract includes the westernmost area of Yucca Valley north of Highway 62 and west of Pinon Drive and Rockaway Avenue, designated as a moderate resource area. This census tract is primarily composed of land in unincorporated San Bernardino County with a small overlap with town boundaries, encompassing several small, remote towns that may contribute to the census tract's high rate of poverty. The closest R/ECAPs are in the City of Desert Hot Springs to the south and the cities of Highland, San Bernardino, Riverside, Fontana, and Ontario to the west. To the north, the cities of Victorville and Adelanto also contain R/ECAPs. A R/ECAP is a designation developed by the Department of Housing and Urban Development (HUD) to identify areas in which 50 percent or more of the population identifies as non-white and 40 percent or more of households are earning an income below the federal poverty line. The R/ECAPs in the cities listed above coincide with areas with a predominant Hispanic population. Yucca Valley residents, however, are predominantly white, with more than 50 percent of the population identifying as white town-wide. As discussed in the San Bernardino County Regional AI, the population distribution in Yucca Valley, along with Big Bear Lake, Joshua Tree, Palms, Yucaipa, and Needles overrepresentation and concentration of white residents compared to other parts of the county. Shifts in patterns of racial and ethnic groups regionally between 2010 and 2018 have resulted in a more diverse but less integrated population in San Bernardino County, based on the Diversity Index, with 100 being perfect diversity and 0 being no diversity. Areas of high diversity (receiving diversity index value greater than or equal to 70) continue to be largely

concentrated in the urbanized, San Bernardino Valley and the cities of Victorville, Adelanto, Hesperia, and Apple Valley, correlating with the distribution of R/ECAPs. These areas, while predominantly Hispanic, also feature higher concentrations of Black residents as compared to the High Desert. Census tracts designated as R/ECAPs in San Bernardino County are predominantly Hispanic with Black/African Americans often the second-most prevalent community. Within Yucca Valley, similar to other High Desert jurisdictions, the Black population comprises less than five percent of the town's total population as of 2018 (Table HTR-3). However, diversity has increased in Yucca Valley since 2010. As shown in Figure HTR-3, the areas of greatest diversity in 2010 were concentrated along the Highway 62 corridor west of Highway 247, designated as low and moderate resource. Areas in south and east Yucca Valley, designated as moderate and high resource areas, had moderate levels of diversity, while the low and moderate resource areas in north-west Yucca Valley had the lowest levels of diversity. The 2018 Diversity Index (Figure HTR-4) shows diversity increased, especially in the moderate and high resource areas in south and east Yucca Valley. Areas of low diversity in northwest Yucca Valley remained unchanged. To support the trend of increased diversity in Yucca Valley, the Town has included Programs H1-3 and H2-1 to encourage a variety of housing types, including ADUs, single-room occupancy (SROs), and higher density residential, for a range of incomes and household sizes to ensure there are housing opportunities to meet a variety of housing needs.

Racially concentrated areas of affluence (RCAA) persist due to decades of focused investment, appreciated value of real estate, and ability to build multi-generational wealth. Census tracts designated by HUD as RCAAs have a White population that comprise at least 80 percent of the total population and a median income greater than \$125,000 annually. Yucca Valley has a predominantly White population town-wide, with White residents accounting for at least 60 percent of the population in all of the census tracts that comprise the town. However, the Town does not contain any census tracts with a median income greater than \$125,000. As will be discussed in further detail, the two census tracts within Yucca Valley with highest median incomes (\$90,000 and \$118,000) fall within Yucca Valley's high resource area. While White residents represent the majority of the population in these census tracts, they also feature moderate levels of diversity (Figure HTR-4), with Hispanic residents accounting for approximately 20 percent of the population in each of the census tracts. Yucca Valley has two census tracts in which White residents exceed 80 percent of the population, located in northwest Yucca Valley north of Sunnyslope Drive. While exhibiting



low levels of diversity (Figures HTR-3 and HTR-4), these census tracts have median incomes of approximately \$45,000, earning slightly more than half of the HCD 2020 State Median Income (\$87,100). Within Yucca Valley, diversity does not appear to correlate with income, let alone create racially concentrated areas of poverty or affluence, likely due to the predominance of White residents across all income levels. Regionally, census tracts with median income greater than \$125,000 are primarily found in the urbanized San Bernardino Valley, specifically, the cities of Yucaipa, Redlands, Loma Linda, Highland, and Rancho Cucamonga. The census tracts correspond with high resource designated areas. While White residents did have a significant presence in most of these census tracts, White residents did not exceed 80 percent of the population of each census tract. Eastern Yucaipa had the highest concentration of White residents (74 percent) of census tracts with a median income exceeding \$125,000. Across San Bernardino County, White and Hispanic residents comprise the majority of the population in census tracts with median incomes exceeding \$125,000, indicating that other communities of color are not highly represented high resource areas.

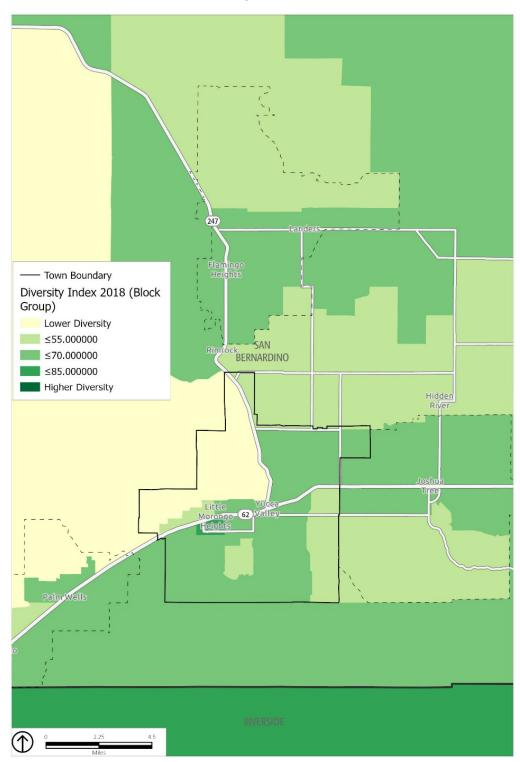
Homestead 247 Valley --- Town Boundary Diversity Index 2010 (Block Group) 2010 Diversity Index (Esri) Lower Diversity SAN BERNARDINO Higher Diversity Yucca Valley Joshua Tree Morongo Valley

Figure HTR-3
Diversity Index 2010

Source: Esri (2010), by block group.



Figure HTR-4
Diversity Index 2018

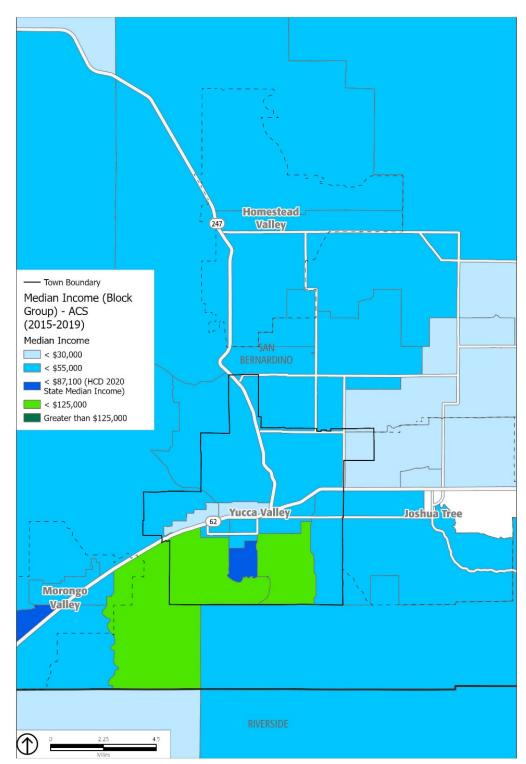


Source: Esri (2018), by block group.

Between 2014 and 2019, the median income of Yucca Valley's population increased in most areas of the town, with the exception of the low resource area along the Highway 62 corridor and west of Highway 247. The median income in 2014 was overall less than the area median income (\$80,000) with a clear north-south division: north of Highway 62 had a median income less than \$40,000 and south of Highway 62 had a median income less than \$60,000. As shown in Figure HTR-5, the median income increased in most areas of Yucca Valley and particularly in the high resource areas south of Highway 62, where the median income rose to approximately \$118,000 in southwest Yucca Valley and \$90,000 in south central Yucca Valley, bounded by Sage Avenue to the west and Palomar Avenue and Joshua Lane to the east. Few areas of the High Desert have experienced the same increase in median income seen in Yucca Valley. Residents of Twentynine Palms, Big Bear Lake, and communities in unincorporated San Bernardino County (such as Morongo Valley, Joshua Tree, and Landers) predominantly earn less than the HCD 2020 State Median Income (\$87,100). Northwest San Bernardino County has also seen little increase in median income, with the exception of neighborhoods in Apple Valley, Hesperia, and Victorville west of Highway 15. San Bernardino County rural jurisdictions outside of the San Bernardino Valley may stay economically depressed due to a lack of access to local, high-paying jobs. The urbanized jurisdictions in San Bernardino County, including Yucaipa, Redlands, Loma Linda, Highland, and Rancho Cucamonga, contain very high median incomes (greater than \$125,000). While median incomes have increased in Yucca Valley, the number of residents experiencing poverty has also increased since 2014. In addition to west Yucca Valley, which has the highest rates of poverty as discussed above, all areas north of Highway 62 increased from 10 to 20 percent of the population experiencing poverty to 20 to 30 percent and 30 to 40 percent in the area of Yucca Valley east of Yucca Mesa Road. This suggests that while median incomes increased for some residents of Yucca Valley, the cost of living in Yucca Valley has become unaffordable for more households. This reflects the experiences reported by stakeholders that low-income residents and persons with disabilities have had increased risk of displacement and have been unable to find affordable housing options due to the increased desirability of the Yucca Valley area. The Town has included Programs H1-3, H2-1, H2-2, H3-1, H3-2, and H3-3 to encourage development of affordable housing for low- and extremely low-income individuals and address displacement risk to meet the needs of Yucca Valley residents



Figure HTR-5 Median Income



Source: ACS (2015-2019), by block group

As shown in Figure HTR-6, although most areas of Yucca Valley feature high levels of married families with children, female-headed households with children are concentrated in Yucca Valley's low resource areas along the Highway 62 corridor, the low resource area west of Highway 247 and the moderate resource area east of Highway 247. In these areas, 40 to 60 percent of children live in a female-headed household, which do not exceed 40 percent in all other areas of the town (designated as moderate and high resource). With nearly 80 percent of Yucca Valley's housing provided as singlefamily residential, Yucca Valley housing patterns support families with children. However, the concentration of female-headed households in low resource areas could indicate discriminatory practices or uneven distribution of housing types throughout Yucca Valley that would support female-headed households. As shown in Table H-27, female-headed households comprise 13.8 percent of Yucca Valley's households. Of households with children, femaleheaded households comprise almost 30 percent of households, according to ACS data. In Twentynine Palms, female-headed households similarly comprise nearly 30 percent of all households with children, which exceeds the countywide composition of femaleheaded households, which accounts for 21 percent of all households with children. Female-headed single-parent families tend to have a lower rate of home ownership and lower household incomes in comparison to other households and face additional difficulties securing housing. Affordable housing options available to femaleheaded households may be limited to the low-resource and moderate resource areas north of Highway 62, resulting in the concentration of female-headed households in these areas. Similar trends persist regionally in both the urbanized areas of southwest San Bernardino County and rural areas to the northwest, signaling that female-headed households have limited housing options in moderate and high resource areas of the county. To address this discrepancy in access, the Town will implement H2-1, H2-2, H3-1, H3-2, and H3-3 to ensure the development of affordable housing types, including in high resource areas.



- Town Boundary Familial Status (2015-2019)Homestead Percent of Children in Female Householder, No (247) Valley Spouse/Partner Present Households \_\_\_\_ ≤ 20% 20% - 40% 40% - 60% 60% - 80% > 80% BERNARDINO Yucca Valley Joshua Tree Morongó Valley RIVERSIDE

Figure HTR-6 Female-Headed Households 2019

Source: ACS (2015-2019), by census tract

Since 2014, the number of Yucca Valley's residents living with disabilities has increased; however, the increase has been concentrated in the low resource area areas north of Highway 62 and moderate resource area east of Highway 247. As shown in Figure HTR-7, in 2014 individuals with disabilities primarily resided in the moderate resource area in west Yucca Valley north of Highway 62 and the high resource area in west Yucca Valley south of Highway 62. (Each of these areas has between about 20 and 30 percent of the population living with a disability.) While the population with disabilities in these areas remained relatively stable, the representative population of persons with disabilities in the low resource area north of Highway 62 and moderate resource areas east of Highway 247 doubled from 2014 to 2019 (Figure HTR-8). Approximately 12 percent of the population in these areas lived with a disability in 2014; that rose to over 24 percent in 2019. The population of individuals with a disability remained relatively low in the urbanized areas of San Bernardino County between 2014 and 2019, but increased in the low resource areas in the northwest cities of Barstow, Victorville, Apple Valley, and surrounding communities, indicating these areas provided more housing opportunities for San Bernardino County residents with disabilities. Overall, Upland, the City of San Bernardino downtown, northeastern Victorville, the rural High Desert (including Yucca Valley), and much of the Coachella Valley have the highest concentrations of persons with disabilities. These areas largely do not coincide with R/ECAPs, except for downtown San Bernardino and the portion of Victorville that has a concentration of disabled persons. Individuals living with disabilities are particularly vulnerable from a fair housing perspective due to accessibility concerns or risk of discriminatory actions. Further, individuals with disabilities can have specific considerations for housing, such as affordability for fixed incomes, accessibility features, and access to transit and other resources, that further limit options when considering available housing types. Disability is the most common alleged basis for discrimination in fair housing cases from Yucca Valley from 2013 to 2021, as reported by the Inland Fair Housing and Mediation Board (IFHMB) and HUD. Fair housing cases related to disability can arise from denied housing, reasonable accommodation requests, or accessibility accommodation requests. The IFHMB identified the most pressing need for persons with disabilities in Yucca Valley is affordable housing with accessibility features and access to public transit. The type and affordability of housing available in moderate and high resource areas in south Yucca Valley may preclude disabled individuals from living in these neighborhoods. For these reasons, this housing element encourages development of affordable housing appropriately designed for persons with disabilities, considering access to public transit, commercial uses, and essential services (Program H2-1).



Valley Town Boundary Population with a Disability (Tract) - ACS (2010-2014) Percent of Population with a Disability BERNARDINO < 10% 10% - 20% 20% - 30% 30% - 40% > 40% Yucca Valley Joshua Tree Morongo Valley RIVERSIDE

Figure HTR-7
Population with a Disability 2014

Source: ACS (2010-2014), by census tract

Momestead Valley --- Town Boundary Percent Population with a Disability (Tract) - ACS (2015-2019) Percent of Population with a Disability BERNARDINO **10%** 10% - 20% 20% - 30% 30% - 40% > 40% Yucca Valley Joshua Tree Morongo Valley RIVERSIDE

Figure HTR-8 Population with a Disability 2019

Source: ACS (2015-2019), by census tract



In February 2021, the California Office for Environmental Health Hazard Assessment (COEHHA) released the fourth version of CalEnviroScreen, a tool that uses environmental, health, and socioeconomic indicators to map and compare community's environmental scores. A community with a high score, is one with higher levels of pollution and other negative environmental indicators. Overall, Yucca Valley has relatively low levels of pollution, similar to other small, rural jurisdictions in the Morongo Basin. Yucca Valley has lowest pollution levels in the rural southeastern corner of the town and higher levels north of Highway 62. The highest levels of pollution exist in west Yucca Valley, correlating with Yucca Valley's highest rates of poverty. As discussed above, this census tract is primarily composed of land in unincorporated San Bernardino County with a small overlap with town boundaries, encompassing several small, remote towns that may contribute to higher CalEnviroscreen score. Environmental conditions in Yucca Valley and the Morongo Basin closely reflect more closely reflect the conditions in other desert towns surrounding Joshua Tree National Park, including Desert Hot Springs, Palm Springs, and Thousand Springs in Riverside County. Within San Bernardino County, rural areas such as Big Bear City and Big Bear Lake also have relatively low levels of pollution afforded by the proximity to the San Bernardino National Forest and rural lifestyle. San Bernardino County's urban core, including the City of San Bernardino, Colton, Bloomington, and Ontario received high scores on CalEnviroscreen, indicating poor environmental conditions coinciding with areas designated as low resource or high segregation and poverty, resulting in environmental justice concerns for these residents with disproportionate access to affordable housing and a healthy living environment. While Yucca Valley enjoys low impacts from environmental conditions, the Town will address any barriers to fair housing that resulting from environmental conditions. The Town has assessed compatibility concerns and effects of hazardous materials in the Safety Element of the General Plan. Policies and programs to address environmental health and access to healthy communities are identified within that element.

#### Access to Opportunity

There are six schools Yucca Valley residents attend, four of which are within Yucca Valley town boundaries. All four schools within the town boundaries are south of Highway 62, primarily in the moderate resource areas (one elementary school, one middle school, and one high school). One elementary school is in the high resource area in southeastern Yucca Valley. All six schools are within the Morongo Basin Unified School District, which encompasses Yucca Valley, Twentynine Palms, and the surrounding unincorporated San

Bernardino County. In a State review of 2016 California Assessment of Student Performance and Progress (CAASPP) test scores listed on School-Ratings.com, the schools serving Yucca Valley residents do not score higher than within the 60th percentile. All Yucca Valley residents attend one middle school, which ranked in the 61st percentile, and one high school, which ranked in the 48th percentile, but attend different elementary schools. Yucca Valley's lowest performing school, an elementary school in the moderate resource area south of Highway 62, serves elementary school students in the low resource area along the Highway 62 corridor and high resource area in southwest Yucca Valley. According to CAASPP, 43 percent of the student population identify as Hispanic or Latino, which is the highest among all schools serving Yucca Valley residents and higher than other elementary schools by at least a third. All other elementary schools scored above the 50th percentile, with students residing in Yucca Valley's low and moderate resource areas north of Highway 62 attending the highest performing elementary school (62nd percentile). Morongo Basin Unified School District schools ranked moderately when compared to other schools within San Bernardino County. Across the county, cities with predominantly high resource areas had the highest ranked schools, such as the City of Chino Hills, which is predominantly high resource and had the highest performing schools in the county, while Victorville, Hesperia, and Barstow had the lowest performing schools. Under the California Accountability System, an annual assessment of student and school performance published by the California Department of Education, Morongo Basin Unified School District's students experiencing homelessness and socioeconomically disadvantaged students did not receive a performance score above medium. Specifically, homeless students showed high rates of chronic absence and very low performance scores in English and math test assessments. Socioeconomically disadvantaged students scored low compared to other students for college and career preparedness. This suggests that addressing security needs, including housing needs, would support students' ability to perform in school. This Housing Element commits a set of programs to increase housing opportunity for extremely-low income households, which includes housing opportunity for households experiencing homelessness. Programs that can offer housing stability to extremely low income households include encouraging development of ADUs (Program H1-3), reviewing regulations for supportive housing (Program H1-8), expanding opportunities for HCV, especially in the high-resource areas (Program H3-4), and pursuing partnerships with the County, nonprofits, and local developers to facilitate development of additional affordable housing (H2-2, H3-1, and H3-3).



Yucca Valley is served by the Morongo Basin Transit Authority (MBTA), which provides bus transit within the Morongo Basin (Yucca Valley, Joshua Tree, Landers, and Twentynine Palms). The Yucca Valley Transit Center, located in south-central Yucca Valley, serves as the primary transportation hub, with two lines providing transit within Yucca Valley and three commuter lines. Within Yucca Valley, the North Yucca Valley line offers stops north of Highway 62, and the South Yucca Valley line offers stops south of Highway 62. Both transit lines stay within central Yucca Valley along the Highway 62 corridor and do not offer stops in northern or southern Yucca Valley, including the low resource area in north Yucca Valley, likely due to the inconsistency of paved roads outside of central Yucca Valley. This supports feedback from local stakeholders and service providers that low-income areas in the outer areas of Yucca Valley have less access to resources, particularly seniors and persons with disabilities. MBTA does offer Ready Ride, an origin-to-destination service for seniors and passengers with disabilities at a discounted rate. This service is available in Yucca Valley Monday through Friday from 7:30 am to 4:15 pm. The commuter lines offer transit between Yucca Valley and Twentynine Palms, Yucca Valley and Landers, and Yucca Valley and Palm Springs. Standard fare changes based on the route and origination: \$2.50 for intercity lines, \$1.25 for neighborhood shuttles, and \$7.00 for Yucca Valley to Palm Springs. MBTA offers daily and monthly bus passes and discounted fare for seniors and persons with disabilities. The MBTA does not offer direct transit to the San Bernardino Valley. A commuter relying on public transit and needing to reach San Bernardino Valley would need to travel through Palm Springs, taking three different bus lines and about six hours of travel time to reach downtown San Bernardino. San Bernardino County's public transit service, Omnitrans, does not offer stops in the Morongo Basin. Yucca Valley residents traveling to San Bernardino Valley cannot rely on public transit as means of transportation. Yucca Valley will meet with MBTA and Omnitrans to identify unmet transit demand, particularly determining if Yucca Valley residents would benefit from frequent, direct access to San Bernardino Valley (Program H5-3).

As shown in Figure HTR-10, all of Yucca Valley features poor access to job centers. Much of central and north Yucca Valley, including all low resource areas, received the lowest scores in HUD's job proximity index for 2014 to 2017, which calculates scores based on the number of jobs filled by workers with less than a bachelor's degree that fall within a typical commute distance for low-wage workers in the region for each block group. This suggests Yucca Valley offers fewer job opportunities or further commutes for low wage workers, particularly workers in Yucca Valley's low resource

areas. However, the low and moderate resource areas along the Highway 62 corridor offer the best opportunities locally to provide jobs for a variety of skill levels as the Highway 62 corridor serves as the Town's primary commercial corridor. The Old Town Yuca Valley Specific Plan, which saddles Highway 62, and the Commercial-Mixed Use zone support the integration of housing along the Highway 62 with convenient access to the local job center. Further, as previously discussed, Yucca Valley's public transit that provides service within Yucca Valley and neighboring jurisdictions that could provide job opportunities, such as Twenty-Nine Palms, only offers stops in central Yucca Valley. As shown in Table HTR-9, less than 10 percent of Yucca Valley residents have a commute longer than 60 minutes. The mean commute time for Yucca Valley residents in 2019 was 26.1 minutes, which is less than the national average (26.9 minutes) and the San Bernardino County average (31.6 minutes), indicating Yucca Valley's low job proximity may be a result of few job opportunities for low-wage residents. The TCAC map categorized Yucca Valley's low resource areas primarily due to less positive economic outcomes for households in the Highway 62 corridor and in north Yucca Valley west of Highway 247, based on low access to jobs and wages offered at available jobs, as well as low median household incomes and home values. Local service providers and stakeholders expanded on the low economic outcomes for low-income households, reporting that recent desirability of Yucca Valley has increased housing costs, but job prospects and wages have not kept pace, resulting in precarious housing situations for low-income households. To increase job opportunity and improve economic mobility, Yucca Valley commits to place-based revitalization strategies to strengthen job opportunities in central Yucca Valley, including partnering with San Bernardino County to promote the CalWorks program to provide assistance for eligible, low-income families with children to meet basic needs and enter, or re-enter, the workforce (Program H5-3).



Clomesteed Valley --- Town Boundary Jobs Proximity Index (2014-2017) - HUD (Block Group) Jobs Proximity Index < 20 (Furthest Proximity)</p> 20 - 40 40 - 60 60 - 80 < 80 (Closest Proximity) Yucca Valley esti cultot Morongo Valley

Figure HTR-10 Job Proximity Index 2017

Source: HUD (2014-2017), by block group.

About one-third of Yucca Valley's population is over the age of 65 (see Table HTR-2). To meet the needs of Yucca Valley's senior population, there are six age-restricted mobile home parks and one age-restricted master planned manufactured home community, typically affordable to lower and moderate income households, and seven residential care facilities for seniors in Yucca Valley with a combined capacity to serve 180 individuals. In 2014, the Yucca Valley Senior Apartments opened, offering affordable housing for seniors adjacent to Town Hall, the Senior Center, Community Center, Library, Hi-Desert Nature Museum, and public transit stops. Yucca Valley residents with disabilities have similar housing needs as seniors, often living on fixed incomes and requiring reliable access to services. Residents in the Town of Yucca Valley with developmental disabilities can seek assistance from Desert Arc, which provides day programs, housing referral services, classes, and training for life, employment, and social skills. The facilities and programs of Desert Arc serve the greater Coachella Valley and the Morongo Basin. Local services providers that serve Yucca Valley residents with disabilities have difficulty accessing housing due to a lack of housing available for extremely-low income residents and the requirements for securing housing, such as credit history, that often disqualify persons with disabilities. Expansion of assisted units and Housing Choice Vouchers (HCV) in Yucca Valley would provide persons with disabilities more housing opportunities. The Town has committed to expanding assisted units and HCV vouchers through Program H3-4. The Town will additionally explore opportunities for affordable housing appropriate for persons with disabilities in close proximity to essential services (public transit, commercial areas, and public facilities) through Programs H2-1 and H2-2. The Town requires new developments to comply with Title 24 of the California Building Code to ensure that all new construction meets accessible design standards, thus ensuring that all new housing is accessible for all residents regardless of disability. Furthermore, the Town ensures that existing housing that may not meet the same accessibility requirements can be adapted as needed through their reasonable accommodation process, discussed in the Governmental Constraints section of this Housing Element.

Disproportionate Housing Need and Displacement Risk

As shown in Table HTR-15, housing problems are experienced by the majority of extremely low- and very low-income households, such as lack of kitchen or plumbing, more than one person per room, or a cost burden greater than 30 percent of the AMI by income category. Cost burden (overpayment for housing-related costs) for households making less than \$35,000 – putting them in the very low-income category – impacts almost 41 percent of renting households and 45 percent of ownership households in



Yucca Valley. In particular, cost burden impacts Yucca Valley's lowresource areas along the Highway 62 corridor and in north Yucca Valley. For renter households in south Yucca Valley, cost burden has improved substantially from 2014 to 2019. In 2014, between 40 and 60 percent of renting households in southwest Yucca Valley experienced cost burden, and 60 to 80 percent of renting households in southeast Yucca Valley experienced cost burden (Figure HTR-11). In 2019, the number of cost burdened renters decreased to between 20 and 40 percent (Figure HTR-12). The percentage of cost burdened renting households did not change north of Highway 62 since 2014. Across San Bernardino County, cost burden for renting households has improved from 2014 to 2019 but remains a widespread issue. The concentration of cost burdened renting households increases to over 40 percent of households or over 60 percent of households in the county's in census tracts designated as R/ECAPs in San Bernardino, Highland, San Bernardino, Fontana, Ontario, Victorville and Adelanto. As R/ECAP-designated census tract have higher rates of poverty (at least 40 percent of households), cost burden can put households at greater risk of homelessness.

Between 60 and 80 percent of renting households in north Yucca Valley's low resource areas and moderate resource area east of Highway 247 continue to experience cost burden. The Town will seek to address overpayment by creating below market rate housing, particularly housing affordable to very low- and extremely lowincome households and address the overall need for increased housing and affordability. The following programs work together to increase affordable housing opportunities through expanding HCVs, partnerships to create additional affordable housing units, and other means: Programs H1-3, H2-1, H2-2, H3-1, H3-3, H3-4 and H3-5.

Valley Town Boundary Percent of Renter Households for whom Gross Rent (Contract Rent Plus Tenant-Paid Utilities) is 30.0 Percent or More of Household Income (2010-2014) - ACS Tract Level < 20% 20% - 40% 40% - 60% 60% - 80% > 80% Yucca Valley Joshua Tree Morongo Valley RIVERSIDE

Figure HTR-11 Renter Overpayment 2014

Source: ACS (2010-2014), by census tract.



Valley Town Boundary Percent of Renter Households for whom Gross Rent (Contract Rent Plus Tenant-Paid Utilities) is 30.0 Percent or More of Household Income (2015-2019) - ACS Tract Level < 20% 20% - 40% 40% - 60% 60% - 80% > 80% Yucca Valley Joshua Tree Morongo Valley RIVERSIDE

Figure HTR-12 Renter Overpayment 2019

Source: ACS (2015-2019), by census tract.

Overcrowding is not a significant issue in Yucca Valley, with less than 1 percent of owner-occupied households living in an overcrowded living situation and less than 2 percent of renter-occupied households in an overcrowded living situation (Table HTR-18). Regionally, higher rates of overcrowding area are observed in areas characterized by higher amounts of multifamily housing, which tends to be more affordable, such as the dense, urban cities in San Bernardino Valley. Overcrowding typically occurs when available housing is too small to meet the needs of residents or when appropriately sized housing is unattainable due to cost or other factors. In this case, the lack of overcrowding in Yucca Valley may indicate that the current housing stock meets the needs of residents. Yucca Valley has few households of five persons or greater; households of this size only represent 6.8 percent of Yucca Valley households. Larger households may have needed to seek housing outside of Yucca Valley to find affordable, appropriately sized housing. The Town anticipates that H2-1 will serve to ensure adequate housing sites are provided and encourage a variety of housing types to meet the needs of diverse households and family structures.

Although Yucca Valley's housing stock is primarily between 30 and 50 years of age (HTR-22), the town is not characterized by major deficiencies regarding housing deterioration or livability issues. As shown in Table HTR-22, less than 14 percent of the town's housing units are over 50 years of age. The majority of Yucca Valley's housing stock is well maintained and in good condition, with only some instances of major rehabilitation needed for fire-damaged homes. As the housing stock ages, need for repair and rehabilitation may become more common, thus increasing the risk of displacement for occupants of those units. Therefore, the Town will continue to use its code enforcement program to bring substandard units into compliance with Town codes and improve overall housing conditions in Yucca Valley (Program H2-7). The Town will continue to seek funding to provide rehabilitation loans and grants for lowand moderate-income homeowners and rental property owners who are in need of assistance to rehabilitate or repair their homes (Program H3-5). As reported by the San Bernardino County Regional Al, nearly 60 percent of community members indicated via online survey that "Redevelopment/rehabilitation/demolition of blighted properties" is a high priority need and nearly 50 percent of respondents indicated "Increased code enforcement efforts" as a high priority need in San Bernardino County, suggesting condition of housing countywide may be deteriorating or unsafe for inhabitants and require rehabilitation.



Yucca Valley's proximity to Joshua Tree National Park and desert landscapes has made it a desirable location for short-term vacation rentals. Yucca Valley's vacancy rate of 10.9 percent is higher than SCAG's regional average of 7.7 percent and is primarily attributed to seasonal vacancies, which account for over 50 percent of Yucca Valley's vacant homes. An increased interest in short-term rentals can lead to displacement of existing residents, particularly for renter households relying on affordable rent to secure housing, as shortterm rentals become more profitable for property owners. During consultations, stakeholders shared that the growing short-term rental market has increased displacement risk for renter households by decreasing the stock of long-term rentals that are available. The Town has a short-term rental ordinance that requires a short-term rental permit from the Town and limits rentals to one per parcel. To limit displacement risk and impacts to existing renting households, Yucca Valley will continue to monitor impacts of the growth of shortterm rentals on long-term housing options (Program H5-3).

Displacement as a result of housing instability without sufficient affordable housing options can lead to increased risk of homelessness. In Yucca Valley, there are 72 persons experiencing homelessness as of 2019 (HTR-29). In 2016, there were 1,545 extremely low-income households, indicating that 18.2 percent of all households were at increased risk of homelessness. While Yucca Valley is predominantly white and most extremely low-income households were white (1,020 households, or 65.8 percent of extremely low-income households), this only represents about 16.1 percent of Yucca Valley's white households. Approximately 26.1 percent of black households, 24.9 percent of Hispanic households, and 22.3 percent of Asian households fall within Yucca Valley's extremely low-income group. Of the 72 persons experiencing homelessness in Yucca Valley, 27 persons are unsheltered, about one third of the persons experiencing homelessness. Countywide, a majority of the persons experiencing homelessness are unsheltered (2390 individuals or 76 percent of persons experiencing homelessness), based on the 2020 San Bernardino County Point in Time count. This indicates a need for housing for persons experiencing homelessness. The Town updated the Development Code to allow emergency shelters by right in the industrial zone in 2021 and commits to bring the development standards for emergency shelters into compliance with State law (Program H1-4).

#### Lending Discrimination

Data related to home loan applications is made available annually through the Consumer Financial Protection Bureau, through the Home Mortgage Disclosure Act. The Consumer Financial Protection provides mortgage data specific to census tracts as opposed to jurisdiction boundaries, so data for Yucca Valley exceeds town boundaries and encompasses areas of unincorporated San Bernardino County in the Morongo Basin. In 2020, white applicants accounted for 45 percent of all mortgage loan applications for home purchase and 52 percent of all originated loans in Yucca Valley and the surrounding area. Hispanic applicants (applicants indicating their race as "White" and ethnicity as "Hispanic or Latino") comprised 9 percent of loan applications and 10 percent of total applications originated. Asian and Black applicants each account for less than 3 percent of loan applications for home purchase, and American Indian and Native Hawaiian or Other Pacific Islander applicants each accounted for less than 1 percent of loan applications. This reflects the racial and ethnic composition of Yucca Valley and the surrounding area, which is predominantly white with a growing Hispanic population, as discussed. However, the low rate of Black, Asian, American Indian, and Native Hawaiian or Other Pacific Islander home purchase applications may indicate these groups have difficulty building capital necessary to pursue homeownership. In 2020, white applicants had the lowest denial rates across most loan types. White applicants primarily applied for conventional loans; of 354 total applications made by White applicants, 213 loans were originated (60 percent) and 32 denied (9 percent). The denial rate for white applicants only exceeded other races/ethnicities for United States Department of Agriculture loans, where white applicants' denial rate was 8 percent (4 applications) compared to zero percent for Hispanic applicants (10 out 10 applications originated) and Native Hawaiian or Other Pacific Islander applicants (1 out of 1 application originated). For all other loan types, the denial rate for Hispanic applicants is nearly double the white applicant denial rate, suggesting that Hispanic applicants have less success originating loans, which can deny access to high resource areas. Additionally, home ownership is a primary means of building equity and intergenerational wealth. White households have easier access to home ownership through approved loan applications and can benefit from the economic mobility home ownership provides, while Hispanic households have limited access to economic mobility through home ownership.



#### Land Use

Yucca Valley does not have a history of redlining; redlining was not a practice within San Bernardino County as it was in Los Angeles County. However, land use and zoning can impact ability to access high resource areas within the town. The town primarily concentrates zoning types that allow high density (therefore, affordable housing) within central Yucca Valley, corresponding with areas the low and moderate resource areas along Highway 62. Zones permitting low density stretch are located in north and south Yucca Valley. Southern Yucca Valley (south of Highway 62) is typified by large lots supporting single family housing with some zones (such as the RM zoning districts) permitting multifamily and is designated as high resource areas. Conversely, northern Yucca Valley, also typified by single family zoning, is designated as low and moderate resource areas. While single family zoning does not necessarily correspond with high resource areas, it limits the ability to provide high density (i.e., affordable) housing in the high resource areas south of Highway 62. However, as will be discussed further in the Sites Inventory Analysis, central Yucca Valley offers convenient access to essential resources, grocery stores, schools, and transit, all of which are not as accessible in the high resource areas in southern Yucca Valley. Therefore, Yucca Valley intends to prioritize placebased revitalization strategies to address existing fair housing issues and discrepancies in access to opportunities. While the Town has included programs to expand affordable housing opportunities into high resource areas (Program H2-1, Program H3-4, and Program H1-3), place-based strategies to revitalize central Yucca Valley will provide additional affordable housing opportunities in close concert to key essential services and commercial areas (H3-1 and H3-3).

#### **Enforcement and Outreach Capacity**

Yucca Valley enforces and complies with fair housing laws and regulation through a twofold process: review of Town policies and code for compliance with State law, and referring fair housing complaints to appropriate agencies. Yucca Valley refers fair housing complaints to the Inland Fair Housing and Mediation Board (IFHMB). The IFHMB serves as an intermediary to assist individuals in resolving issues related to housing discrimination, homeownership sustainability, rental complaints, and disputes in court through the provision of resource recommendations, education, and mediation. In addition, the IFHMB provides fair housing education, landlord/tenant counseling, and homebuyer HUD counseling, which includes first-time homebuyer education and mortgage default counseling. Services are available in English and Spanish and provided free of charge to clients. The Town disseminates

information about fair housing laws, resident rights, and remedies for fair housing complaints. The Town will continue to ensure that fair housing literature is available at Town Hall, other public facilities, religious institutions, and on the Town's website (Program H5-1, H5-2, and H5-3).

In addition, the Town demonstrates compliance or intention to comply with fair housing law through the following:

- The Town demonstrates compliance with Density Bonus Law (Gov. Code, §65915.) through its density bonus ordinance, which currently allows for an increase of at least 20 percent over the maximum allowable residential density. Assembly Bills 2753, 2372, 1763, 1227, and 2345 were passed in 2018, 2019, and 2020 and revised density bonus law to provide additional benefits for qualifying projects. As the Town's zoning requirements have not been updated to be consistent with recent State law, the Town will implement Program H3-2 proposes to update Development Code Chapter 9.47 to comply with ABs 2753, 2372, 1227, 1763, and 2345.
- The Town intends to comply with No-Net-Loss (Gov. Code §65863) through identifying a surplus of sites available to meet the Town's RHNA allocation. In total, the Town's surplus unit capacity is 387, composed of 84 lower income units, 198 moderate income units, and 105 above moderate income units.
- The Town intends to comply with the Housing Accountability Act (Gov. Code, § 65589.5) through updating the Development Code to allow emergency shelters by right in the industrial zone (Program H1-4).
- The Town will comply with SB 35 (Gov. Code §65913.4) by establishing a written policy or procedure, as well as other guidance as appropriate, to streamline the approval process and standards for eligible projects by 2022 (Program H3-6).
- The Town will comply with SB 330 (Gov. Code § 65589.5), relying on regulations set forth in the law for processing preliminary application for housing development projects, conducting no more than five hearings for housing projects that comply with objective general plan and development standards, and making a decision on a residential project within 90 days after certification of an environmental impact report or 60 days after adoption of a mitigated negative declaration or an environment report for an affordable housing project.



Between the period of 2016 to 2020, IFHMB received 32 complaints from Yucca Valley residents. The primary alleged basis of discrimination for fair housing complaints was disability, which includes cases of denied housing, reasonable accommodation, and accessibility modifications. IFHMB offers free mediation services as a lower-cost alternative to filing a court case. Unresolved cases are forwarded to the California Department of Fair Employment & Housing and HUD's Region IX Office of Fair Housing and Equal Opportunity. As part of the Fair Housing Assistance Program, the California Department of Fair Employment & Housing dual-files fair housing cases with HUD's Region IX Office of Fair Housing and Equal Opportunity (FHEO); HUD FHEO reported that just three cases were filed by residents of Yucca Valley between January 1, 2013, and March 23, 2021. Among these cases, two were based on disability and one case was based on disability and retaliation. All three cases resulted in a no-cause determination. None of these fair housing agencies provided specific location information for cases; either because they do not track the geographic origin of complaints or due to confidentiality concerns. Therefore, the Town was unable to conduct a spatial analysis of fair housing cases to identify any patterns or concentrations of fair housing issues in the town.

#### Site Inventory Analysis

The Town examined the opportunity area map prepared by HCD and TCAC (Figures HTR-1 and HTR-2). The opportunity area map identifies areas in every region of the state whose characteristics have been shown by research to support positive economic, educational, and health outcomes for low-income families—particularly long-term outcomes for children.

Using the statewide opportunity area map and indicators of segregation, displacement risk, and access to opportunity as overlays to the Town's sites inventory (Figures HTR-17 through HTR-25), the Town was able to identify if the sites identified in the inventory to accommodate the Regional Housing Needs Allocation (RHNA) affirmatively furthers fair housing. Figures HTR-17 through HTR-25 and accompanying charts included in this sites inventory analysis present the number of projected units by income category and overall site acreage that fall into each of the following indicators to assess how the sites inventory will affirmatively further fair housing: opportunity areas, low-to-moderate income population, female-headed households, population with a disability, job proximity, environmental conditions, overcrowding, overpayment for renters.

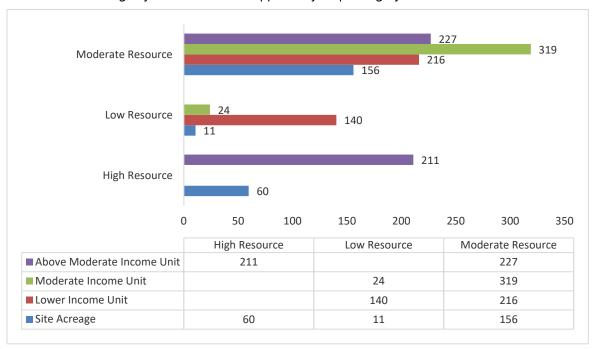
Potential Effects on Patterns of Integration and Segregation

Figure 17 shows the distribution of resource categorization throughout the Town, as defined by TCAC/HCD in 2020. (Note, Figure 17 relies on the 2021 TCAC/HCD map which, as discussed, does not determine a resource designation for the census tract covering much of north Yucca Valley west of Highway 247; however, none of the identified sites fall in that census tract so utilizing the 2021 TCAC/HCD map does not impact the site inventory analysis). The town's available sites are primarily in central Yucca Valley along the Highway 62 corridor, which spans high, moderate, and low resource areas. As depicted in Chart 1 (Units and Town Acreage by TCAC Resource Area Category), the majority of units identified for all incomes will be located in areas designated as moderate resource, with 51 percent of above moderate-income units, 93 percent of moderate-income units, and 60 percent of lower-income units planned in areas designated as moderate resource. Within Yucca Valley, the differentiation between low, moderate, and high resource designations is primarily due to differing access to economic attainment, which is measured by poverty rates, employment rates, level of adult education, median home value, and job proximity. As discussed, the majority of census tracts that fall within Yucca Valley score similarly for the other two domains of the opportunity map (environment and education), suggesting economic attainment is the most important factor to improve access to opportunity for low and moderate resource areas. Existing neighborhoods in moderate resource areas along the Highway 62 corridor feature a median income that does not exceed \$87,100 (HCD 2020 Statewide median income) with up to 20-30 percent of the population experiencing poverty. Therefore, integrating above moderate-, moderate-, and lower-income units in moderate resource areas will disrupt Yucca Valley's current stratification of income levels by promoting mixed-income communities (see Figure 18 and Chart 2). The inclusion of lower income units in moderate resource areas will facilitate housing mobility opportunities for these households. Similarly, incorporating moderate-income units and lower-income units promotes mixed-income communities in the low resource area bounded to the south by Highway 62, the east by Highway 247 and north and west by Sunnyslope Drive to Shawnee Trail, Sunland Drive to Camino del Cielo Trail, Coyote Trail to Camino del Cielo Trail, Benecia Trail to Fairway Drive, and Pinon Drive to Rockaway Avenue. This area has an existing median income not exceeding \$55,000 and between 20 to 30 percent of the population experiencing poverty. As discussed, households making less than \$35,000 – putting them in the very low-income category and likely concentrated in the low resource area in central Yucca Valley -



impacts almost 41 percent of renting households and 45 percent of ownership households in Yucca Valley, making these households particularly susceptible to displacement risk. The construction of lower-income units in low resource areas will aid in reducing displacement risk for lower income households by increasing the supply of affordable housing, thereby reducing the impact of scarcity on rental prices. The Town remains committed to strategies to introduce affordable housing opportunities in high resource areas, especially as there are no sites anticipated for lower income units in high resource areas. In 2022, the Town removed specific plan requirements for the C-MU zone, thereby removing a governmental constraint to permitting a variety of housing types in the C-MU zone, including C-MU zoned properties in high resource areas. Additionally, the Town has included Program H1-3 to promote ADU development in high resource areas and Program H2-1 to implement strategies to support high density residential development in high resource areas.

Chart HTR-1 Units and Site Acreage by 2021 TCAC/HCD Opportunity Map Category



Source: TCAC/HCD 2021; Town of Yucca Valley 2022

Chart HTR-2 Units and Site Acreage by Median Income



Source: ACS (2015-2019), by block group; Town of Yucca Valley 2022



 Town Boundary Layer TCAC Opportunity Areas 2021 - Composite Score (Tract) Highest Resource High Resource Moderate Resource (Rapidly Changing) Moderate Resource Low Resource High Segregation & Poverty Missing/Insufficient Data Housing Opportunity Site Income Category (247) Above Moderate Income Lower Moderate Alta Loma Dr Joshua Tree

Figure HTR-17
Site Inventory by 2021 TCAC/HCD Opportunity Map

Source: TCAC/HCD 2021; Town of Yucca Valley 2022

- Town Boundary Layer Homestead Valley Median Income (Block Group) - ACS (2015-2019) Median Income < \$30,000 < \$55,000 < \$87,100 (HCD 2020 State Median Income) < \$125,000 Greater than \$125,000 Housing Opportunity Site Income Category Above Moderate Income Lower Moderate

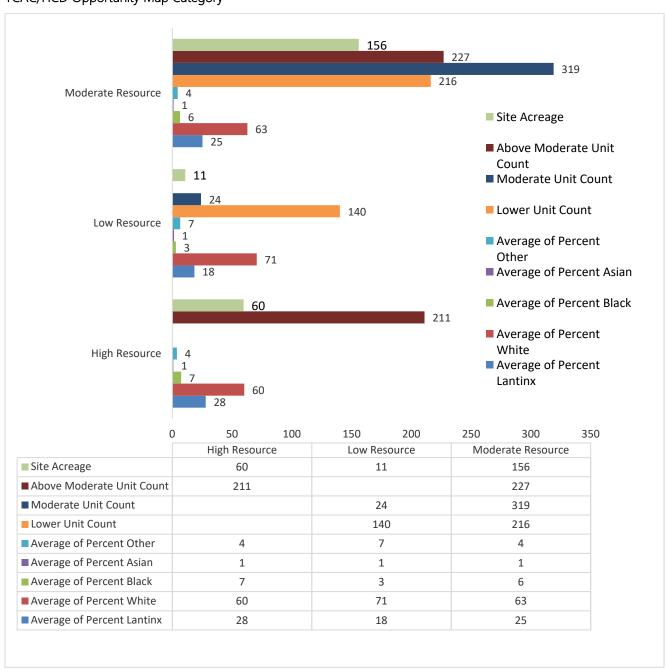
Figure HTR-18
Site Inventory by 2021 TCAC/HCD Opportunity Map

Source: ACS (2015-2019), by block group; Town of Yucca Valley 2022.



As identified in the assessment of fair housing, White (non-Hispanic) persons make up the majority of Yucca Valley's population. Chart HTR-3 demonstrates that across the 2021 TCAC/HCD Opportunity Map resource categories, the White population represents an overwhelming majority of the racial/ethnic population distribution, with Hispanic persons comprising the next largest proportion of the population. Chart HTR-3 shows the distribution of site acreage, unit count by income level, and *percent* of existing population for White, Hispanic, Asian, Black, and Other racial/ethnic groups in each resource category where sites are identified. As of 2018, areas designated as high resource have an existing population with the highest proportion of Hispanic residents (28 percent), highest proportion of Black residents (7 percent) and the lowest percent of White residents (60 percent). Conversely, areas designated as low resource have the highest concentration of White residents (71 percent) and the lowest proportion of Hispanic residents (18 percent) and Black residents (3 percent). As discussed, a White majority population has persisted in Yucca Valley since indigenous tribes were displaced in the 19<sup>th</sup> century, largely due to Yucca Valley's relatively slow growth depressed by a lack of resources, such as water and job opportunities. Yucca Valley has seen an increase in diversity since 2010 (Figures HTR-3 and HTR-4), particularly in moderate and high resource areas. With this in mind, the sites inventory supports a continued trend of growing diversity through increasing housing supply for all income levels (Figure HTR-19). In the low resource area bounded to the south by Highway 62, the east by Highway 247 and north and west by Sunnyslope Drive to Shawnee Trail, Sunland Drive to Camino del Cielo Trail, Coyote Trail to Camino del Cielo Trail, Benecia Trail to Fairway Drive, and Pinon Drive to Rockaway Avenue, where there is the highest proportion of White population, introducing additional low- and moderateincome units will allow lower-income non-White households to secure housing. Increasing housing supply in moderate and high resource areas along the Highway 62 corridor will provide housing mobility opportunities for residents of all socio-economic groups with close proximity to commercial areas, public transit, and potential job opportunities.

Chart HTR-3
Percent Racial/Ethnic Population, Unit Count, and Site Acreage by 2021
TCAC/HCD Opportunity Map Category



Source: ESRI (2018), by block group; Town of Yucca Valley 2022.



Layer2 Diversity Index 2018 (Block Group) Lower Diversity ≤55.000000 ≤70.000000 ≤85.000000 Higher Diversity Housing Opportunity Site Income Category Above Moderate Income
 Lower Moderate 247 oneertown

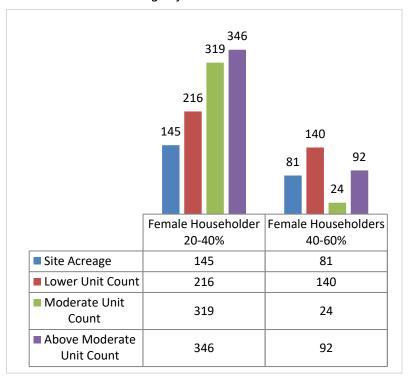
Figure HTR-19
Site Inventory Analysis by Diversity Map

Source: ESRI (2018), by block group; Town of Yucca Valley 2022.

When looking at existing concentration of female headed households with children, Highway 62 creates a north-south divide, with higher concentration of female headed households (up to 43 percent) residing in neighborhoods north of Highway 62. This includes the both the moderate resource area along the Highway 62 corridor and the totality of the Yucca Valley's low resource area bounded to the south by Highway 62, the east by Highway 247 and north and west by Sunnyslope Drive to Shawnee Trail, Sunland Drive to Camino del Cielo Trail, Coyote Trail to Camino del Cielo Trail, Benecia Trail to Fairway Drive, and Pinon Drive to Rockaway Avenue. Census tracts with a 43 percent concentration of female headed households with children correspond with a median income of \$30,594 (considered very low-income) and a poverty rate of nearly 28 percent, demonstrating a high risk for displacement for singleincome earner households. As established in the assessment of fair housing, increasing housing supply affordable to lower income households is a primary strategy to provide housing stability for female headed households with children. Importantly, the sites inventory primarily identifies lower income units in areas with the highest concentration of female headed households to address the displacement risk in low and moderate resource areas north of Highway 62 (see Chart HTR-4 and Figure HTR-20). While providing units for above moderate-income and moderate-income, lower income units account for 54 percent of the housing units anticipated on sites north of Highway 62. Lower income units may represent the majority of units anticipated north of Highway 62, but the majority of the total lower income units (60 percent) are identified in moderate resource areas located south of Highway 62. This effectively assists in reducing the concentration of female headed households north of Highway 62 while encouraging mixed-income communities and improves access to areas with higher opportunity. Similarly, while most moderate- and above moderate-income units have been identified in areas with a lower rate of female headed households, additional opportunities have been identified in areas of concentration.



Chart HTR-4 Unit Count and Site Acreage by Percent Female Headed Households



Source: ACS (2015-2019), by tract; Town of Yucca Valley 2022.

Homestead Percent of Children in Valley Female Householder, No Spouse/Partner Present Households ≤ 20% 20% - 40% 40% - 60% 60% - 80% > 80% Housing Opportunity Site Income Category Above Moderate Income Lower Moderate 247 -Alta-Loma-Dr-Morongo Valley

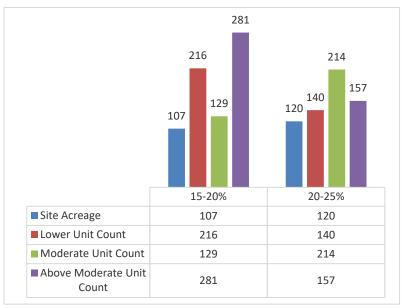
Figure HTR-20 Site Inventory Analysis by Percent Female Headed Households with Children

Source: ACS (2015-2019), by tract; Town of Yucca Valley 2022.



Chart HTR-5 reports that more site acreage falls within census tracts that have a higher proportion of the existing population with a disability (up to 24 percent). As shown in Figure 21, no one area of Yucca Valley has a concentration of residents with a disability. Southeastern Yucca Valley (bounded by Highway 62 to the north and Sage Avenue to the east) has a smaller population of persons with a disability; of a total census population of 7,470, an estimated 1,235 persons live with a disability (approximately 16 percent), In each of the census tracts where sites are identified, seniors only account for approximately 18 percent of the population with disabilities, indicating that the majority of the existing population living with a disability in Yucca Valley are adults less than 75 years. Of particular importance to persons with disabilities, the identified sites for all income levels are located within or in close proximity to the Highway 62 corridor, where residents have the most convenient access to services. While the High Desert as a whole has limited access to resources when compared to San Bernardino Valley, within Yucca Valley, the Highway 62 corridor has the most reliable access to resources and services important to persons with disabilities. The Highway 62 corridor, including areas designated as low, moderate, and high resource, has mixed commercial and residential, allowing residents with disabilities closer access to essential services such as jobs, health and social care facilities, and schools. For instance, Reach Out Morongo Basin (senior center) and the Yucca Valley library are less than a half mile from one another, equating to an approximately 10-minute walk. From Desert Arc (services for persons with disabilities, including adult day care), a person with disabilities can reach the Yucca Valley library in less than 15 minutes using one public transit line. Yucca Valley's grocery stores (including those with pharmacies) are all located along the Highway 62 corridor, and three are in the low resource area in north-central Yucca Valley (north of Highway 62 and west of Highway 247) proximate to sites designated for development affordable to lower income households. Compared to the rest of the town, the Highway 62 corridor has consistent paved roads, sidewalk, and more frequent public transit; northcentral Yucca Valley is served by MBTA's North Yucca Valley transit line, and south-central Yucca Valley is served by the South Yucca Valley transit line. By increasing the supply of affordable housing in low and moderate resource areas that coincide with existing resources for persons with disabilities, the identified sites support Yucca Valley's residents with disabilities.

Chart HTR-5 Unit Count and Site Acreage by Population with Disability



Source: ACS (2015-2019), by tract; Town of Yucca Valley 2022



Homestead Valley Percent Population with a Disability (Tract) - ACS (2015-2019) Percent of Population with a Disability < 10% 10% - 20% 20% - 30% 30% - 40% Housing Opportunity Site Income Category Above Moderate Income Lower Moderate Alta Lonna (1) Joshua Tree Morongo Valley

Figure HTR-21
Site Inventory Analysis by Population with a Disability

Source: ACS (2015-2019), by tract; Town of Yucca Valley 2022

#### Potential Effects on Access to Opportunity

The 2021 TCAC/HCD methodology compares the characteristics of census tracts to support positive educational, economic, and longterm health on a regional basis; the census tracts that comprise Yucca Valley fall within the Inland Empire Region, which includes Imperial County, Riverside County, and San Bernardino County. As a rural jurisdiction situated in the High Desert of San Bernardino County, Yucca Valley features limited access to public transit, economic attainment, and educational attainment when compared to the urbanized areas of the Inland Empire, including the San Bernardino Valley. As identified by stakeholders that serve the rural High Desert during Housing Element outreach, factors including "commuting and transportation," "lack of access to public transportation," and "lack of jobs" keep the High Desert from being an area of opportunity. The Town's small population (approximately 22,082 residents in 2020, as shown in Table HTR-1) does not provide the critical mass to necessitate a variety of options; for example, the Town only has four schools within the town boundaries, including one high school and middle school. The rural nature of the Town does allow for healthier environmental conditions, and residents in all areas of the Town benefit from low levels of pollution, which severely impacts the long-term health of San Bernardino Valley residents.

Despite a relatively small population, Yucca Valley has a significant demand for housing at all income levels, including affordable housing. While Yucca Valley receives poor scores for factors such as job proximity and economic attainment when compared to the region, within Yucca Valley, access to opportunity improves along the Highway 62 corridor, which serves as the commercial corridor, is accessed by frequent transportation, and includes essential services for persons with disabilities, seniors, and other special needs groups. As discussed, the majority of census tracts that fall within Yucca Valley score similarly for the other two domains of the opportunity map, environment and education (see Figures HTR-23 and HTR-24), suggesting economic attainment is the most important factor to improve access to opportunity for low and moderate resource areas. As Highway 62 corridor offers the best opportunity within Yucca Valley to increase job opportunities and economic mobility, the Town intends to improve access to opportunity by identifying sites for lower-, moderate-, and above moderate-income households in central Yucca Valley surrounding Highway 62.



In addition to providing housing proximate to Highway 62 corridor, the Town commits to expanding access to opportunity through implementing Programs H1-3 and H3-7, which includes the following efforts:

*Transit*: Meet with Morongo Basin Transit Authority and Omnitrans to identify unmet transit demand, particularly between the Morongo Basin and San Bernardino Valley.

Job Opportunities: Partner with the County to promote CalWorks program.

Anti-displacement: Develop a targeted program connecting lower-income households with affordable homeownership and rental opportunities.

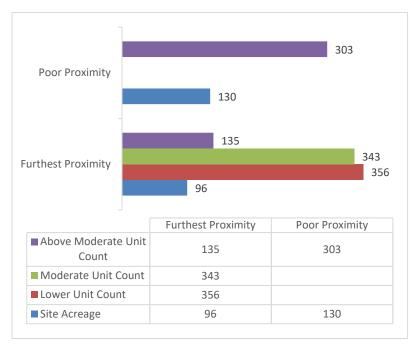
Community Engagement/Influence: Recruit residents from low resource neighborhoods in central and northwest Yucca Valley to serve on boards, committees, task forces and other local government decision-making bodies during the Town's next local election cycle. Distribute a survey assess what barriers exist to attending local Town and community meetings.

Housing Stability for Socio-economically Disadvantaged Students: Apply for resources to create housing opportunities for extremely low income (ELI) households. Coordinate with affordable and special needs housing providers to track ELI housing units produced and maintain affordability of existing housing.

As shown in Figure HTR-22 and Chart HTR-6, the sites identified to meet the Town's RHNA are located in block groups considered to have low access to job opportunities. No sites fall within block groups having better access to job centers than "Poor Proximity," with an overwhelming majority of units (834 total units) including all of the lower-income units fall within block groups with "Furthest Proximity" to job centers. When compared to regional job centers, particularly the employment opportunities in Ontario, San Bernardino, and Riverside, central Yucca Valley does not represent a strong employment center. However, when considering where to locate future housing for all income levels, and particularly lowerincome units, central Yucca Valley offers the most convenient access to jobs available within the Town. The northern and southern reaches of Yucca Valley are primarily residential, offering limited commercial uses with job opportunities. Ability to commute from southern or northern Yucca Valley to commercial areas along the Highway 62 is further limited by the lack of public transit in southern and northern Yucca Valley, likely due to the inconsistency of paved roads outside of central Yucca Valley. A described in the assessment

of fair housing, existing public transit primarily serves central Yucca Valley with regularity and reliable frequency, including service lines that provide access to neighboring cities that could provide job opportunities to residents, such as Twenty-Nine Palms.

Chart HTR-6 Unit Count and Site Acreage by Job Proximity



Source: HUD (2014-2017), by block group. Town of Yucca Valley 2022.



— Town Boundary Layer Homestead Valley Jobs Proximity Index (2014-2017) - HUD (Block Group) Jobs Proximity Index < 20 (Furthest Proximity)</p> 20 - 40 **40 - 60** 60 - 80 < 80 (Closest Proximity)</p> Housing Opportunity Site Income Category Above Moderate Income Lower Moderate Joshua Tree Morongo

Figure HTR-22 Site Inventory Analysis by Job Proximity

Source: HUD (2014-2017), by block group; Town of Yucca Valley 2022.

Town Boundary Housing Opportunity Site Income Category Above Moderate Income Lower Moderate TCAC Opportunity Areas 2021 - Education Score (Tract) Education Domain Score (by region) < .25 (Less Positive Education Outcomes) .25 - .50 .50 - .75 > .75 (More Positive Education Outcomes) 247) No Data Buena Vista Dr Yucca Valley Alta Loma Dr Joshua Tree Morongo Valley

Figure HTR-23
Site Inventory Analysis by 2021 TCAC/HCD Opportunity Map – Education

Source: TCAC/HCD 2021; Town of Yucca Valley 2022



 Town Boundary TCAC Opportunity Areas Clomestead Valley 2021 - Environmental Score (Tract) Environmental Domain Score (by region) < .25 (Less Positive Environmental Outcomes) .25 - .50 .50 - .75 .75 - 1 (More Positive Environmental Outcomes) No Data Housing Opportunity Site Income Category Above Moderate Income Lower Moderate Yucca Valley eerif curleol Morongo Valley

Figure HTR-24
Site Inventory Analysis by 2021 TCAC/HCD Opportunity Map – Environment

Source: TCAC/HCD 2021; Town of Yucca Valley 2022

Potential Effects on Disproportionate Housing

While overcrowding is not a significant issue in Yucca Valley, with less than 1 percent of owner-occupied households living in an overcrowded living situation and less than 2 percent of renteroccupied households in an overcrowded living situation (Table HTR-18), overpayment impacts both renting and homeowning households in Yucca Valley. When reviewing Figure HTR-25, Highway 62 again services as a north-south divide, with the low and moderate resource areas north of Highway 62 shows a higher concentration of renting households experiencing overpayment. The Town is actively combating this issue by identifying sites for affordable housing north Highway 62, where between 60 to 70 percent of renters experience overpayment (Chart HTR-7). This area represents a smaller site acreage (only 81 acres) than the site acreage identified in area with 30 to 40 percent of renting households experience overpayment. Importantly, 55 percent of the units planned in the area experiencing highest rates of overpayment, approximately 55 percent will be units affordable to lower income households (140 total units). Further, the 24 moderate units and 92 above moderate units anticipated on sites in this area will ease pressure on limited affordable housing stock by increasing the supply of total housing units. Increasing housing supply affordable to lower income households in low resource areas along Highway 62 is a primary anti-displacement risk strategy the Town will employ to ensure housing stability in low resource areas. As identified in the assessment of fair housing, improving housing stability through increasing housing supply for lower income households can have the additional benefits of improving student performance socioeconomically disadvantaged students and increasing diversity within Yucca Valley, particularly in low-resource areas that have a predominantly White population.

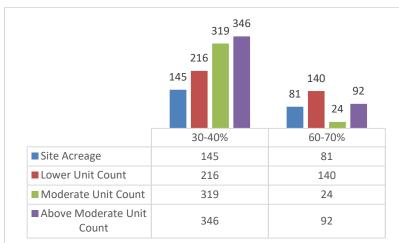
While units affordable to lower income households represent the majority of units anticipated for sites located in areas with overpayment rate between 60 to 70 percent, the incorporation of both moderate and above moderate units in these areas prevents a concentration of lower income units. As discussed with respect to income, Yucca Valley's exhibits concentrations of households based on income that largely reinforce the 2021 TCAC/HCD Opportunity Map. Introducing moderate-income units in low resource areas and above moderate- and lower-income units in moderate resource areas disrupts existing patterns to create mixed-income communities along the Highway 62 corridor. The majority of housing units for all income levels, including lower income units, are identified in areas where between 30 to 40 percent of renting households experience overpayment. These areas are designated as



moderate and high resource on the 2021 TCAC/HCD Map and therefore support the Town's housing mobility strategy to provide lower income households access to moderate and high resource areas, in addition to increasing housing supply for lower income households susceptible to displacement risk.

Yucca Valley has committed to programs to limit displacement risk to existing residents, particularly low-income residents most susceptible to displacement. Because the sites identified offer a mixture of affordability in low, moderate, and high resource areas, low income residents will continue to have housing options. Yucca Valley will additionally expand opportunities for housing affordable housing through Programs H1-3, H2-1, H2-2, H3-1, H3-3, H3-4 and H3-5 that will curtail the risk of displacement for existing residents.

Chart HTR-7 Unit Count and Site Acreage by Renter Overpayment



Source: ACS (2015-2019), by census tract; Town of Yucca Valley 2022.

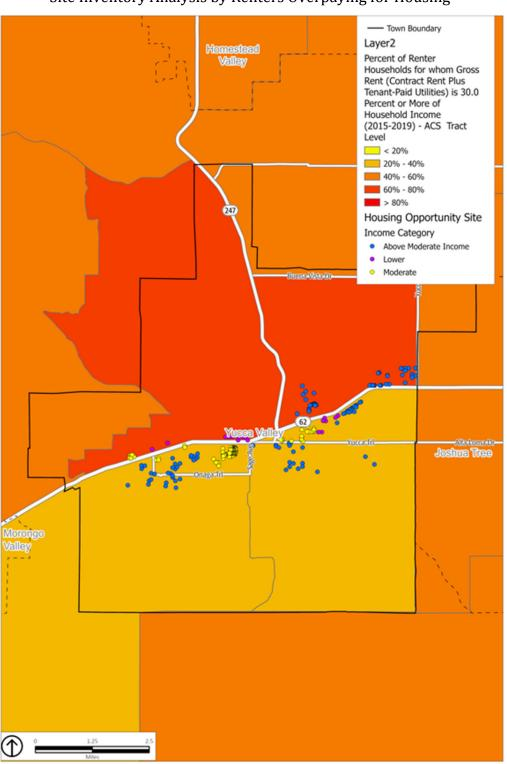


Figure HTR-25
Site Inventory Analysis by Renters Overpaying for Housing

Source: ACS (2015-2019), by census tract; Town of Yucca Valley 2022.



#### **Contributing Factors**

Through an evaluation of the Regional AI, input from Town staff, and this assessment of fair housing issues, the Town identified factors that contribute to fair housing issues in Yucca Valley, as shown in Table HTR-31.

While there are several strategies identified to address the fair housing issues, the most pressing barriers are the limited economic mobility and displacement risk, that may prevent lower-income households from securing safe and stable housing. Therefore, the Town has identified the factors that contribute to these issues as priorities in combatting fair housing issues. Facilitating place-based revitalization and anti-displacement risk strategies are the priority actions the Town will take to address existing issues of economic mobility and displacement risk in Yucca Valley.

The programs identified to support place-based revitalization and anti-displacement with the primary goal of increasing housing stability for lower income households in central Yucca Valley, include the following:

- Program H1-5: Continue to provide technical assistance to facilitate lot consolidation in the Old Town Specific Plan area and seek opportunities to streamline the approval process by meeting with developers annually to identify barriers to housing development.
  - Old Town Specific Plan falls in the Highway 62 corridor and this program supports increasing housing supply in the Highway 62 corridor.
- Program H1-8: The Town will review its Development Code to ensure compliance with AB 2162 related to allowing supportive housing. The Development Code will be reviewed to assess whether supportive housing is allowed without discretionary review in all zoning districts that allow multifamily housing or mixed-use development, including nonresidential zoning districts, as applicable.
  - Supportive housing is an important source of housing for persons vulnerable to displacement or that may have entered into homelessness. Removing barriers to develop supportive housing reduces displacement risk for vulnerable populations.

- Program H2-1: Concentrate higher density residential with a variety of unit sizes in proximity to public transit, public facilities, and commercial uses. This will create an accessible and convenient living environment for seniors, persons with disabilities, and lower income families.
  - The Highway 62 corridor offers connection to existing public transit, public facilities (including schools and the Yucca Valley library), and essential commercial uses.
     Prioritizing housing near public transit, public facilities, and commercial uses supports increasing housing supply in the Highway 62 corridor.
- Program H2-2: Encourage developers of affordable or agerestricted housing to confer with local public transportation providers to ensure adequate service to the project area as feasible.
  - The Highway 62 corridor offer connection to existing public transit, providing frequent and reliable services both within Yucca Valley and to nearby jurisdictions that offer services to lower income households and seniors, including Twenty-Nine Palms.
- Program H2-7: Continue to enforce Town Codes on property development and maintenance. Use the Code Enforcement program as the primary tool for the Town to identify and confirm dwelling units that are unsafe to occupy and initiate appropriate action to bring substandard housing units into compliance for the improvement of overall housing conditions in Yucca Valley.
  - Maintaining and/or improving housing conditions, particularly for lower income households, is important anti-displacement measure to protect lower income households from living in, or end up displaced from, substandard housing.
- Program H3-1: Continue to seek additional financial resources, including Low Income Housing Tax Credits, for the construction of deed-restricted affordable housing projects. In addition, assist qualified developers, nonprofit organizations, and agencies in the preparation of applications for county, State, and federal housing grants and loans for the construction of lower- and moderateincome housing in Yucca Valley, prioritizing opportunities in the Highway 62 corridor to facilitate place-based revitalization.



- This program supports increasing supply lower income housing units in Highway 62 corridor, including units that will remain affordable through deed restrictions.
- Program H3-3: Maintain membership in the San Bernardino County Urban County Consortium and attend regular meetings to participate in the County's efforts to obtain federal funding for affordable housing and community development, prioritizing opportunities in the Highway 62 corridor.
  - Utilizes regional housing efforts to increase housing supply in the Highway 62 corridor.
- Program H3-5: Continue to distribute San Bernardino County lower- and moderate-income rental housing, homebuyer assistance program information, and materials for developers that detail the programs available to lower and moderate income households and developers at Town Hall and on the Town's website. In addition, meet with developers annually to promote these options for affordable housing development.
  - Accessing homeownership and rental opportunities is an important strategy to mitigate displacement risk and maintain housing stability.
- Program H3-7: Ensure that the needs of extremely low-income households, including homeless youth, are specifically considered in local housing programs. The Town will coordinate with affordable and special needs housing providers to track the number of extremely low-income units produced and preserved to maintain the affordability of existing housing affordable to extremely low-income households.
  - As extremely low income households are often the most at-risk of displacement and entering homelessness, increasing stable housing opportunities for extremely low income households is an important strategy to offer housing stability for these households.
- Program H4-1: Assist, as needed, in the preservation of 165 subsidized units.
  - Preserving exiting subsidized units prevents the displacement of households should the units convert to market rate.

- Program H5-3: The fair housing program includes a number of program commitments, including specific actions that support place-based revitalization and anti-displacement efforts. The quantifiable results of the program actions include:
  - Appointing at least 3 residents from low resource neighborhoods to local boards, committees, task forces, and/or government decision making bodies.
  - Meeting with school districts within one year of Housing Element adoption to determine what, if any, outside factors impede student performance that can be alleviated, such as stable housing opportunities, childcare opportunities for working parents, and more. If such a need for such a program or specific issues are identified, the Town will pursue solutions.
  - Increase the number of qualifying households that can access homeownership opportunities utilizing the San Bernardino County homebuyer assistance program by 5 households and the number of qualifying households that can access rental opportunities by 15 households.
  - Assist 16 lower income households access rental opportunities with subsidized housing assistance.
  - Within one year of adoption, partner with San Bernardino County to promote CalWorks program to provide assistance for eligible low income families with children to meet basic needs and enter or re-enter the workforce.
  - Reviewing the Development Code to alleviate constraints on small business establishment so interested residents located in rural areas are able to secure home occupation permits.
  - Engage the County to establish opportunities to provide at least annual events where Town and County staff go to communities (such as the neighborhoods in low resource areas along Highway 62 and in northern Yucca Valley) to connect residents with resources and training.



Table HTR-31

Factors That Contribute to Fair Housing Issues

AFH Identified Fair Housing Issues	Contributing Factor	Meaningful Action
		Program H1-3 to encourage housing types that address needs of small, lower-income households (ADUs and SROs) in neighborhoods designated as high resource in south Yucca Valley
	Availability of rentals that accept Housing Choice Vouchers	Program H1-8 to review the Development Code to ensure compliance with AB 2162 related to allowing supportive housing. The Development Code will be reviewed to assess whether supportive housing is allowed without discretionary review in all zoning districts that allow multifamily housing or mixed-use development, including nonresidential zoning districts, as applicable
	Concentration of more affordable housing (multifamily, mobile home park) in low-resource area	Program H2-1 to encourage higher density residential in neighborhoods designated as high resource in south Yucca Valley
Concentration of low- income households	along Highway 62 corridor  Neighborhoods in south Yucca Valley with large lots	Program H2-2 to encourage development of affordable housing close to transit and other essential services
	bordering/within the foothills are more desirable, therefore more costly, than in central and north Yucca Valley	Program H3-4 to expand Section 8 housing assistance through meeting with property owners in neighborhoods designated as high resource in south Yucca Valley
		Program H5-3 to develop a targeted program connecting lower-income households with affordable homeownership and rental opportunities. Recruit residents from low resource neighborhoods in central and northwest Yucca Valley to serve on boards, committees, task forces and other local government decision-making bodies during the Town's next local election cycle. Distribute a survey assess what barriers exist to attending local Town and community meetings

Table HTR-31 Factors That Contribute to Fair Housing Issues

AFH Identified Fair Housing Issues	Contributing Factor	Meaningful Action
	Increase in short-term rentals throughout Yucca Valley Unaffordable cost of living, including housing costs, leading to cost-burdened residents Lack of partnerships with affordable housing developers Concentrated poverty in low resource areas	Program H1-3 to encourage housing types that address needs of small, lower-income households (ADUs and SROs) in neighborhoods designated as high resource in south Yucca Valley  Program H2-1 to encourage affordable, higher density residential in neighborhoods designated as high resource in south Yucca Valley  Programs H3-1 and H3-3 to seek funding sources for affordable housing development both in neighborhoods in high resource areas in south Yucca Valley and in moderate and low resource areas in central and northwest Yucca Valley, addressing issues of income segregation through expanding affordable housing opportunities  Program H5-3 to monitor the impacts of the growth of short-term rentals on long-term housing options. Recruit residents from low resource neighborhoods in central and northwest Yucca Valley to serve on boards, committees, task forces and other local government decision-making bodies during the Town's next local election cycle. Distribute a survey assess what barriers exist to attending local Town and community meetingsH5-3 to
		develop a targeted program connecting lower-income households with affordable homeownership and rental opportunities  Program H3-7 to apply for resources to create housing opportunities for extremely low income (ELI) households. Coordinate with affordable and special needs housing providers to track ELI housing units produced and maintain affordability of existing housing



# Table HTR-31 Factors That Contribute to Fair Housing Issues

AFH Identified Fair Housing Issues	Contributing Factor	Meaningful Action
Concentration of female-headed households	Concentration of more affordable housing (multifamily, mobile home park) in low-resource area along Highway 62 corridor  Neighborhoods in south Yucca Valley with large lots bordering/within the foothills are more desirable, therefore more costly, than in central and north Yucca Valley	Program H2-1 to encourage higher density residential in neighborhoods designated as high resource in south Yucca Valley Program H2-2 to encourage development of affordable housing close to transit and other essential services  Program H3-4 to expand Section 8 housing assistance through meeting with property owners in neighborhoods designated as high resource in south Yucca Valley  Program H3-6 to continue to distribute information about San Bernardino County programs for low income households, including low income housing and homebuyer assistance programs  Program H5-3 to develop a targeted program connecting lower-income households with affordable homeownership and rental opportunities  Program H3-7 to apply for resources to create housing opportunities for extremely low income (ELI) households. Coordinate with affordable and special needs housing providers to track ELI housing units produced and maintain affordability of existing housing
Concentration of persons with disabilities	Limited variety of housing types to meet a range of incomes  Availability of rentals that accept Housing Choice  Vouchers  Cost of rehabilitation or repair	Program H1-3 to encourage housing types that address needs of small, lower-income households (ADUs and SROs) in neighborhoods designated as high resource in south Yucca Valley  Program H2-1 to encourage higher density residential neighborhoods designated as high resource in south Yucca Valley  Program H2-2 to encourage development of affordable housing close to transit and other essential services  Program H3-6 to continue to distribute information about San Bernardino County programs for low income households, including low income housing and homebuyer assistance programs

Table HTR-31 Factors That Contribute to Fair Housing Issues

AFH Identified Fair Housing Issues	Contributing Factor	Meaningful Action				
		Program H1-7 to amend the Development Code to permit residential care facilities serving seven or more people with a Site Plan and Design Review Permit in all zones that permit residential uses of the same type				
	Lack of paved roads outside of central Yucca Valley	Program H2-2 to encourage development of affordable housing close to transit and other essential services				
Access to public transit	No direct transit between the Morongo Basin and San Bernardino Valley	Program H5-3 to Meet with Morongo Basin Transit Authority and Omnitrans to identify unmet transit demand, particularly between the Morongo Basin and San Bernardino Valley.				
Less positive economic outcomes for households in the Highway 62 corridor and in north Yucca Valley west of Highway 247	Limited access to jobs for persons without post-secondary school education attainment  Wages for employment opportunities for persons without post-secondary school education attainment have not kept pace with rising housing costs  Lower median incomes in low-resource areas in the Highway 62 corridor and in north Yucca Valley west of Highway 247  Lower home values in low-resource areas in the Highway 62 corridor and in north Yucca Valley west of Highway 247	Program H2-2 to encourage development of affordable housing close to transit and other essential services  Program H5-3 to partner with the County to promote CalWorks program.  Develop a targeted program connecting lower-income households with affordable homeownership and rental opportunities. Recruit residents from low resource neighborhoods in central and northwest Yucca Valley to serve on boards, committees, task forces and other local government decision-making bodies during the Town's next local election cycle. Distribute a survey assess what barriers exist to attending local Town and community meetings				



Table HTR-31 Factors That Contribute to Fair Housing Issues

AFH Identified Fair Housing Issues	Contributing Factor	Meaningful Action
Access to proficient schools and student performance for students experiencing homelessness and socio-economically disadvantaged students	Availability of high-ranked elementary schools to serve the low-resource area along Highway 62 corridor  Concentration of more affordable housing (multifamily, mobile home park) in low-resource area along Highway 62 corridor  Limited variety of housing types to meet a range of incomes  Availability of rentals that accept Housing Choice Vouchers	Program H1-8 to review regulations for supportive housing to comply with State law and encourage development  Program H2-1 to encourage higher density residential neighborhoods designated as high resource in south Yucca Valley Program H2-2 to encourage development of affordable housing close to transit and other essential services  Program H3-4 to expand Section 8 housing assistance through meeting with property owners in neighborhoods designated as high resource in south Yucca Valley  Program H3-7 to apply for resources to create housing opportunities for extremely low income (ELI) households. Coordinate with affordable and special needs housing providers to track ELI housing units produced and maintain affordability of existing housing

### 3 **CONSTRAINTS AND RESOURCES**

#### Nongovernmental Constraints 3.1

Nongovernmental constraints on the development of housing include market and environmental factors. Market factors such as financing, land prices, and construction costs can result in high costs that are passed on to the buyer or renter. Environmental constraints on housing include hazards and limits to infrastructure that could make development infeasible. These are constraints that the Town of Yucca Valley cannot control.

#### Availability of Financing

Interest rates are determined by national policies and economic conditions. Since 2000, the 2008 housing market recession and the COVID-19 pandemic have caused volatility and unpredictability in the lending and financial market. This affected the financial feasibility of building new homes, producing affordable housing, and securing a mortgage. Just in the last two years, interest rates for loans have decreased from over 4 percent to nearly 2 percent. Most home loans require a down payment of at least 3 percent and households with income-debt ratios above 43 percent are typically not eligible for a mortgage.

Although interest rates on mortgages are low, lending requirements are more stringent than in the early 2000s, when stated-income loans were available. For loans insured under the Federal Housing Administration, down payment requirements are a minimum of 3.5 percent, and mortgage insurance rates are required for the life of the loan if the down payment is less than 10 percent. For conventional loans, a down payment as low as 3 percent can be permitted, but most lenders offer loans for down payments ranging from 5 to 20 percent. Either way, the property requirements, debtto-income ratio and credit requirements, and available capital for a down payment affect a household's ability to purchase. This constraint reaches nationwide and is not unique to the Town of Yucca Valley.



#### Land Prices

The cost of housing development includes the price of purchasing a lot. The zoning for the site (development potential), access to the site, existing improvements, location in town, and views also affect the cost of raw land. In Yucca Valley, land costs range from \$16,000 to \$900,000 for residential lots, depending on location and size of lots, with an average cost per acre of \$57,717. Vacant lots smaller than three acres typically cost less than \$100,000. Lots larger than three acres typically cost between \$120,000 and \$500,000 based on location and the ability to subdivide the property. Large lots in the San Bernardino Mountain foothills with views of the town tend to be more expensive than homes elsewhere in town.

#### **Construction Costs**

The cost of construction primarily depends on the cost of materials and labor, which are influenced by market demand. The cost of construction will also vary based on the type of unit and quality of amenities included. The cost of labor is based on a number of factors, including housing demand, the number of contractors in the area, and the unionization of workers. The cost of labor is typically two to three times the cost of materials. In 2020, construction costs in Yucca Valley were estimated to be \$131 per square foot for a single-family home and \$123 per square foot for an apartment building.

Prefabricated, factory-built housing types offer significant decreases in material and labor costs. Manufactured homes and mobile homes are popular and affordable alternatives to traditional single-family detached housing in Yucca Valley.

#### **Environmental Constraints**

The California Environmental Quality Act requires that new development proposals are reviewed for potential impacts to the environment. The presence of biological resources, geologic or seismic hazards, and other environmental issues can affect the location of development or type of conditions imposed on certain projects to mitigate environmental impacts.

#### Wildfires

Wildfires are a regular part of the ecosystem in large sections of California, and they have occurred occasionally near Yucca Valley. Several parts of Yucca Valley lie either within or adjacent to fire hazard zones that vary in severity. Some of these areas have natural

ecosystems that allow them to adapt or recover from wildfires. Some residential neighborhoods and sites listed in the Sites Inventory are vulnerable to fire risks in Yucca Valley. The Safety Element requires mitigation measures to protect and minimize fire risk to existing homes and sites identified in the Sites Inventory. Those policies are listed below:

- Policy S 4-8: Require proposed development in Very High Fire Hazard Severity Zones to be located where fire and emergency services are available or will be constructed as part of the proposed development activities.
- Policy S 4-9: Require that conceptual landscaping plans for development in Very Fire Hazard Severity Zones identified by CAL FIRE and mapped in the Safety Element be reviewed by the Planning Department and Fire Protection District prior to the issuance of development permits. The conceptual landscaping plan of the proposed development shall, at a minimum, include:
  - Site plan, planting plan, planting palette, and irrigation plan to reduce the risk of fire hazards with consideration to site conditions, including slope, structures, and adjacencies.
  - Defensible space maintenance plan.
  - Provision of multiple points of ingress and egress to improve evacuation and emergency response access and adequate water infrastructure for water supply and fire flow, and fire equipment access.
- Policy S 4-10: Require all new development projects with land classified as Very High Fire Hazard Severity Zones (VHFHSZs; Section 51177) or within areas defined as a wildland-urban interface, to prepare a long-term comprehensive fuel reduction and management program, including provisions for multiple points of ingress and egress to improve evacuation and emergency response access and adequate water infrastructure for water supply and fire flow, and fire equipment access.
- Policy S 4-13: Require project-specific fire-prevention plans and fuel modification around homes and subdivisions in areas of VHFHSZs.



These policies will enhance public safety without significantly augmenting the cost of development. Therefore, fire hazards pose a mitigatable constraint to housing in Yucca Valley.

#### Earthquakes

Like many communities in Southern California, Yucca Valley is in an area of seismic activity. Several faults traverse the town. Development around these faults is subject to the Alquist-Priolo Act, which can require setbacks from faults when necessitated by the findings of geotechnical studies. This could also potentially necessitate additional retrofits or more limited building capacity on available parcels.

#### Flood Hazards

Flooding is an environmental concern in Yucca Valley and other desert communities, where brief but intense seasonal storms can cause flash flooding. Development in the Federal Emergency Management Agency's 100-year flood zone is subject to flood insurance requirements. The highest density zones are primarily in the urban core of the community where the most improvements to the drainage system have been implemented.

The Town collects development impact fees to develop the drainage infrastructure necessary to accommodate new growth while protecting the public from flooding hazards. The impact fees vary depending on the type of development and may pose a constraint to development.

Some residential neighborhoods and sites listed in the Sites Inventory are vulnerable to flooding in Yucca Valley. The Safety and Conservation and Open Space Elements of the General Plan provide goals and policy guidance to address local environmental issues, including protection from flooding risks. These elements are being updated concurrently with the Housing Element, and the policies listed below will minimize flooding impacts on residential development and sites in the Sites Inventory in Yucca Valley:

 Policy S 3-6: Discourage development within the 100-year floodplain. Where not feasible or existing development is within the 100-year flood zone, require development to be consistent with FEMA floodplain regulations to minimize risks associated with flood hazards.

Policy S 3-10: Locate new development and/or critical facilities and infrastructure outside of flood hazard zones, to the extent feasible. The Town of Yucca Valley shall apply a minimum level of acceptable risk and disapprove projects that cannot incorporate adequate flood mitigation to the satisfaction of the Building Official or other responsible agency.

These policies will enhance public safety without significantly augmenting the cost of development. Therefore, flooding risks pose a mitigatable constraint to housing in Yucca Valley.

#### Infrastructure Constraints

The capacity of infrastructure can constrain development potential. In the past, residential development occurred without paving roads or providing sidewalks. Infrastructure in Yucca Valley can vary by neighborhood because on- and off-site improvement requirements have changed over time. Today, development plans are coordinated with the Planning Department, Public Works Department, Hi-Desert Water District (HDWD), and Morongo Basin Transit Authority.

Some infrastructure improvements, like roads, water, and septic/sewer systems, influence the location and density of land uses. The Housing Element must identify adequate sites that will be available for residential development during the planning period. The identified sites must have appropriate supporting services and facilities, such as roads, water, and sewer, during the planning period of this Housing Element.

#### Water

Similar to other desert communities, the Town of Yucca Valley has a limited potable water supply. HDWD provides potable water services to over 24,000 people through more than 10,000 connections in Yucca Valley and a portion of the unincorporated area of San Bernardino County. HDWD water sources include groundwater from two basins, the Ames Valley Basin and the Warren Valley Basin. The Ames Valley Basin yields about 700 acre-feet of water per year, and the Warren Valley Basin provides the majority of the HDWD's water supply, about 2,500 acre-feet per year.

HDWD has limited water rights to extract water from the Warren Valley Basin and is responsible for purchasing supplemental water to offset the amount it extracts in order to prevent an overdraft. In addition, HDWD has installed recharge facilities to increase domestic supplies. The Morongo pipeline was built and financed in



part by HDWD to import Mojave Water Agency water. HDWD expects to buy supplemental water from the Mojave Water Agency, when available, to recharge the Warren Valley Basin. HDWD reports no known issues with water service and sufficient water capacity for current town residents and any anticipated growth of the area. In addition, HDWD reports no known issues with the quality or quantity of water from private wells not served by the HDWD. HDWD's practices do not pose a constraint to new housing development during the planning period.

#### Septic and Sewer

For many years, residents in Yucca Valley were served by septic systems. As a result, 287 million gallons of untreated wastewater would infiltrate a nearby aguifer each year. In 2011, the Regional Water Quality Control Board passed a resolution prohibiting discharge from septic systems in parts of Yucca Valley to protect the groundwater from further contamination. HDWD developed a plan to construct a centralized sewer system with over 75 miles of pipes to transport wastewater to a new wastewater treatment and reclamation facility, constructed to meet State standards and keep local water safe and reliable. Project construction is divided into three phases, prioritizing construction of the water reclamation facility and connections to residential uses, with project completion in January 2022. Construction of the water reclamation facility was completed in early 2020, and it began operation soon after. All of the sites identified to meet the RHNA are within this first phase of sewer system development and are now served by HDWD wastewater infrastructure. With sewer service now available for residential uses in the town, there is greater potential for new singlefamily attached and multifamily housing types during the planning period. Residential properties are charged sewer maintenance fees annually as part of property taxes in proportion to the amount of wastewater generated by the property type. HDWD monitors wastewater and groundwater quality in compliance with the State and reports no known issues with wastewater service as well as sufficient capacity for current town residents and any anticipated growth of the area.

#### Electric and Internet Service

Future housing development is anticipated in an area currently served (or immediately adjacent to areas served) by electricity and internet service, and utility providers have the planning and capacity to serve future growth in the area. There are some undeveloped areas without services, which is typical in the High Desert region, and while satellite internet is available, it is not generally fast or effective.

#### Summary of Service Capacity

Based on information provided by the HDWD, the water and sewer provider has the water and wastewater infrastructure needed to meet future demands. The continued collection of connection fees and sewer maintenance fees and current plans for infrastructure expansions will ensure that growth does not outpace HDWD's ability to serve it prior to 2029. Therefore, infrastructure does not present a constraint for future development of affordable housing prior to 2029.

There is also electricity and internet service available for sufficient sites to address the Town's RHNA.

#### 3.2 **Governmental Constraints**

Various government controls influence housing development in the town to protect public health, safety, and welfare. These controls can decrease the feasibility and affordability of building housing. Potential governmental constraints include land use regulations, building codes, on- and off-site improvements, permitting procedures, and application and development impact fees. State law requires the housing element to analyze potential constraints to the production, maintenance, and improvement of housing, including for persons of all income levels and persons with disabilities.

#### Land Use Regulations

Development in Yucca Valley is guided by the goals and policies of the General Plan and specific use and development standards in the Development Code. The General Plan establishes land use designations and density and intensity ranges throughout town. The adopted General Plan Land Use Element includes 12 residential land use designations, a mixed-use category that allows residential and commercial development, four commercial-use designations, one industrial-use designation, and the Old Town Specific Plan that allows a range of housing types. Rather than constraining development, the Old Town Specific Plan was designed as a development tool to encourage and facilitate new investment in vacant and underutilized parcels in the community core. The Specific Plan allows commercial, light industrial, and high density residential uses in a horizontal or vertical mixed-use environment. The Specific Plan allows up to 1,116 units at densities up to 40 units per acre. Table HTR-32 shows the General Plan land use categories that allow for residential uses and their characteristics.



Table HTR-32 General Plan Land Use Categories Permitting Residential Uses

General Plan Land Use Designation	Corresponding Zoning District(s)	Density Allowed in General Plan (Units per Acre)	Typical Housing Types				
Hillside Residential (HR)	R-HR	1 du/20 ac	Single-family residences				
Rural Living (RL-10 or RL-5)	R-L-10, R-L-5	1 du/10 ac, 1 du/5 ac	Single-family residences				
Rural Residential (RR-2.5, RR-1, RR-0.5)	R-L-2.5, R-L-1	1 du/2.5 ac, 1 du/ac, 2 du/ac	Single-family detached residences				
Low Density Residential (LDR)	R-S-2, RS-3.5, RS- 5	2.1 – 5.0 du/ac	Single-family detached and attached residences				
Medium Density Residential (MDR)	R-M-4, R-M-8,	5.1 – 8.0 du/ac	Single-family detached and attached residences				
Medium High Density Residential (MHDR)	R-M-10, R-M-14	8.1 – 14.0 du/ac	Single-family detached, attached, and multifamily residences including townhomes, apartments, stacked flats, and courtyard and patio homes				
Mixed Use – Town Center (MU)	C-MU	25 du/ac	High density residential land uses				
Mixed Use – Civic Center (MU)	C-MU	25 du/ac	High density residential land uses				
Commercial (C)	C-G, C-N		Special needs housing types such as single-room occupancy units, child day care, residential care, and emergency shelters				

Source: Town of Yucca Valley, Code of Ordinances, Title 9 Development Code, April 2021; General Plan, 2014.

Residential Uses and Development Standards

The Town regulates the type, location, density, and scale of residential development, primarily through the Development Code. Zoning regulations seek to protect and promote the health, safety, and general welfare of residents and to implement the policies of the General Plan. The Zoning Ordinance also preserves the character and integrity of existing neighborhoods. The Town maintains the current Development Code with zoning and development standards on the Town website. Table HTR-33 shows how various residential uses are permitted in Yucca Valley.

A comprehensive General Plan update was completed in 2014, making several land use changes to increase single-family attached and multifamily residential development opportunities. The adopted General Plan also established Medium High Density Residential and Corridor Residential Overlay designations, which have not yet been codified in the Development Code. The land use designations in the General Plan update are listed in Table HTR-32.

In addition to the General Plan land uses in Table HTR-32, the Town has an overlay designation to provide flexibility in land use designations. The Corridor Residential Overlay district allows residential infill projects in three transitional areas between commercial, mixed use, and the Old Town Specific Plan. This designation allows the Town to permit uses that differ from or are in addition to the underlying General Plan land use.

The overlay provides options to build infill housing at up to 25 dwelling units per acre between commercial nodes. In these areas with concentrated commercial and retail development, infill housing in this overlay zone allows for easy access to nearby services, employment opportunities, and transit. The overlay allows for integration of new residential housing opportunities into the existing urban form, promoting walkability and generating visual interest along the commercial corridor. This flexibility enhances development options under various market conditions, allowing infill residential development without the need for a General Plan amendment. However, a Specific Plan may be required in these areas, at the discretion of Planning Commission.

The Development Code provides more specific residential development standards that determine building height, setbacks, parking, etc. Development standards tailored to each zoning district and specific uses are permitted to protect the health, safety, and welfare of the public. Development standards improve the quality and livability of housing development in Yucca Valley.



Table HTR-34 summarizes the Town's general development standards by zone, which are also made available on the Town's website. An analysis of the development standards and whether they present a constraint to the development of housing is found below, with analyses of density, building height, yard requirements, and parking space requirements.

Table HTR-33 Residential Uses Permitted by Zone

Use	R-HR	R-L-1	R-L-2.5	R-L-5	R-L-10	R-M-4	R-M-8	R-M-10	R-M-14	R-S-2	R-S-3.5	R-S-5	C-C	C-G	C-O	C-MU	C-N	L	отіс	отми	OTCR
Single-family	Р	Р	Р	Р	Р	Р	Р	Р	Р	Р	Р	Р	Х	Х	Х	Х	Х	Х	Х	Х	Х
Townhome	Х	Х	Х	Х	х	X	Х	Х	Х	Х	Х	X	X	X	X	X	X	Х	Р	Р	Р
Multifamily (1–3 units)	Х	Х	Х	Х	х	Р	Р	Р	Р	Х	Х	Х	Х	Х	Х	Х	Х	Х	Р	Р	Р
Multifamily (4 or more units)	Х	Х	Х	Х	X	SPR	SPR	SPR	SPR	Х	Х	Х	х	Х	Х	X	Х	Х	Р	Р	Р
Manufactured homes	Р	Р	Р	Р	Р	Р	Р	Р	Р	Р	Р	Р	Х	Х	Х	Х	Х	Х	Х	Х	х
Mobile homes	Р	Р	Р	Р	Р	Р	Р	Р	Р	Р	Р	Р	X	X	X	X	X	Х	Х	X	х
Mobile home parks	CUP	Х	Х	Х	Х	Х	Х	х	Х	х											
Accessory dwelling	Р	Р	Р	Р	Р	Р	Р	Р	Р	Р	Р	Р	Х	Х	X	X	Х	Х	Х	X	x
Mixed-use development	Х	Х	Х	Х	Х	Х	Χ	Х	Х	Х	Х	Х	Х	S	Х	SPR	Х	Х	P <sup>4</sup>	Р	Р
Planned residential development	PD	Х	Х	Х	X	Х	Х	Х	Х	х											
Single-room-occupancy units	Х	Х	Х	Х	х	Х	Х	Х	Х	Х	Х	Х	х	CUP	Х	CUP	CUP	CUP	Х	Х	х
Child day care (small family)	Р	Р	Р	Р	Р	Р	Р	Р	Р	Р	Р	Р	Х	CUP	Х	SPR	SUP	Х	Х	Х	х
Child day care (large family)	SUP	Х	CUP	Х	CUP	CUP	Х	Х	Х	Х											
Child day care center	CUP	х	CUP	Х	CUP	CUP	Х	X	Х	х											
Residential care facilities (social care facility) (≤ 6 beds)	Р	Р	Р	Р	Р	Р	Р	Р	Р	Р	Р	Р	Х	CUP	Х	CUP	CUP	X	х	Х	Р
Residential care facilities (social care facility) (≥ 7 beds)	CUP	Х	CUP	X	CUP	CUP	X	Х	X	Р											
Emergency shelter	Х	Х	Х	Х	Х	Х	Х	Х	Х	Х	Х	Х	х	Х	Х	Х	Х	SUP	х	Х	х
Transitional housing	P <sup>1</sup>	X <sup>1</sup>	CUP <sup>1</sup>	X <sup>1</sup>	CUP <sup>1</sup>	CUP <sup>1</sup>	X <sup>1</sup>	P <sup>1</sup>	P <sup>1</sup>	P <sup>1</sup>											
Supportive housing	P <sup>2</sup>	X <sup>2</sup>	CUP <sup>2</sup>	X <sup>2</sup>	CUP <sup>2</sup>	CUP <sup>2</sup>	X <sup>2</sup>	P <sup>2</sup>	P <sup>2</sup>	P <sup>2</sup>											
Caretaker housing	Х	Х	Х	Х	Х	Х	Х	Х	Х	Х	Х	Х	Х	Х	Х	X	Х	Х	Х	Х	Х
Boarding house	Х	Х	Х	Х	Х	Х	Х	Х	Х	Х	Х	Х	Х	Х	Х	Х	Х	Х	х	Х	Х
Interim housing – labor camps (farmworker housing)	х	Х	Х	Х	х	х	х	Х	Х	х	х	Х	Х	Х	х	Х	Х	Х	х	Х	Х
Low barrier navigation center <sup>3</sup>	Х	Х	Х	Х	Х	Х	Х	Х	Х	Х	Х	Х	Х	Х	Х	Х	Х	Х	х	Х	х

Zoning Districts:

R-HR: Residential-Hillside Reserve

R-S-2: Residential, Single Family (2du/ac)

R-L-2.5: Rural Living (2.5 ac) R-L-1: Rural Living (1 ac) R-M-4: Residential, Multifamily (4 du/ac)

R-M-8: Residential, Multifamily (8 du/ac) R-S-3.5: Residential, Single Family (3.5 du/ac) R-L-5: Rural Living (5 ac) R-M-10: Residential, Multifamily (10 du/ac)

R-S-5: Residential, Single Family (5 du/ac)

R-L-10: Rural Living (10 ac)

R-M-14: Residential, Multifamily (14 du/ac)

Permit required:

X: Not Allowed

P: Permitted CUP: Conditional Use Permit SUP: Special Use Permit

PD: Planned Development Permit SPR: Site Plan and Design Review S: Specific Plan

1 Per § 9.48.020 (C) Transitional Housing that is provided in single-family dwellings, multi-family dwellings, multi-family dwelling units, residential care facilities, or boarding house uses under this code.

Source: Town of Yucca Valley Code of Ordinances, Title 9 Development Code, April 2021.

Per § 9.48.020 (D) Supportive Housing that is provided in single-family dwellings, multifamily dwellings, multifam

<sup>3</sup> Low Barrier Navigation Center is currently not a recognized use by the Title 9 Development Code

<sup>4</sup> Permitted for mixed-use development with residential over retail/office. Requires a Conditional Use Permit if the mixed-use development proposes uses distributed horizontally on a site.



This page intentionally left blank

Table HTR-34 **Existing Development Standards** 

Standard <sup>8</sup>	R-HR	R-L-1	R-L-2.5	R-L-5	R-L-10	R-S-2	R-S-3.5	R-S-5	R-M-8	R-M-10	R-M-14	C-C	C-G	C-O	C-MU	C-N	1
Density	1	1	1	1	1	0–2	0-3.5	0–5	0–10	0–10	0–14	Х	Х	Х	0-40	Х	Х
Minimum Lot Size <sup>1,5</sup>	20 ac	1 ac	2.5 ac	5 ac	10 ac	18,000 sf	7,200 sf	6,000 sf	18,000 sf	18,000 sf	18,000 sf	1 ac	5 ac	1 ac	1 ac	1 ac	5 ac
Lot Width	150′	150′	150′	150′	150′	60' / 150' <sup>7</sup>	60' / 150' <sup>7</sup>	60' / 150' <sup>7</sup>	100′	100′	100′	120′	120′	120′	120′	120′	60′
Lot Depth	150′	150'	150′	150′	150′	100′ / 150′ <sup>7</sup>	100' / 150' <sup>7</sup>	100' / 150' <sup>7</sup>	150′	150′	150′	120′	120′	120′	120′	120′	100′
Front Setback	75′	25'	25'	25'	25'	25'	25'	25'	20'	20'	20'	15′	15′	15'	15'	25'	15
Street Side Setback (Arterial, Collector, Local)	75′	25' 25' 15'	25' 25' 15'	25' 25' 15'	25' 25' 15'	25' 25' 15'	25' 25' 15'	25' 25' 15'	25' 25' 15'	25' 25' 15'	25' 25' 15'	15′	15′	15'	15'	25'	15
Interior Side Setback	75′	15'	15'	15'	15′	5' and 10'	5' and 10'	5' and 10'	10 <sup>2</sup>	10 <sup>2</sup>	10 <sup>2</sup>	10 <sup>3</sup>	03	10 <sup>3</sup> ′	03	10 <sup>3</sup>	03
Rear Setback	75'	15'	15'	15'	15'	15'	15'	15'	10 <sup>2</sup>	10 <sup>2</sup>	10 <sup>2</sup>	104	04	104	04	104	03
Lot Coverage	20%	25%	25%	25%	25%	40%	40%	40%	60%	60%	60%	60%	60%	60%	60%	40%	70%
Height	35′							40′		40′	40′	40′	40'	35'	75'		
Parking	Single-family requires 2 covered spaces (garage or carport)						1.5 spaces for 1 bedroom unit; 2 spaces for 2+ bedroom units. <sup>6</sup> Parking regulations required by use type pursuant to § 9.31.030 (Parking and Loading Regulations)					31.030					



This page intentionally left blank.

Table HTR-35 shows the Old Town Specific Plan land use categories that allow for residential uses and their characteristics. The Old Town Specific Plan has unique development standards, shown in Table HTR-36, that provide greater flexibility for residential development. The Specific Plan accommodates up to 1,116 units in either a vertical mixed use or standalone residential environment. The Old Town Commercial/Residential designation allows housing at densities up to 24 units per acre on 57 acres. The Old Town Highway/Commercial designation allows densities up to 30 units per acre on 57 acres. The highest densities in Yucca Valley are in the Old Town Mixed Use designation, where densities up to 40 units per acre are allowed on 29 acres. This Specific Plan represents the greatest potential for new townhomes, condominiums, and apartments in Yucca Valley.

Table HTR-35 Specific Plan Land Use Categories Permitting Residential Use

Specific Plan Land Use Category	Zoning District(s)	Density Allowed in Specific Plan (Units per Acre)	Typical Housing Types		
Old Town Industrial/ Commercial (OTIC)	ОТІС	30 du/ac	Live-work residential		
Old Town Mixed Use (OTMU)	ОТМИ	40 du/ac	High density residential		
Old Town Commercial/ Residential (OTCR)	OTCR	24 du/ac0	Medium – high density residential		

Source: Town of Yucca Valley, Old Town Specific Plan, 2007.

Table HTR-36 Old Town Specific Plan Standards

Standard Type	Standard						
Lot Area	None						
Street Frontage	50'						
Front Setback	None						
Side Setback	None						
Rear Setback	10'						
Lot Coverage	None						
Height	3 stories or 45'						

Source: Town of Yucca Valley, Old Town Specific Plan, 2007.



#### Density

The maximum density permitted, defined by number of units per acre, varies by zone. The maximum density in residential districts ranges from one unit per parcel in the R-HR and R-L-1 zones to up to 14 units per acre in the R-M-14 zone. Maximum density permitted in the Old Town Specific Plan ranges from 24 to 40 units per acre. The C-MU zone allows residential density of up to 40 units per acre in a mixed-use development with a Specific Plan. In January 2022, the Town adopted Ordinance No. 297 to reduce these permitting standards to just require a Site Plan and Design Review permit in the C-MU zone and to clarify that up to 40 units per acre is allowed in C-MU with Site Plan and Design Review. This ordinance also clarified that residential development may occur within the C-MU zone the requirement for simultaneous commercial development. Therefore, one hundred percent residential projects are allowed in the C-MU zone. Density increases in some zones occurred as part of the comprehensive General Plan Update in 2014. Higher densities are permitted in the R-M-10 and R-M-14 zoning districts and the Old Town Specific Plan districts, and commercial mixed-use (C-MU) zoning districts permit even higher density development (up to 40 du/ac), which supports the availability of land suitable for development of housing for very low-, low-, and moderate-income households.

Construction of multifamily housing at the densities permitted in multiple zones is suitable to provide housing for very low, low, and moderate income households, while additional incentives that reduce the cost of producing housing (density bonuses, reduce parking, financial subsidies, etc.) are necessary to provide multifamily housing affordable to extremely low income households and large families within the very low and low income brackets. It is unlikely that an increase in the permitted multifamily density would significantly reduce housing production costs so that additional incentives are not needed. The allowable densities for the R-M-10, R-M-14, OTIC, OTMU, OTCR, and C-MU zones in Yucca Valley are sufficient to provide land suitable for the development of affordable housing.

There is a range of built densities which vary by zoning district. The town is not accustomed to typical built densities or development, such as subdivisions or apartment complexes, due to their varied, unique built environment. Residential land is not in high demand, as evidenced by the few units developed since the previous planning period. While the most common type of development is low-density residential housing, sites may be developed from far below the maximum density allowance up to 80 percent or more of the available density. While the General Plan land use designations

prescribe minimum density requirements, the Town has not enforced these limits due to the large inventory of vacant land and the Town's noninterference approach to development. Even without these governmental constraints, housing development has remained relatively stagnant since the previous planning period.

The Town has received very few development proposals since 2008, when the last tract map was approved. Projects proposed during the 5th cycle Housing Element were primarily triplex units, which were all developed at the maximum density allowed in the residential zone. The Town has not received any requests or proposals for residential projects at below identified densities for sites in the existing Housing Element sites inventory.

#### Height

The maximum height is 35 feet in the R-HR, R-L-10, R-L-2.5, R-L-1, R-S-2, R-S-3.5, and R-S-5 zones, which would accommodate construction of a three-story building. The R-M-10 and R-M-14 zones have a maximum height of 40 feet and a density of up to 14 dwelling units per acre. The 35- and 40-foot limits are adequate for construction of a variety of residential types, including multifamily units that more frequently provide affordable housing.

#### Yard and Lot Size Requirements

The minimum lot size (in square feet) requirement decreased for residential single-family zones as part of the 2014 General Plan Update—R-S-2 decreased from 20,000 to 18,000, R-S-3.5 decreased from 10,000 to 7,200, and R-S-5 decreased from 7,200 to 6,000. This decrease in minimum lot size allows sites to be developed that were previously too small. The minimum lot size (in square feet) for multifamily residential zones increased from 10,000 to 18,000 for both multifamily zoning districts (R-M-10 and R-M-14), presenting a constraint to developing high-density housing because it excludes sites that are less than 18,000 square feet. Yucca Valley allows exceptions to the minimum lot size requirement through an approved variance or a planned development.

The residential hillside reserve (R-HR) requires significant setbacks (75 feet for the front, sides, and rear); however, these lots are at least 20 acres. The rural living zones (R-L-1, R-L-2.5, R-L-5, and R-L-10) and the residential single-family zones (R-S-2, R-S-3.5, and R-S-5) have required setbacks of 25 feet from the front and 15 feet from the rear. The side street setback depends on the type of frontage street, requiring 25 feet from an arterial road, 25 feet from a collector, and 15 feet from a local road. The interior side street is 15 feet for rural living zones.



The residential single-family zones are allowed more flexibility—one side may be 5 feet and the other side may be 10 feet. The required setbacks for the residential multifamily are 20 feet for the front and follow the same requirements for street side setbacks as the rural living and residential single-family zones. The interior side and rear setbacks increase by 10 feet per story. Assuming an interior lot, the residential single-family zones allow for 45 percent utilization of the lot. Assuming a two-story multifamily building, the multifamily zone permits a similar utilization (46 percent). The C-MU zone permits the most flexibility. The required front setback is only 15 feet, and the rear and interior side setbacks are only required when adjacent to a zone that is not commercial or industrial. Housing dense enough to develop affordable housing can be built. Therefore, the Town's existing yard requirements do not present a constraint to developing affordable housing.

#### Parking Requirements

For single-family homes, the town's dominant type of residential development, two covered parking spaces are required with either a garage or carport. Multifamily housing calls for varied parking requirements based on the number of bedrooms in each unit: 1.5 parking spaces for units containing one bedroom, and two parking spaces for unit containing two or more bedrooms, with at least one covered space per unit. The multifamily housing ratio of required spaces based on the number of bedrooms supports affordable housing development because it more accurately reflects parking utilization and can accommodate larger households residing in units with two or more bedrooms.

Parking in commercial zones, including the C-MU zoning district, is regulated by use type. Multifamily housing in the C-MU zone would have the same parking requirements as described above. Other residential uses allow more flexibility in parking standards: senior housing requires one covered parking space per unit with a carport or garage, and mobile home parking allows tandem parking to achieve two spaces per unit and a relatively low guest parking ratio (one parking space per eight units).

Accessory dwelling units (ADUs) within one mile of transit or a State or locally designated historic district, where on-street parking permits are required but not offered to the ADU occupant, or within one block of ride-share vehicles, are exempt from parking requirements. ADUs not meeting these requirements are required to have one off-street parking space in front of the ADU within the rear setback area and/or with tandem parking, unless parking is infeasible due to site constraints. The parking space and driveway, if applicable, must be connected to an adjacent paved, maintained

road, if applicable, and improved with a concrete pad or all-weather surface. If a garage or covered carport is demolished during ADU construction, replacement parking spaces must be provided on the same lot.

#### Site Plan and Design Review

Single-family and multi-family units typically are subject to ministerial review and are not subject to specific design requirements. However, multi-family development proposing four or more units in the R-M-4, R-M-8, R-M-10, and R-M-14 districts are required to undergo discretionary design review in which a developer must submit a design review application to the Town. In addition, projects undergoing major expansion or changing the existing use are subject to site plan and design review. Typically, the Town Planning Commission must review proposed projects that meet this criterion for compliance with the design review guidelines, pursuant to Chapter 9.68 of the Development Code. Noticing is not required for this review. Decisions of the Planning Commission may be appealed to the Town Council. When conducting Site Plan and Design Review, the Planning Commission must make the following required findings:

- The location, size, design, density and intensity of the proposed development is consistent with the general plan, the purpose of the land use district in which the site is located, and the development policies and standards of the
- The location, size, design and architectural design features of the proposed structures and improvements are compatible with the site's natural landform, surrounding sites, structures and streetscapes.
- proposed development produces compatible transitions in the scale, bulk, coverage, density and character of the development between adjacent land uses.
- The building site and architectural design is accomplished in an energy efficient manner.
- The materials, textures and details of the proposed construction, to the extent feasible, are compatible with the adjacent and neighboring structures.
- The development proposal does not unnecessarily block views from other buildings or from public ways, or visually dominate its surroundings with respect to mass and scale to an extent unnecessary and inappropriate to the use.



- The amount, location, and design of open space and landscaping conforms to the requirements of this development code, enhances the visual appeal and is compatible with the design and functions of the structure(s), site and surrounding area.
- The quality in architectural design is maintained in order to enhance the visual environment of the town and to protect the economic value of existing structures.
- There are existing public facilities, services, and utilities available at the appropriate levels and/or that new or expanded facilities, services and utilities shall be required to be installed at the appropriate time to serve the project as they are needed.
- Access to the site and circulation on and off site is required to be safe and convenient for pedestrians, bicyclists, equestrians and motorists.
- Traffic generated from the proposed project has been sufficiently addressed and mitigated and will not adversely impact the capacity and physical character of surrounding streets.
- Traffic improvements and/or mitigation measures have been applied or required in a manner adequate to maintain a level of service C or better on arterial roads, where applicable, and are consistent with the circulation element of the town general plan.
- There will not be significant harmful effects upon environmental quality and natural resources including endangered, threatened, rare species, their habitat, including, but not limited to, plants, fish, insects, animals, birds or reptiles.
- There are no other relevant or anticipated negative impacts of the proposed use that cannot be mitigated and reduced to a level of non-significance in conformance with CEQA, the California Environmental Quality Act.
- The impacts which could result from the proposed development, and the proposed location, size, design and operating characteristics of the proposed development, and the conditions under which it would be operated or maintained will not be detrimental to the public health, safety and welfare of the community or be materially

- injurious to properties or improvements in the vicinity or be contrary to the adopted general plan.
- The proposed development will comply with each of the applicable provisions of this code, and applicable town policies; except approved variances.

The Planning Commission may impose conditions of approval that will ensure compliance with the Development Code. Variances may also be granted to exempt applicants from strict adherence to the Development Code.

While a public hearing is required, there are no noticing requirements for Site Plan and Design Review. The process, including environmental documentation required for the California Environmental Quality Act, typically takes three months within receiving a complete application. Because design review is not an entitlement for use, the Commission does not typically deny a project for which design review is required. The Town reports that they have received three applications that require Site Plan and Design Review in the past 10 years, all of which were approved. Two of the projects solely subdivided vacant parcels and did not propose development. The third project was a Town-sponsored affordable senior housing project approved in 2011. Program H2-6 commits the Town to monitoring the status of Site Plan and Design Review applications in the C-MU, R-M-4, R-M-8, R-M-10, and R-M-14 districts for potential constraints to proposed housing developments due to the design review process. If constraints are identified during review, then the Town will take additional steps to remove those barriers to housing creation.

### Flexibility in Development Standards

The Town offers various mechanisms to provide relief from development standards typically required of all residential projects, including allowing residential uses in commercial districts and in Planned Developments (PD) and providing density bonuses for residential developments that include affordable and other types of housing per State law. A project could apply for a variance for additional relief from standards, which is approved by the Planning Commission. See the Permitting Procedures section below for further information on the Town's approach to development approval.



#### Planned Development

The planned development process is used to provide greater flexibility in the design of developments than is otherwise possible using the zoning regulations. The PD process ensures compliance with the General Plan while allowing a combination of compatible land uses as a part of a planned development. PDs can be residential, commercial, industrial, or mixed-use developments such as commercial/residential.

A detailed site plan or development plan shall be submitted with all planned development proposals. Planned development requests for mixed use projects or projects with more than 500 dwelling units may be submitted in two stages: the preliminary stage and the final stage. The Development Review Committee (DRC) reviews all applications for preliminary or final planned development plans. Following DRC review, the Planning Commission and Town Council are the review authorities for a PD permit, but a denial from the Planning Commission terminates the application before Town Council review. Approval of the permit is based on the required findings listed in Chapter 9.67.030. There were no PD Plan applications submitted during the previous housing element cycle.

### Reduced Parking Requirements

The Town provides for reduced parking requirements when the development proposes mixed occupancies for all new development or mixed-use development with a residential component, or through a variance or the PD process. The parking regulations in Section 9.33.020 of the Development Code allow multiuse projects with uses with different peak hours to reduce parking standards by up to 20 percent. Similarly, if proposing a mixed development project that consists of retail, office, and theater or hotel, or other similar combination of uses, the total parking requirement can be reduced by 20 percent.

If the requested parking deviation exceeds the 20 percent threshold or if a project is not a multiuse or mixed-use project, an applicant may request a variance, which requires approval by the Planning Commission. A variance to the parking requirements is granted when special circumstances exist on the subject property that prevent strict application of the Development Code, and the variance does not impact the welfare of occupants and/or surrounding owners. As another option, PDs allow for greater flexibility in design of development than is otherwise possible though strict application of Development Code standards, including parking requirements. PDs can reduce parking requirements in the PD Plan more than those allowed in the Development Code. RPD Plans require approval from the Town Council.

### **Density Bonus**

The Town complies with State density bonus law (Government Code Section 65915 et seg.) The Town's current density bonus ordinance allows for an increase of at least 20 percent over the maximum allowable residential density.

The Town considers awarding a density bonus when an applicant for a housing development seeks and agrees to construct a housing development (excluding any units permitted by the density bonus) that will contain at least one of the following:

- 10 percent of the total units of a housing development for lower income households.
- 5 percent of the total units of a housing development for very low income households.
- 10 percent of the total dwelling units in a common interest development for moderate income households, provided that all units in the housing development are offered to the public for purchase.
- A senior citizen housing development.

Assembly Bills 2753, 2372, 1763, 1227, and 2345 were passed in 2018, 2019, and 2020 and revised density bonus law to provide additional benefits for qualifying projects. The laws grant developers an 80 percent density bonus for projects that are completely affordable and up to a 50 percent increase in project densities for many other projects, depending on the proportion of units designated as affordable. The law also requires other benefits to be provided to affordable and senior projects, allowing the projects to be denser, taller, and/or have reduced parking requirements. In addition, the laws expand the definition of projects eligible for density bonuses to include student housing. The Town's zoning requirements have not been updated to be consistent with recent State law. Therefore, Program H3-2 proposes to update Development Code Chapter 9.47 to comply with ABs 2753, 2372, 1227, 1763, and 2345.

### Specific Plans

The specific plan process is an additional tool to facilitate housing development. A specific plan implements the general plan by creating a bridge between general plan policies and individual development proposals and includes zoning regulations. Ideally, a specific plan directs all facets of future development, including the distribution of land use, location of infrastructure, and financing mechanisms for providing the infrastructure. The Old Town Specific



Plan is the one large specific plan in the town. The land that encompasses the Old Town Specific Plan area has additional capacity for up to 1,116 units at densities up to 40 units per acre (see the Sites Inventory for detail on available sites).

The Town requires dedication and maintenance of open space as part of new residential development, including specific plans. New developments are required to provide parkland at a ratio determined by the Town Council and Planning Commission, although developers can often pay in-lieu fees rather than provide open space. In addition to the open space dedication requirement, the Town may also require that a portion of the land be dedicated for schools or other public uses.

Although the open space dedication or fee requirement and public use dedication represent a development cost, the Town mitigates the financial impact of this cost by permitting creative approaches to the use of land, through variation in the position of buildings and the appropriate mixing of land uses, activities, and housing types. The net effect is that the open space and public land dedication requirements do not significantly reduce the achievable gross density permitted by the Town.

### Zoning for a Variety of Housing Types

Jurisdictions are required to identify adequate sites to accommodate new homes of all types through appropriate zoning and development standards, including accessory dwelling units, single room occupancy units, mobile homes, residential care facilities (such as group homes), emergency shelters, and transitional housing. Table HTR-33 summarizes housing types permitted within the Town's zoning districts that allow residential development, and the following discussion examines the Town's compliance with the requirement to allow for various housing types.

### Single-Family Units in Multifamily Zones

The Town allows single-family dwellings in the multifamily zoning districts (R-M-4, R-M-8, R-M-10 and R-M-14 zones), and the Town does not have minimum density parameters that require projects to be built to the minimum density. This does not preclude the development of higher-density single-family units that may be affordable to moderate or lower income households.

### Accessory Dwelling Unit Requirements

The Development Code permits accessory dwelling units in residential districts as an opportunity for additional housing. Accessory dwelling units are permitted as an accessory use in residential zones on a shared parcel with a single-family detached

dwelling unit. State legislation requires jurisdictions to allow accessory dwelling units that meet certain standards by right in any zone that allows single-family or multifamily uses. Junior accessory dwelling units, that is, smaller units located entirely within an existing single-family primary unit, are also allowed under State law.

Accessory dwelling units are currently permitted, as shown in Table HTR-33. The Development Code does not permit more than one accessory dwelling unit per parcel, and the attached unit cannot exceed 30 percent of the primary dwelling's living area or 60 percent of the primary dwelling's living area for a detached unit. In addition, there must be at least one off-street parking space for the accessory dwelling unit. These restrictions, in addition to other development restrictions, are not in compliance with current State law, which has changed since the Town's ordinance was last updated in 2018. For this reason, Program H1-3 proposes to amend the Development Code to allow the development of accessory dwelling units in compliance with State law.

### Single Room Occupancy

Single room occupancy (SRO) units are permitted in the I, C-G, C-MU, and C-N zones through a conditional use permit. SROs can provide additional housing opportunities for special needs groups such as extremely low income individuals, persons with disabilities, and the elderly. The Town's Development Standards specify that SRO units have a minimum floor area of 150 square feet up to a maximum floor area of 350 square feet. Kitchens and bathrooms may be shared in accordance with the Development Code or may be provided within each unit. The maximum occupancy is two persons per unit. Additionally, each unit is required to contain a closet, and the facility must provide shared laundry facilities as well as a cleaning supply room on each floor. A management plan addressing the safety, management, and operation of the facility is required with submittal of a SRO development application.

### Factory Built Housing and Mobile Homes

Mobile homes are a common alternative to traditional single-family housing in the community. The Development Code permits manufactured and mobile homes by right in all residential zones with the following design controls to ensure that the homes can withstand local weather conditions: the units must be placed on a foundation, cannot be more than 10 years old at the time of being placed on that foundation, and need to have at least a 12-inch eave overhang. Mobile home parks are conditionally permitted in all residential zones and, as in all California communities, are subject to State permitting requirements.



#### Residential Housing in Commercial and Mixed-Use Zones

The Development Code permits multifamily residential uses in the C-MU zone with Site Plan and Design Review and the C-G zone with an approved Specific Plan. Development that proposes one hundred percent residential development in the C-MU zone is allowed. This provides a significant amount of additional land available for housing at densities up to 40 units per acre. In January 2022, the Town adopted an ordinance to revise permitting requirements for mixed-use development, including fully residential proposals, in the C-MU zone from a Specific Plan requirement to Site Plan and Design Review. This reduced the cost and amount of time to develop residential housing in the C-MU zone and removed the requirement for Town Council approval. Program H2-6 requires that the Town monitor Site Plan and Design Review requirements for mixed-use development proposals in the C-MU zone over time to identify constraints to project approval.

### Special Needs Housing

In addition to conventional housing, jurisdictions must also provide housing for special needs populations. These facilities include residential care facilities, transitional and supportive housing, emergency shelters, group care facilities, and agricultural employee housing. Specific zoning ordinance provisions for these uses are detailed in Table HTR-33, and a discussion of each housing type follows.

### Agricultural Employee Housing

State law asserts that employee housing for six persons or less shall be allowed in the same way residential structures are allowed in zones allowing residential uses, and that employee housing for up to 12 units or 36 beds shall be deemed an agricultural use and must be subject to the same regulations as any other agricultural use in the same zone. "No conditional use permit, zoning variance, or other zoning clearance shall be required of this employee housing that is not required of any other agricultural activity in the same zone" (Employee Housing Act, California Health and Safety Code Sections 17021. 5 and 17021.6).

The Development Code categories "farm labor camps" under interim housing, which is defined as "Shared living quarters, generally without separate kitchen and bathroom facilities for each room or unit, intended to meet short term shelter and/or other immediate needs. Interim housing includes [...] labor camps." However, the Development Code does not explicitly permit interim housing, including labor camps, in any residential zone. Therefore, agricultural employee housing (housing for six or fewer persons) is not considered a single-unit residential use nor is it permitted by

right in the districts that permit single-unit residential uses. Program H1-10 is proposed to allow housing in full compliance with the Employee Housing Act.

#### Residential Care Facilities

According to the Community Care Facilities Act in the California Health and Safety Code, residential care facilities serving six or fewer persons (including foster care) must be permitted by right similar to other residential uses. Such facilities cannot be subject to more stringent development standards, fees, or other standards than other residential uses in the same district. Residential care facilities serving seven or more individuals are subject to approval of a conditional use permit.

The R-HR, R-L-1, R-L-2.5, R-L-5, R-L-10, R-M-4, R-M-8, R-M-10, R-M-14, R-S-2, R-S-3.5, and R-S-5 zones allow residential care facilities serving six or fewer residents by right. In addition, the C-MU, C-G, and C-N zones allow residential care facilities serving six or fewer residents with a conditional use permit. The General Plan Update expanded where facilities serving more than six residents are permitted conditionally in the county. Residential care facilities serving seven or more residents are conditionally permitted in the R-HR, R-L-1, R-L-2.5, R-L-5, R-L-10, R-M-4, R-M-8, R-M-10, R-M-14, R-S-2, R-S-3.5, R-S-5, C-MU, C-G, and C-N zoning districts. As part of Program H1-7, to address new State fair housing requirements, the Town will amend the Development Code to allow residential care facilities serving seven or more persons as a residential use subject only to the restrictions that apply to other residential dwellings of the same type in the same zone.

#### **Emergency Shelters**

An emergency shelter is a facility that provides shelter not exceeding a 6-month duration within a 12-month period to homeless persons or others in need of shelter. Such accommodations may include lodging, meals, laundry facilities, bathing, and/or other basic nonmedical support services. Senate Bill 2 (Cedillo, 2007) requires jurisdictions to allow emergency shelters in at least one zone or on one site without discretionary review.

The zoning ordinance allows permanent year-round emergency shelters with a special use permit in the 'I' zoning district. In compliance with State law, the Development Code subjects emergency shelters to development standards as they apply to residential and commercial development and the following additional standards:



- 1. The maximum number of beds or persons to be served nightly is 50, and cannot exceed one per one hundred twenty five (125) square feet of floor area.
- 2. Off street parking must be provided at a rate of one space for every 4 beds and one parking space for each employee on shift.
- 3. Exterior and interior waiting and client intake areas must be provided on site to accommodate waiting clients and to prevent queuing into any public rights of way. An exterior waiting area must be physically separated and visually screened from the public right of way.
- 4. An onsite manager must be present at all times, 24 hours per day, seven days per week. The onsite manager cannot be an individual or individuals who utilize the homeless beds or services and must maintain their own residence off site.
- 5. No emergency shelter may be within 300 feet of another shelter. A minimum distance of 300 feet shall be maintained from another emergency shelter. The distance of separation shall be measured in a straight line between the property lines of each use without regard to intervening structures or objects.
- 6. The maximum length of stay for any one individual may not exceed 180 days within a rolling year.
- 7. Stays at the emergency shelter facility shall be limited to between the hours of 5:00 P.M. and 8:00 A.M.
- 8. Lighting shall be provided for all entrances, parking lots, pathways and public areas.
- 9. Security systems shall be installed prior to issuance of a certificate of occupancy. Security systems shall include an alarm system to detect unrecorded or unauthorized entry or exiting of a facility, and a camera surveillance system which shall be installed in locations to the satisfaction of the chief of police.
- 10. The shelter operator shall regularly patrol the area surrounding the shelter site during hours that the shelter is in operation to ensure that homeless persons who have been denied access are not congregating in the neighborhood.

- 11. Each shelter shall be operated by a responsible agency or organization, with experience in managing and/or providing social services.
- 12. Staff and services shall be provided to assist residents to obtain permanent shelter and provide referral information and/or services for health or mental health services, educational opportunities, job training/employment and life skills training.
- 13. There shall be at least one on site supervisor per 25 persons during the hours of operation.
- 14. Operators shall maintain a log of occupants which may be reviewed by the town at any time to assure compliance with these regulations and standards.
- 15. The outdoor areas and yards of shelters and surrounding areas shall be kept clean and free of debris and litter, and storage of personal effects shall not be allowed.

State law requires that parking standards not require more parking for emergency shelters than other similar residential or commercial uses within the same zone. Parking standards in the Industrial (I) zone, which allows emergency shelters, vary by each residential and commercial use type. The Town's requirement of one space for every 4 beds and one parking space for each employee on shift is a lower requirement than other similar uses allowed in the I district - e.g. hospitals and hotels/motels. Therefore, the Town is in compliance with State law for emergency shelter parking requirements.

The following additional standards are required in the Development Code and are not compliant with State law:

- 1. Nonoperational and unregistered vehicles shall not be kept on site. Towing shall be the responsibility of the shelter operator.
- 2. Alcohol and narcotics use and consumption are prohibited within the facility and on the property.
- 3. An operations plan shall be submitted for review and approval by the director and the chief of police prior to operation of the emergency shelter. The plan shall include minimum provisions related to on site security and safety, staff training, loitering control, client eligibility, counseling services and indoor and outdoor management of the facility.



Emergency shelters are allowed with a special use permit on over 897 acres zoned for industrial uses. There are 126 vacant parcels zoned (partially or fully) for industrial uses that total 643 acres. The parcel sizes in the I zone vary from 0.1 acres to 74 acres, and services and employment centers are in and near this zoning district, making them suitable locations for emergency shelters. Program H1-4 will require the Town to amend the Development Code to allow emergency shelters in the I zone by right and revise the operational standards for emergency shelters and update to comply with State law prior to housing element adoption.

#### Transitional and Supportive Housing

Health and Safety Code Section 50675.2 defines transitional housing as rental housing for stays of at least six months but where the units are recirculated to another program recipient after a set period. It may be designated for a homeless individual or family transitioning to permanent housing. This housing can take many structural forms, such as group housing and multifamily units, and may include supportive services to allow individuals to gain necessary life skills in support of independent living.

Supportive housing is permanent rental housing linked to a range of support services designed to enable residents to maintain stable housing and lead fuller lives. Typically, supportive housing is targeted to a certain population, as defined in Health and Safety Code Section 53260—i.e., low income person with mental disabilities, AIDS, substance abuse, or chronic health conditions or persons whose disabilities originated before the age of 18. The types of support services that can be provided include medical and mental health care, vocational and employment services, substance abuse treatment, child care, and independent living skills training. To encourage the development of more supportive housing and address increasing levels of homelessness statewide, the State Assembly passed AB 2162 in 2018, which limits the discretionary review for supportive housing projects. AB 2162 requires jurisdictions to permit the development of supportive housing by right in areas zoned for either multifamily or mixed-use development. By requiring ministerial approval in these circumstances, the development of certain supportive housing would also fall under the California Environmental Quality Act (CEQA) exemption for ministerial approval. For this reason, Program H1-8 proposes to review and, if needed, amend the Development Code to comply with AB 2162.

To comply with State law, in 2014 the Town expanded where transitional and supportive housing were permitted. As a part of the Development Code update, the Town revised Section 9.48.20 and considers transitional and supportive housing as a residential use, subject to only the restrictions that apply to other residential uses of the same type in the same zoning district. The Morongo Basin Unity Home in Yucca Valley offers transitional housing to victims of domestic violence and their families.

Most supportive housing is built and managed by nonprofit housing developers in partnership with nonprofit service providers. However, local governments must play a proactive role in ensuring support and providing necessary approvals. Supportive housing could include furnished single-room occupancy apartments; a multifamily development where tenants with disabilities live alongside other families with low incomes; a small, more service-intensive building; or scattered-site apartments. There are no supportive housing developments in Yucca Valley, but the Town works collaboratively with San Bernardino County as part of the San Bernardino County Homeless Partnership to provide to provide a more focused approach to issues of homelessness in the county.

### Regulations Affecting Housing Supply

Voluntary regulations imposed by the Town can also increase the cost of developing housing, particularly affordable rental housing. The Town has few supplemental regulations, but the following section examines potential barriers to adequate housing caused by local regulations. The Town does not have inclusionary housing regulations or any growth management regulations.

#### Short-Term Vacation Rental Regulations

The Town updated its short-term vacation rental (STVR) regulations in 2017. These regulations can be found in Chapter 9.54 of the Development Code. STVRs are permitted in the R-HR, R-L-1, R-L-2.5, R-L-5, R-L-10, R-S-2, R-S-3.5, R-S-5, and R-M-4, R-M-8, R-M-10, and R-M-14 zones and are prohibited in all other zones. These STVRs are permitted in single-family homes and duplexes, and only one STVR unit may be established on any parcel, regardless of parcel size. The property owner is required to obtain a STVR permit from the Town. For tax purposes, properties identified as STVRs must be licensed, and the property owner must apply for a transient occupancy tax (TOT) certification. This certificate requires that the property owner collect and remit TOT payments to the Town monthly in compliance with the Town's TOT ordinance. The updates to the STVR regulations are recent and balance housing needs of long-term residents with the mission of providing accommodations to visitors while



minimizing the negative secondary effects on surrounding residential properties. The Town will continue to monitor the impacts of STVRs on long-term housing options.

Constraints for Persons with Disabilities

### Zoning and Land Use

State and federal housing laws encourage an inclusive living environment, where persons from all walks of life have the opportunity to find housing suited to their needs. As discussed earlier, the Development Code allows residential care facilities serving six or fewer residents by right in all zones that allow singlefamily residences, and conditionally permits facilities serving more than seven persons in all residential zones and the C-MU, C-G, and C-N zones. The Town does not have any additional siting requirements for residential care facilities serving up to six people. Conditional use permit procedures for residential care facilities serving seven or more people require only a review that the proposed development meets minimum zoning and development standards. Program H1-7 will amend the Development Code to allow residential care facilities serving seven or more persons as a residential use subject to a Site Plan and Design Review.

The Town also has a codified reasonable accommodation process and accepts requests for reasonable accommodations from any person with a disability, their representative, or a developer or provider of housing for individuals with a disability. Refer to the Reasonable Accommodation section, below, for more information on that process.

Based on the Town's review of its regulatory practices and permit processes, neither zoning nor building code requirements nor the Town's permit processes were determined to constitute an impediment to reasonable accommodations for persons with disabilities.

Additionally, in 2014 the Town revised its definition of family to "Any group of individuals living together based on personal relationships. Family does not include larger institutional group living situations such as dormitories, fraternities, sororities, monasteries, nunneries, nor does it include such commercial group living arrangements as boarding houses, lodging houses and farm labor camps." The updated definition does not limit the size of a household unit, removing the perception of exclusivity for households greater than five persons. However, the definition should not distinguish between related and unrelated persons and therefore may serve as a constraint to persons with disabilities. Therefore, Program H5-4 will

require the Town to update the definition of family to remove potential barriers to subpopulations with special needs.

### **Building Codes and Development Standards**

The Town enforces Title 24 of the California Code of Regulations, which regulates the access and adaptability of buildings to accommodate persons with disabilities. As stated above, the Town permits existing and new homes to be retrofitted or fitted for features that provide for accessibility and independent living for persons with disabilities.

### Permitting Procedures

The Town does not require special building codes or additional levels of review to build, improve, or convert housing for persons with disabilities. Requests for modifications to ensure housing access, such as ramps up to 30 inches in height, do not require a building permit and are processed over the counter.

The Town uses a standard entitlement process to ensure that facilities are sited and operated in a manner compatible with surrounding land uses. The Development Code does not specify a unique set of performance standards for residential care facilities serving up to six people. However, for a residential care facility serving seven or more people, the facility must comply with additional standards listed in Development Code Section 9.08.090, which include 50-foot building setbacks in single-family land use districts, common outdoor recreational amenities, siting on or adjacent to a paved street, building heights compatible with surrounding development, neighborhood-compatible architectural design and building scale, access drives and parking aisles distanced from nearby residential uses (to the maximum extent feasible), and parking facilities divided into smaller areas if there are more than 10 parking spaces.

A project could apply for a variance for additional relief from the Development Code's requirements, which is approved by the Planning Commission, to achieve objectives of the Federal Fair Housing Act, the Americans with Disabilities Act, and the California Fair Employment and Housing Act by providing fair access to housing.

#### Reasonable Accommodation

Effective on January 1, 2002, Senate Bill 520 amended housing element law and Government Code Section 65008 to require localities to analyze the constraints on housing for persons with disabilities and offer reasonable accommodation. A reasonable accommodation refers to actions that a jurisdiction takes to modify



land use and zoning regulations affecting housing for people with disabilities. A reasonable modification is typically a structural change made to existing premises so that a disabled person can fully utilize the premises. The Town of Yucca Valley understands the importance of reducing barriers to adequate housing for disabled persons and adopted a reasonable accommodation ordinance in 2013. Regulations to enforce reasonable accommodation procedures were also included in old Program H5-3 of the previous Housing Element.

The Development Code allows applicants to request a specific exception or modification to the regulation, policy, or procedure for the benefit of one or more individuals with a disability. Reasonable accommodations can be requested via application. The application is reviewed by the Community Development Director using the following required findings that the requested accommodation:

- Is by or on the behalf of persons with a disability.
- Is necessary to provide equal access to housing. This would include factors such as enhanced quality of life for those with a disability, denial of equal access without the accommodation, to make residential care facilities similar in nature and economically viable, and to ensure adequate residential care facilities to meet the community need.
- Will not impose undue financial or administrative burden on the Town.
- Will not fundamentally alter the Town's zoning. This would include fundamental changes to the neighborhood character, substantial increases in traffic or insufficient parking, substantial undermining of the General Plan or Old Town Specific Plan, or creation of an institutionalized environment for residential care facilities.
- Will not result in a direct threat to the health or safety of others or the substantial physical damage of property.

Based on the Town's review of its regulatory practices and permit processes, neither zoning nor building code requirements, other development regulations, nor the Town's permits processes were determined to constitute an impediment to reasonable accommodations for persons with disabilities. Pursuant to Sections 9.74.050 and 9.74.060, the Town does not require a fee to process a request for reasonable accommodation, and notice of availability of reasonable accommodation is required and prominently displayed. As part of Program H5-2, the Town will review the reasonable

accommodation procedure findings in Section 9.74 of the Development Code for constraints and conflicts with State law. If constraints or inconsistencies with State law are identified, the Town will amend the Development Code to remove all identified constraints and to comply with State law.

The Town's adopted building codes (including the California Building Code, adopted in 2019) require that new residential construction comply with the federal Americans with Disabilities Act (ADA). Yucca Valley has the authority to enforce State accessibility laws and regulations (California Code of Regulations Title 24) when evaluating construction applications. ADA provisions include requirements for a minimum percentage of units in new development to be fully accessible to the physically disabled.

The Town of Yucca Valley does not impose any special requirements or prohibitions on the development of housing for disabled persons beyond the requirements of ADA. The Town's reasonable accommodation ordinance allows access ramps to be constructed within the front, side, or rear yard setback of any residential structure. There is no concentration restriction for residential care homes. State and federal law does not permit the Town to regulate group homes of six or fewer residents. Group homes of seven or more residents are currently permitted with approval of a Conditional Use Permit in all residential zones. Program H1-7 proposes to allow group homes of seven or more residents by right, as discussed in the Residential Care Facilities section, above.

### **Building Codes and Energy Conservation**

The Town of Yucca Valley building codes are encompassed in the locally adopted Building and Construction Code (Title 8). The Town has adopted the 2019 California Building Code. These regulations ensure that projects are constructed to minimum safety standards and that adequate water supply and sewage disposal standards are met. In the adoption of the 2019 California Building Code, the Town Council found the methods, designs, and technologies required by these codes failed to sufficiently address Yucca Valley's local climatic, geologic, and topographic conditions that pose health and safety concerns. It subsequently made the following local amendments upon adoption to address concerns related to the Santa Ana winds and other weather conditions; seismic hazards, diverse topography, and unstable slopes; limited water supply; and limited access routes:



#### Portland Cement Plaster:

- 1. Reduce allowable shear wall value to 90#/foot.
- 2. Limit ratio "h/d" to 13. Required minimum nailing will be limited to 11-inch (gage) x 1 ½ inch (length) galvanized nails with lath furred to ¼ inches. Staples and self-furring lath will not be permitted.
- Gypsum Sheeting and Wallboard (1/2 or 5/8 in. thickness):
  - 1. Reduce the maximum shear value to 30#/foot (for both blocked and unblocked shear walls), with nailing at seven inches maximum spacing.
  - 2. Limit the ratio "h/d" to 1.3. Wall frame assemblies of Portland cement plaster or gypsum wallboard will not be permitted to carry shear loads at the ground floor of a multi-story building.

### Plywood:

- 1. Reduce the allowable values for plywood shear walls to 75 percent of the shear values.
- 2. Require nominal 3-inch-thick boundary and panel edge members for all shear walls with shear values exceeding 300# per foot.
- 3. Require minimum ½ inches edge distance for nailing at the 3X boundary and panel edge members of these shear walls.
- 4. Limit the shear wall "h/d" ratio to 2:1.

#### • Hold-Down Connectors:

- 1. All bolt holes shall be 1/16 inches (maximum) oversized at the connection of hold-downs to posts (Make a note on plans for the inspector to verify).
- 2. Specify that hold-down connection bolts and nuts shall be torqued ½ turn beyond finger tight or as required by the manufacturer. The inspector shall verify by random inspection prior to covering walls.
- 3. The allowable load on the manufactured hold-downs should be 75 percent of the value listed in the research report.

### Open/Soft Story Design:

- 1. Column deflection shall be limited to 0.00SH, where "H" is the story height.
- 2. Use "K-2.1" as the buckling factor for cantilevered columns for the design of columns.

#### • Plan Requirements:

- 1. Lateral force resisting system of the structure shall be clearly shown on the plans and calculations.
- 2. Sufficient elevations and detail references for all shearwalls, frames, etc. shall be provided on the plans to clearly show all applicable conditions.
- Minimum Slab Provisions: The minimum thickness of concrete floor slabs shall be not less than 4 inches and shall have minimum 6x6x10x10 welded wire mesh reinforcement.
- Roof Covering Requirements: The roof covering on any structure regulated by this Code shall be Class "A" as classified in Section 1505.2. Exception: Repairs of and additions to existing structures which requires the replacement or addition of 25% or less of the total roof area may be made using material matching the existing roof.
- Grading Designation: Grading in excess of 2500 cubic yards shall be performed in accordance with the approved grading plan prepared by a civil engineer and shall be designated "engineered grading." Grading involving less than 2500 cubic yards shall be designated "regular grading" unless the Town Engineer determines that special conditions or unusual hazards exist, in which case grading shall conform to the requirements for engineered grading.
- Erosion Control: Erosion control shall be indicated on all grading plans and implemented based upon the best management practices in the most recent editions of Erosion and Sediment Control Field Manual, Fourth Edition, California Regional Water Quality Control Board, San Francisco Bay Region, 2002; Stormwater Best Management Practices Handbook Construction, California Stormwater Quality Association, January 2015; and Construction Site Best Management Practices (BMP) Manual, State of California, Department of Transportation.



- Soils and Foundation: The Town Engineer may require an engineering geology or geotechnical engineering report, or both, where in his opinion such reports are essential for the evaluation of the safety of the site. The engineering geology or geotechnical engineering report, or both shall contain a finding regarding the safety of the building site for the proposed structure against hazard from landslide, settlement, or slippage and a finding regarding the effect that the proposed building or grading construction will have on the geologic stability of property outside the building site. Any engineering geology report shall be prepared by a certified engineering geologist licensed by the State of California. Any geotechnical engineering report shall be prepared by a civil engineer qualified to perform this work, such as a geotechnical engineer experienced in soils mechanics. When both an engineering geology and geotechnical engineering report are required for the evaluation of the safety of the site, the two reports shall be coordinated before submission to the Town Engineer.
- Electrical Code: The Administrative Provisions governing the California Electrical Code, 2019 Edition, Annex H including violation and penalty provisions shall be as set forth in Section 14 of this Chapter.
- Plumbing Code: The Administrative provisions of the California Plumbing Code, 2019 Edition, contained in part one of that Code except Sections 101.1, 101.2 101.3 and 101.4 are hereby deleted.
- California Reference Standards Code Adopted by Reference: Except as hereinafter provided, the California Reference Standards Code, 2019 Edition, published by the International Code Council is hereby adopted by reference as the California Reference Standards Code of the Town of Yucca Valley. A copy of the California Reference Standards Code, 2019 Edition, shall be maintained in the office of the Town Clerk of the Town of Yucca Valley and shall be made available for public inspection while this Code is in force.

These amendments are minimal and do not impact housing development feasibility. The adopted building code ensures structural soundness, which is especially important due to the heightened seismic activity in Yucca Valley, and provides preventative fire safety measures, which are particular concern due to the extreme temperatures and strong winds.

Enforcement of building codes for new structures or alterations to existing structures is the responsibility of the Chief Building Official. Code enforcement is complaint-based. Enforcement of codes in other situations is carried out with the immediate emphasis on any health and safety concerns by Code Enforcement staff. Voluntary compliance is sought first, with court action against a landlord or owner as a last resort. Displacement of residents is avoided if at all possible. If a code enforcement case is filed, additional fees are required at the time of permit application.

California has always been a leader in energy conservation, and statewide regulations specifically target the reduction of energy use and greenhouse gas emissions. The State Legislature adopted the Global Warming Solutions Act of 2006 (AB 32), which created the first comprehensive, State regulatory program to reduce GHG emissions to 80 percent below 1990 levels by 2050. The California Green Building Code was developed in 2010 to require energysaving measures in building design and construction. Promoting energy conservation has become a consistent theme in California's building and community planning regulations.

Pursuant to AB 32, the California Air Resources Board (CARB) is responsible for developing the Climate Change Scoping Plan. The Scoping Plan describes strategies California will implement to reduce the state's emissions in order to achieve the emission reduction targets required by statute. CARB approved the first Scoping Plan in 2008, adopted the first update in 2014, and a second update in 2017. In its Scoping Plan, CARB acknowledges that local governments must play an essential role in achieving California's long-term GHG reduction goals because cities and counties have broad authority over many factors that will affect GHG emissions within the transportation, housing, industrial, forestry, water, agriculture, electricity, and natural gas emission sectors. GHG reduction strategies are an effective way for local governments to support the State in its GHG reduction efforts. The Scoping Plan also includes CARB-recommended GHG reductions for each emissions sector of the state's GHG inventory. CARB encourages local governments to adopt reduction targets for municipal operations emissions and community-wide emissions that parallel the State's climate protection efforts. In the 2017 Scoping Plan, CARB provided guidance for cities and counties to achieve a "no net increase" in GHG emissions, resulting in no contribution to GHG impacts, as an appropriate overall objective for new development. The Scoping Plan also provides guidance on thresholds for lead agencies preparing GHG reduction strategies, while recognizing that nonzero GHG significance thresholds may be necessary.



Senate Bill 375 builds from AB 32 and aims to reduce GHG emissions by linking transportation funding to land use planning. It requires metropolitan planning organizations to create a sustainable communities strategy (SCS) for reducing urban sprawl in their regional transportation plans. Each SCS demonstrates strategies the region will use to achieve the GHG emissions reduction targets set by CARB for 2020 and 2035. The 2020 Regional Transportation Plan/Sustainable Communities Strategy (RTP/SCS) was adopted by SCAG on September 3, 2020. This RTP/SCS provides the regional plan for transportation investments integrated with projected land use as well as funding constraints the region can reasonably expect to see through 2045.

The Town of Yucca Valley understands that energy efficiency can greatly reduce the impact of residential development and provide long-term cost savings for residents. On a regulatory level, the Town enforces the State Energy Conservation Standards in the California Code of Regulations Title 24 (which includes the California Green Building Standards Code). The standards require ceiling, wall, and concrete slab insulation; vapor barriers; weather-stripping on doors and windows; closeable doors on fireplaces; no continuously burning gas pilot lights; insulated heating and cooling ducts; water heater insulation blankets; swimming pool covers and timers; certified energy-efficient appliances; etc. All new construction in Yucca Valley must comply with Title 24. Updates to the standards are issued every three years. The most recent update took effect November 19, 2019.

### On- and Off-Site Improvements

On- and off-site improvements ensure proper vehicular and pedestrian access and utility service delivery. Typical off-site improvements for a residential subdivision in Yucca Valley include 30-foot half-width street dedication, 40-foot pavement width, and 6-inch curb and gutter where determined necessary, and a 6-foot sidewalk adjacent to the curb. Many roads in Yucca Valley are currently unpaved, making these improvements a necessary requirement.

If a residential project is subject to a discretionary review, the Town may condition the construction of other reasonable on- and off-site improvements to serve a residential project. The Town requires the on-site construction of curb, gutter, sidewalk, and parkway improvements for residential subdivisions and apartment projects. These improvements are for streets abutting and internal to the project. Section 9.30.040 of the Development Code lists required street and infrastructure improvements for these projects:

- Less than one acre, residential: Paved access to nearest paved road, paved General Plan roads shown on the Circulation Plan within or abutting the subdivision, paved internal roadways other than General Plan roads (for parcels within 500 feet of nearest paved road), curbs and gutters, sidewalks, and streetlights. Sidewalks are required both sides of the road, except sidewalks are only required on one side of the roadway for local residential and industrial roads, not including roads shown on the General Plan Circulation Plan, where the resultant parcels after subdivision are one acre or larger.
- One or more acres, residential: Paved General Plan roads shown on the circulation plan within or abutting the subdivision, and curbs, gutters, sidewalks, and streetlights on General Plan roads.

The only other off-site improvement that may be required is a traffic signal, resulting from environmental review and mitigation. These types of improvements are common for all incorporated areas in San Bernardino County. Therefore, these on- and off-site improvement standards would not make it less financially feasible to build housing in one jurisdiction over another.

The network of publicly owned facilities—such as roads, streets, water, drainage, and sewer facilities—form the internal framework of communities. The timing and pattern of installing these capital improvements, most notably a sewer system in Yucca Valley, influences where growth occurs. State law requires that capital facilities be available to future housing sites, which is why land resources to meet Yucca Valley's RHNA are all in the earliest phase of sewer system development.

### Permitting Procedures

Developmental review is a primary tool to ensure that new residential projects are compatible with surrounding land uses, that constraints have been addressed, that environmental impacts have been mitigated, and that the projects contribute to improving local quality of life. The time it takes to obtain permits from the Town can affect overall project cost and therefore impact the cost of housing and the success of development in the community.

Yucca Valley's permitting process is designed to ensure high quality development that is compatible with adjacent uses. The time administrative processes take can increase the cost of constructing new housing or rehabilitating existing units. Yucca Valley



encourages concurrent processing of multiple applications to streamline the permitting process.

Applicants are encouraged to meet with Town staff to discuss a project prior to submitting an application. This process provides the applicant with an opportunity to make changes that will ultimately save time and money by having a complete application from the start. Determination of permit classification is made prior to the application being submitted; after submittal, a completeness determination is made within a 30-day period.

Single-family residential infill uses are permitted by right in residential zones. For a typical single-family development, duplexes, and triplexes, the permitting process would require approval of a building permit which generally takes 10 business days to review and approve following a completeness determination. The reviewing body for a ministerial plan check is the Community Development Department. If there are Western Joshua Trees (WJT) on the site, a take permit must be issued by the Town for singlefamily units and accessory structures. The Town does not have authority for take permits for duplexes or triplexes. The WJT take permit adds approximately 60 business days to the process, Planning Commission action is required because the WJT a Stateprotected species. Other protected native plans are found in Yucca Valley, and the Tow's Native Plant Permit is typically issued in approximately 30 calendar days. This is consistent with permit timelines and approval requirements in other jurisdictions and does not pose a constraint to development.

Multifamily projects of four or more units are subject to a Site Plan and Design Review, which is simply a Planning Commission review of the design of the project and not a discretionary review of the use. The Planning Commission must find that project is generally consistent with findings established for Site Plan and Design Review in Section 9.68.080 (see Site Plan and Design Review). A Site Plan and Design Review, including environmental documentation required for the California Environmental Quality Act, is typically complete within three months of receiving the complete application. Conditional Use Permits and Tract Maps are processed in a similar time frame because they are reviewed by the Planning Commission instead of both the Planning Commission and Town Council. General Plan amendments and zone changes are typically processed in four to six months because of the additional requirement for Town Council approval. Yucca Valley has relatively streamlined processing procedures that save applicants time and therefore money. The Town received few residential development applications during the previous planning period, with the most recent subdivision

approved in 2008. Despite the lack of applications, the Town has not received complaints or requests for modifications to the permitting process, indicating that the application process is transparent and definitive. In 2021, a commercial project was granted planning approval and entitlement within a few weeks after a complete application was received. The permitting timeline varies by the type of development proposed and the project site, but the Town reports that the permitting process moves quickly. Typical turnaround time after receiving planning entitlements until requesting a building permit is driven by market and funding availability. Building permits are typically requested within a year after receiving planning approval.

### Application and Development Impact Fees

A variety of fees are charged by the Town to cover the cost of processing development permits and providing local services. These fees are necessary to ensure quality project review and to cover costs associated with the impacts of new housing. These costs are generally passed down to the homeowner and renter; therefore, high fees can reduce the affordability of housing. Application fees have not been updated in the Town since 2004. The Town maintains the current fee schedule on the Town website to ensure full transparency with the public. Table HTR-37 provides a breakdown of the planning application deposits by application type.



Table HTR-37
Application Deposits

Application Type	Fee		
Planning			
Site Plan Review (up to 5 ac)	\$2,910		
Site Plan Review (over 5 ac)	\$3,295		
Conditional Use Permit (up to 5 ac)	\$2,985 (deposit)		
Conditional Use Permit (over 5 ac)	\$3,335 (deposit)		
Planned Development (up to 10 ac)	\$1,395		
Planned Development (10 to 20 ac)	\$1,685		
Planned Development (over 20 ac)	\$2,010		
General Plan Amendment	\$3,145		
Zone Change	\$3,145		
Environmental Assessment	\$925 (deposit)		
Tentative Tract Map	\$3,110 +\$40/lot (base fee)		
Building	•		
Plan Check	\$437		
Building Permit	\$1,367		
Pre-site Inspection	\$43		
Other Agencies			
School	\$3.36/square feet		
Fire	\$369		
Water District (Fire Flow Test)	\$200		
Whole House Sprinkler	\$3,200		
Hi Desert Water Phase 1 assessment	\$18,160		
Sewer Hook-Up	\$3,000		
Hi Desert Water Phase 2 assessment	\$32,000		
Sewer Hook-Up	\$4,000		
Solar 2020 CA Mandated	\$17,500		
Water Meter	\$11,500		
Water Meter	5400		
Edison	\$5,000		
Gas	\$1,900		

Source: Town of Yucca Valley, July 2004.

By billing on a time-and-materials basis, the Town of Yucca Valley ensures that applicants are not over- or undercharged. A deposit is required. Most applications are processed within the deposit amount because of the efficiencies of the Town's permitting procedures and staff.

In 2011 the Town Council adopted Resolution 11-46, which established the current development impact fees. The fees were designed to offset some of the costs associated with new storm drains, streets, parks, and other public facilities and services needed to accommodate new development. However, to encourage and facilitate housing production, the Town has not implemented the ordinance to the levels intended. The Development Impact Fee is codified at a maximum rate of \$6,352 per unit for multifamily projects, and as of May 2021, only \$3,600 is charged.

School impact fees are assessed based on square footage and the district in which the home is located. Yucca Valley falls within the Morongo Basin Unified School District. Morongo Basin's school fees were last updated in 2015 and require \$3.36 per square foot for new residential construction and residential additions greater than 500 square feet. For a 1,000-square-foot single-family home, the school impact fees would equal \$3,360. For a 1,020-square-foot multifamily home, school impact fees would be \$3,427.

Development impact fees have not been updated in Yucca Valley since they were established in 2011. The Town's fees are low and are not a constraint to housing development. A breakdown of the development fees is provided in Table HTR-38.

Table HTR-38 Residential Development Fees

Fees	Single-Family <sup>2</sup>	Multifamily³ Per Unit
Planning Fees <sup>1</sup>	\$2,568	\$2,568
Building Fees	\$1,350	\$3,023
Other Agency Fees	\$3,360	\$10,282
Totals:	\$7,278	\$15,873

Source: Town of Yucca Valley, July 2011.

Includes development impact fees.

<sup>&</sup>lt;sup>2</sup> Assumes 1,000-square-foot home constructed on a parcel created prior to October 27, 2007. Assumes existing water meter, gas, sewer, and electricity hook-ups.

Assumes 1,020 square feet per unit in a triplex. Assumes existing water meter, gas, sewer, and electricity hook-ups.



Table HTR-39
Proportion of Ratio of Planning Fees to Estimated Total in Overall
Development Cost for a Typical Residential Development

Development Cost for a Typical Unit	Single Family <sup>1</sup>	Multi- Family <sup>2</sup>
Total estimated fees per unit	\$7,278	\$15,873
Typical estimated total cost of development per unit <sup>3</sup>	\$197,651	\$188,622
Estimated proportion of fee cost to overall development cost per unit	3.71%	8.55%

Source: Town of Yucca Valley, July 2012.

- 1 Cost is for a 1,000-square-foot home constructed on a parcel created prior to October 27, 2007. Assumes existing water meter, gas, electricity, and sewer hook-ups.
- <sup>2</sup> Cost is for 1,020 square feet per unit in a triplex. Assumes existing water meter, gas, electricity, and sewer hook-ups.
- In addition to hard costs of construction, cost for vacant residential land is included in these numbers and is assumed to be \$57,717 per acre based on land sales data from Redfin in April 2021. Given the wide variety in sizes of vacant land available for purchase, one acre is used to estimate land costs. The average construction cost per single-family unit is \$131,000 and per multifamily unit is \$112,000.

#### LAND INVENTORY 4

#### 4.1 Vacant Land

The Town of Yucca Valley is tasked with identifying residential sites with the potential to be developed during the 2021–2029 planning period. In accordance with State law, the sites must have the capacity to accommodate a range of housing types to meet the RHNA. The Town of Yucca Valley has a RHNA of 750 units divided into income categories as shown in Table HTR-40.

Table HTR-40

Regional Housing Needs Assessment

Income Category	Units	Percentage of Population
Very Low Income	155	20.7%
Low Income	117	15.6%
Moderate Income	145	19.3%
Above Moderate	333	44.4%
Total	750	100.0%

Source: SCAG. 2021.

The income categories reflect development types and do not equate to deed restriction or other affordability covenants. Traditionally, new units affordable to very low income and low income households are apartments, mobile homes, and accessory dwelling units. Moderate income households are typically well served by apartments, condominiums, townhomes, and small single-family detached homes. Although Yucca Valley's existing single-family detached housing stock is affordable to lower and moderate income households, the land inventory is designed to identify new development potential, which tends to be more expensive than older homes.

The land inventory must identify the capacity of each property. This land inventory assumes that single-family uses under 10 units per acre are affordable to above moderate income households. Singlefamily attached and multifamily uses between 10 and 19 units per acre are considered affordable to moderate income households. Higher density housing types at 20 units per acre and above are generally considered affordable to lower income households. However, higher density housing types at 20 units per acre and above on small lots (lots less than 0.5 acres in size) are considered affordable to moderate income households.



All of the sites in the inventory are vacant infill sites in the core of the community centered around SR-62. Developing vacant infill sites is advantageous because there are adjacent utility connections, roads, and no expenses to remove existing structures or remediate contamination from a prior use. Most of the town and all of the sites in the inventory are served by the Hi-Desert Water District, including the newly constructed wastewater treatment facility. These vacant infill sites are developable during the 2021–2029 planning period. Environmental constraints affect some of the parcels, but all parcels included are developable with the units included for that parcel in the Sites Inventory. A summary of the total development potential shown in the land inventory is provided in Table HTR-41. A detailed table of all of the sites is provided in the Sites Inventory. Maps of the sites are shown in Figures HTR-13 through -16.

Table HTR-41
Land Inventory Development Potential Summary

Zoning	Acres	Maximum Density	Lower Income Units	Moderate Income Units	Above Moderate Income Units	Total Units
R-L-1	84.7	1			74	74
R-L-2.5	0.9	2.5			2	2
R-M-8	9.9	8			68	68
R-S-2	8.0	2			14	14
R-S-5	19.0	5			80	80
R-S-5 Senior	49.8	5			200	200
R-M-10	21.4	10		216		216
C-MU	30.5	40	326	111		437
OTCR	0.6	24		11		11
OTIC	0.9	30	9			9
OTMU	0.8	40	21	5		26
Total	N/A	N/A	356	343	438	1,137
RHNA	N/A	N/A	272	145	333	750
Surplus Capacity	N/A	N/A	84	198	105	387

Source: PlaceWorks, 2021.

Based on the analysis of developable sites, the Town concluded that it could accommodated up to 1,137 additional housing units on vacant residential properties, assuming 80 percent of the maximum allowable density on residential-only and Old Town Specific Plan lots. For sites with mixed-use zoning, 50 percent of the realistic allowable density (which is 80 percent of the maximum allowable density) was analyzed for residential development. The mixed-use areas don't have a requirement for how much of a project needs to be residential versus commercial, but projects must contain both. The land use inventory and the Town's estimate of residential development potential are based on the following assumptions:

- Undeveloped properties will develop at approximately 80 percent of maximum density.
- Only properties with sufficient infrastructure (water and sewer) available are considered for affordable housing development.
- Accessory dwelling units, while permissible in residential zones, are not considered in the potential unit estimates for the vacant land inventory because the Town has not permitted a large number of ADUs to date, so ADUs have not been included to address the RHNA. However, any ADUs permitted will be counted toward the RHNA during the RHNA projection period.

The Town does not have recent development examples available to confirm the assumptions above are accurate. Therefore, the Town has reviewed development standards in the Town Code to confirm the parcels in the Sites Inventory could be developed at the realistic capacity resulting from the assumptions listed above.

The development standards vary by zone but generally regulate building height, lot coverage, setbacks, and density. The setback limits vary between 0 feet and 25 feet by zone and lot frontage type, but they are consistent with setback limits established in other jurisdictions and do not pose a constraint to development of 80 percent of a parcel. The height maximums established in the Development Code are greater than typical maximums established in similar jurisdictions, and do not pose a constraint to development of 80 percent of a parcel. The realistic development capacity for each zone in the Sites Inventory is assessed for consistency with the development assumptions as follows:



- R-L-1 and R-L-2.5: These districts allow 25 percent lot coverage, buildings up to 35 feet tall, and setbacks varying from 15 to 25 feet by lot frontage type. All sites with this zoning are designated for above-moderate income housing. For sites that assume more than one unit in realistic capacity, all of the parcels are at least 10,000 square feet in size and could accommodate two or more units with these development standards.
- R-S-2, R-S-5, and R-S-5-Senior: These districts allow 40 percent lot coverage, buildings up to 35 feet tall, and setbacks varying from five to 25 feet by lot frontage type. All sites with this zoning are designated for above-moderate income housing. For sites that have more than one unit identified in these zones, all of the parcels are large enough to accommodate the assumed capacity with these development standards.
- R-M-8 and R-M-10: These districts allow 60 percent lot coverage, buildings up to 40 feet tall, and setbacks varying from 10 to 25 feet by lot frontage type. The sites with this zoning are designated for either moderate income or above-moderate income housing. For all the sites in the Sites Inventory within these zones, the development capacity assumptions are more conservative than the Town's lot coverage, height, and setback standards, so realistic capacity assumptions of six and eight units per acre, respectively, is physically feasible.
- C-MU: This district allows 60 percent lot coverage, buildings up to 40 feet tall, and setbacks varying from 0 to 15 feet by lot frontage type. The sites with this zoning are designated for either lower-income or moderate-income housing. For all the sites in the Sites Inventory within these zones, the development capacity assumptions are more conservative than the Town's lot coverage, height, and setback standards, so a realistic capacity assumption of 16 units per acre (when only half of the realistic capacity is developed with residential uses) is physically feasible in a zone allowing up to 40 units per acre.
- OTCR/OTIC/OTMU: This district has no limit for lot coverage and allows buildings up to 45 feet tall and setbacks varying from 0 to 10 feet by lot frontage type. The sites with this zoning are designated for either lower-income or moderate-income housing. Densities range from 24 to 40 units per acre based on the zone. For all the parcels in the

Sites Inventory within these zones, the development capacity assumptions are more conservative than the Old Town Specific Plan's lot coverage, height, and setback standards, so realistic capacity assumptions ranging from 19 units per acre to 32 units per acre is physically feasible in zones allowing up to 24 units per acre or 40 units per acre.

In addition, the Town adopted Ordinance No. 297 in January 2022 to clarify that residential development can occur within the C-MU Zone without the requirement for simultaneous commercial development, allowing for 100% residential without a commercial requirement. Therefore, development in the C-MU zone with nonresidential uses is clearly allowed.

There are 12 properties in the vacant land inventory that are constrained by environmental conditions: ten sites are impacted by fire hazards and seven sites are impacted by flooding risk. The parcels with fire hazards are located within the town's interior near Highway 62, the town's main thoroughfare. Wildfire risk is a universal issue in the northwestern side of the town, and these sites are surrounded by existing residential development for various income categories. Similarly, the 100-year flood zone runs east-west through the center of Yucca Valley and affects a few sites in the Sites Inventory and existing residential development for various income categories throughout the town. Realistic development capacity on sites that are partially within a flood zone has been reduced to only develop on the portion of the site outside the flood zone. Overall, the town is located in a desert climate where flash floods are relatively common and unavoidable, so some threat of flooding cannot be entirely avoided in the town. The mitigation measures to address these wildfire and flood risks are listed in the Environmental Constraints section of this housing element and provide a costeffective strategy to ensure safe, resilient housing development on these sites.

### **Attached and Multifamily Opportunities**

The C-MU zoning district allows residential development up to 40 units per acre and is a resource for attached and multifamily housing types. Residential uses are permitted with Site Plan and Design Review in mixed-use development with residential over retail/office or with uses distributed horizontally on a site. One hundred percent residential projects are allowed in the C-MU zone. The General Plan Land Use Element policies encourage housing development in the C-MU zoning district to create vibrant, walkable districts. The land inventory conservatively assumes that only 50 percent of each site, analyzed at 80 percent of maximum density, will be developed for



residential uses. In Yucca Valley, this density could facilitate housing that is readily affordable to lower- and moderate-income households.

The R-M-8 and R-M-10 zoning districts allow housing types between 8 and 10 units per acre. Potential development types include small lot subdivisions, condominiums, townhomes, stacked flats, and apartments. Based on existing rents, development at this density will be readily affordable to moderate income households and above moderate income households. The land inventory conservatively estimates that development in the R-M-10 zoning district will help to meet the moderate income RHNA.

The land inventory conservatively assumes that the units in the C-MU will be affordable to lower and moderate income households. Any site that cannot accommodate more than one unit is assumed to be affordable to only above moderate income households.

In addition to the zoning districts, the Corridor Residential Overlay, a land use overlay area in the General Plan, provides residential development potential between 14.1 and 25 units per acre on select sites designated for Commercial development. The General Plan Land Use Element policy direction encourages housing development to revitalize underperforming areas of a commercial corridor and improve walkability between homes and stores, medical offices, and other nonresidential uses. The land use inventory conservatively assumes that this land could be developed as entirely commercial development, and these sites are excluded from the Sites Inventory.

### Old Town Specific Plan

The Old Town Specific Plan was adopted by the Town Council in 2007. The Specific Plan includes land that allows residential development, with very flexible development standards to encourage creativity in design and a variety of housing types. One of the Specific Plan's goals is to "Provide a diversity of housing opportunities that responds to a variety of local needs, incomes, densities, and promote a vibrant Old Town area."

Residential uses are allowed as standalone buildings or in mixed-use structures on 25 vacant sites, or 2.3 acres, within the Specific Plan area that are readily available for residential development. The total residential development capacity for the Specific Plan is 58 units. Maximum densities range from 24 to 40 units per acre. Old Town is planned to be the densest area of the community. These high densities accommodate housing types that are typically affordable

to lower income households. The density is intended to bring residents closer to businesses and services, encourage walking, and create a bustling "main street" atmosphere that fits with Yucca Valley's small-town character.

### Single-Family Homes

Single-family detached homes are an important resource for large families, households seeking to build equity, households that are building wealth and need high-end housing opportunities to keep them in Yucca Valley, and retirees who may desire space and privacy.

There are 84.7 acres of vacant R-L-1 (1 unit per acre) sites and 0.9 acres of vacant R-L-2.5 (2.5 units per acre) sites in the land inventory. There are also 8.0 acres of vacant R-S-2 (2 units per acre) sites, and 68.8 acres of vacant R-S-5/R-S-5-Senior (5 units per acre) sites in the land inventory. These designations allow housing between one and five units per acre. All four of these low density designations are assumed to accommodate housing that is only affordable to above moderate income households.

The land inventory provides an ample surplus of sites to meet the RHNA for all income levels. A detailed land inventory is included in the Sites Inventory.

### Addressing the RHNA

Consideration of sites suitable for development of lower-income housing is based on properties that have suitable land designations, densities, and conditions to be considered likely to develop with multifamily housing. All properties listed in Table HTR-41 as potential sites for lower-income housing have the potential to develop at densities of 20 units per acre or greater, with adequate infrastructure, and within the time frame of the Housing Element. These properties have the regulatory and physical conditions suitable for facilitating affordable housing development and have not been included in the inventories of the past two housing elements. Multiple areas of the town are likely to accommodate higher-density residential development, some of which could be affordable housing, including sites within the Old Town Specific Plan area. The 2014 General Plan Update and Development Code update rezoned land, and many of those parcels are appropriate for accommodating the lower income RHNA. Parcels that were less than 0.5 acres and 10 acres or larger were excluded from consideration for the lower income RHNA.



None of the properties in the vacant land inventory are constrained by environmental conditions or a lack of access to water and sewer service. All the properties listed in the Sites Inventory and summarized above can be served by the Hi-Desert Water District (see the Constraints section for additional details.) However, some sites may need relatively minor additional work to connect with existing lines and services. Parcels lacking sewer or water service were excluded from the list of vacant properties appropriate for affordable housing.

As shown in Table HTR-41, the town currently has an abundance of parcels suitable for housing across all-income categories. The town currently has sufficient sites to meet its RHNA numbers, shown at the town scale in Figure HTR-13 and zoomed in to depict site details in Figures HTR-13 through -16. All sites shown in the maps are served by the Hi-Desert Water District.

Figure HTR-13 Vacant Land Inventory, Town Scale

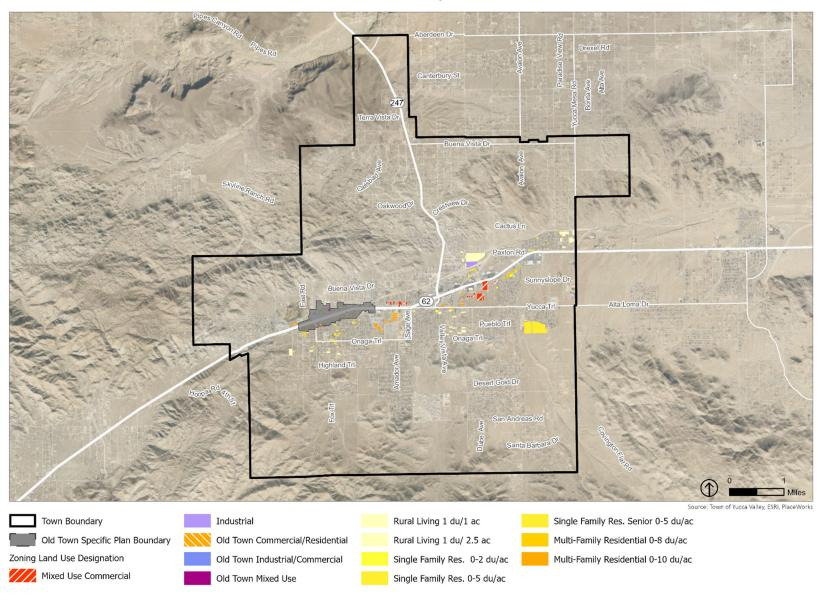




Figure HTR-14 Vacant Land Inventory, West Side Inventory Scale

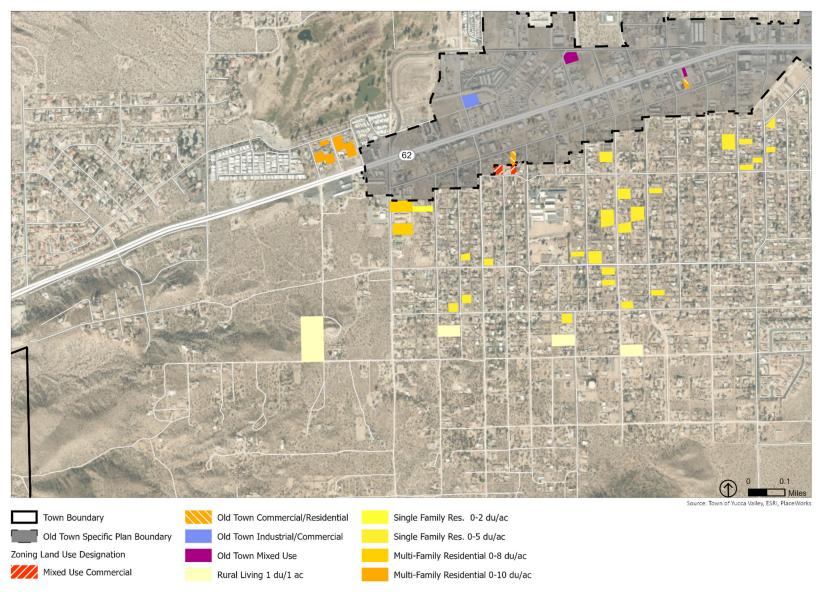


Figure HTR-15 Vacant Land Inventory, Central Inventory Scale

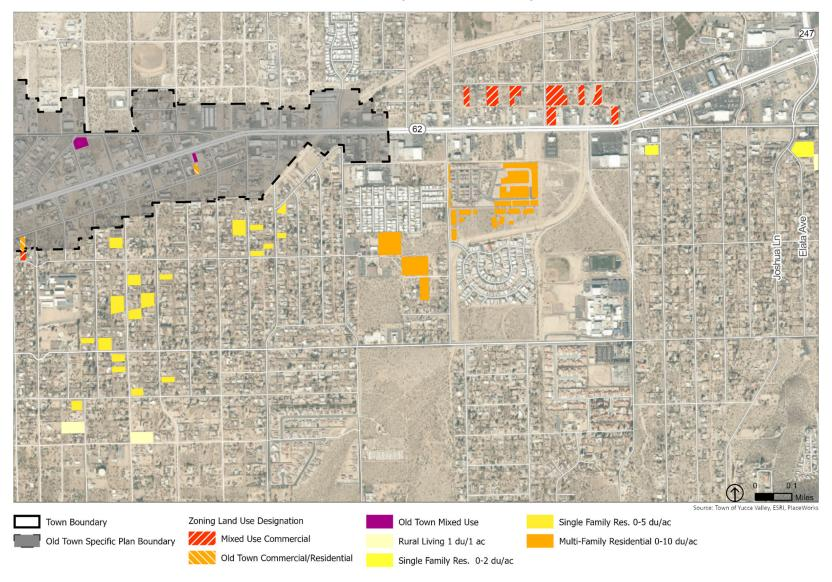
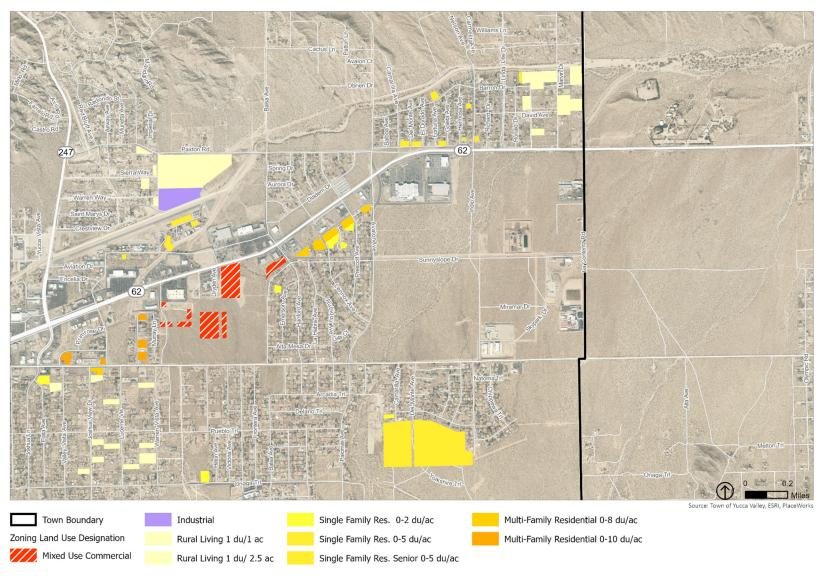




Figure HTR-16
Vacant Land Inventory, East Side Inventory Scale



#### **PREVIOUS HOUSING** 5 **ELEMENT PROGRESS**

The 2014-2021 Housing Element established a series of goals, policies, and programs to meet the RHNA and address other housing issues. The Town's most significant accomplishment in implementing the 2014-2021 Housing Element was adopting the General Plan Update and incorporating most of the implementation items into the Development Code. In addition, the Town worked diligently to address the housing needs of special needs groups. Some of the accomplishments are highlighted below:

#### All Special Needs Groups:

- Adopted new land use designations that concentrate higher density residential development opportunities in accessible areas.
- Adopted new development standards that require new housing projects to have adequate public improvements.
- Processed several lot merger applications in the Old Town Specific Plan to streamline the approval process and encourage affordable housing.
- Obtained \$1.4 million in CDBG allocation funds in part for targeted code enforcement to ensure safe, habitable housing conditions.
- Updated the Density Bonus Ordinance in 2014 to encourage affordable housing development in compliance with State law.
- Participated as a member of the San Bernardino County Urban County Consortium to obtain federal funding for affordable housing and community development.

#### **Homeless Persons:**

Adopted new land use designations and development standards that allow transitional and supportive housing by right.



- Extremely Low Income Households and Small Households:
  - Adopted new land use designations and development standards that encourage housing types to address small, lower income households.

The adopted Housing Element set five goals:

- High quality housing with a variety of development types, sizes, and affordability levels to accommodate the diverse lifestyle and life stage needs of current and future residents.
- Stable, sustainable neighborhoods served by parks, infrastructure, and other public services and amenities.
- Affordable housing opportunities for extremely low, very low-, low-, and moderate-income households.
- Ensured longevity and quality of the affordable housing stock.
- Equal housing opportunities for all Yucca Valley residents.

Table HTR-42 describes the progress made toward implementing policies and programs designed to meet these goals.

Table HTR-42 2014–2021 Housing Element Progress

Housing Program	Progress	Continue/Modify/Delete			
Program H1-1  Maintain an inventory of all vacant land suitable for residential development to ensure adequate capacity to meet the Regional Housing Needs Assessment.	The Town included an inventory for all vacant land suitable for residential development in the Housing Technical Report of the General Plan. The Town will continue to include an inventory in its Housing Element when it is updated and will monitor and maintain sufficient sites to address the RHNA per State law.	Delete.			
Timing: Annually	Samuelle state to address the family per state term				
Program H1-2 Adopt the Corridor Residential Overlay, Mixed Use-Town Center, and Mixed Use-Civic Center land use designations in the General Plan and development standards in the Development Code to encourage and facilitate housing types up to 25 dwelling units per acre.	These land use designations and development standards were adopted in 2014 as part of the General Plan update. The Corridor Residential Overlay has not been codified.	Amend and continue.			
Timing: In progress as part of General Plan and Development Code updates; adopt in FY 2013/2014					
Program H1-3  Monitor building capacity of all sites within specific plans listed in the Land Inventory to help ensure that adequate lower income capacity is maintained throughout the planning period.	No permits were issued during the planning period in the Old Town Specific Plan area. Therefore, the building capacity has not changed.	Continue.			
Timing: Annually					
Program H1-4 Encourage housing types that address the housing needs of small, lower income households by continuing to permit second units by right in single-family detached residential-only zones and single room occupancy units through a conditional use permit in the Industrial zone.	Regulations to enforce this program were adopted in 2014 as part of the Development Code update. Regulations for ADUs were subsequently updated in 2018 to reflect changes to State law. The Town has not updated the ADU regulations since 2018 to reflect more recent State law changes but is implementing State law directly from State regulations.	Amend to reflect accomplishments and continue.			
Timing: Ongoing					
Program H1-5 Continue to allow emergency shelters by right, with approval of a Special Use Permit, in the Industrial zone. Transitional and supportive housing shall be subject to only those restrictions that apply to other residential uses in the same	Regulations to address State law regarding transitional and supportive housing were adopted in 2014 as part of the Development Code update. Emergency shelters continue to be allowed by right in Industrial zones with a ministerial Special Use Permit.	Amend to reflect accomplishments, compliance with current State law and continue.			



#### Table HTR-42

2014–2021 Housing Element Progress

Housing Program	Progress	Continue/Modify/Delete
zone. This is in accordance with Government Code Section 65583(a)(7).		
Timing: Ongoing		
Program H1-6 Provide technical assistance to facilitate lot consolidation in the Old Town Specific Plan area and seek opportunities to streamline the approval process.	Seven applications for lot mergers were submitted between 2015 and 2018 for the Old Town Specific Plan Area.	Continue.
Timing: Ongoing		
Program H1-7 Encourage applicants of new multifamily and single-family attached projects to include units with two or more bedrooms to accommodate the housing needs of Yucca Valley families. Raise awareness of this need through preapplication meetings and through the Town's website.	No applications for multifamily or single-family attached projects were submitted during the planning period.	Continue.
Timing: Update the website by June 2014		
<b>Program H1-8</b> Require multifamily projects with 16 or more units to provide an on-site property manager, per Government Code Section 65582.2.	No applications for multifamily projects were submitted during the planning period. Therefore, the requirement for an on-site property manager has not been exercised. This program will not be proposed to continue in the updated Housing Element. Other programs will	Delete.
Timing: Ongoing	address multifamily housing.	
Program H2-1 Concentrate higher density residential development opportunities in proximity to public transit, public facilities, the first phase of wastewater service, and commercial uses. This will create an accessible and convenient living environment for seniors, persons with disabilities, and lower income families.	Regulations to enforce this program were adopted in 2014 as part of the General Plan update and the Development Code update. These regulations have not been codified.	Amend to reflect accomplishments and continue.
Timing: In progress as part of General Plan and Development Code updates; adopt in FY 2013/2014		

Table HTR-42 2014–2021 Housing Element Progress

Housing Program	Progress	Continue/Modify/Delete
Program H2-2 Encourage developers of affordable or age-restricted housing to confer with local public transportation providers to ensure adequate service to the project area as feasible.	No applications for affordable or age-restricted projects were submitted during the planning period. Therefore, the Town has not had the opportunity to encourage affordable housing developers to confer with local public transportation providers.	Continue.
Timing: Ongoing, consultation typically occurs in the preapplication meeting		
Program H2-3 Update the Development Code to require that new housing projects, including affordable and age-restricted projects, have adequate public improvements, including infrastructure and paved streets and sidewalks.	Regulations to enforce this program were adopted in 2014 as part of the Development Code update.	Delete.
Timing: In progress as part of the Development Code update; adopt in FY 2013/2014		
Program H2-4 Provide local water and wastewater service providers with a copy of the Housing Element to inform them of local housing goals. Water and wastewater service for affordable housing projects is a priority, per Government Code Section 95589.7.	The Housing Element was provided to the Hi-Desert Water District upon adoption in 2014. The Town will take this action again when the new Housing Element is adopted.	Continue.
Timing: Upon Housing Element adoption		
Program H2-5 Encourage the use of LEED design principles and other energy efficiency programs to lower energy costs for residents in the long term. Applicants shall be encouraged to use LEED principles in their designs during the preapplication meeting and application review process.	No applications for subdivisions were submitted during the planning period. Therefore, the Town has not had the opportunity to encourage the use of LEED design principles or other energy efficiency programs.	Continue.
Timing: On a project-by-project basis, consider codifying opportunities for LEED design in the Development Code update		



#### Table HTR-42

2014–2021 Housing Element Progress

Housing Program	Progress	Continue/Modify/Delete			
Program H2-6 Maintain a Planned Residential Development (PRD) permit ordinance which allows flexibility in development standards to encourage housing construction while preserving natural resources.	Regulations to enforce this program were adopted in 2014 as part of the Development Code update.	Continue.			
Timing: Ongoing					
Program H2-7 Continue to enforce Town Codes on property development and maintenance. Use the Code Enforcement program as the primary tool for bringing substandard housing units into compliance and for improving overall housing conditions in Yucca Valley.	The Code Compliance Division continues to monitor substandard housing within town limits.	Continue.			
Timing: Ongoing					
<b>Program H2-8</b> Encourage the formation of neighborhood watch programs to promote safety in residential areas.	The Town continues to support the expansion of Neighborhood Watch programs. This will not be continued as a Housing Element program.	Delete.			
Timing: Ongoing					
Program H3-1 Continue to seek additional financial resources, including Low Income Housing Tax Credits, for the construction of select deed-restricted affordable housing projects.	No applications were submitted during the planning period for affordable housing projects.	Combine with Program H3-5 and continue.			
Timing: Ongoing					
Program H3-2 Continue to update the Density Bonus Ordinance (when amended by the state) to incentivize affordable housing.	Regulations to enforce this program were adopted in 2014 as part of the Development Code update. The Town has not updated the Density Bonus Ordinance since 2014 to comply with more recent updates to State law.	Amend and continue to reflect more recent changes to State law.			
Timing: Ongoing	updates to State law.				

Table HTR-42 2014–2021 Housing Element Progress

Progress	Continue/Modify/Delete
The Town continues to be a member of the San Bernardino County Urban County Consortium. Since 2014, the Town has used \$1.4 million in CDBG allocation funds for targeted code enforcement and community development, including Community Center improvements.	Continue.
Information on Section 8 voucher availability is available to the public on the Town's website and at Town Hall. The Housing Authority of the County of San Bernardino receives an annual allocation of funding that provides the rental assistance payments for nearly 10,000 families in the county. Of those, 65 families have chosen to rent homes in Yucca Valley.	Continue.
No applications were submitted during the planning period for low or moderate income projects. Therefore, the Town has not had the opportunity to assist developers, nonprofit organizations, and agencies in the preparation of grant or loan applications for affordable housing.	Combine with Program H3-1 and continue.
	C 1: ''I D 114.2 1
at Town Hall.	Combine with Program H4-2 and continue.
	The Town continues to be a member of the San Bernardino County Urban County Consortium. Since 2014, the Town has used \$1.4 million in CDBG allocation funds for targeted code enforcement and community development, including Community Center improvements.  Information on Section 8 voucher availability is available to the public on the Town's website and at Town Hall. The Housing Authority of the County of San Bernardino receives an annual allocation of funding that provides the rental assistance payments for nearly 10,000 families in the county. Of those, 65 families have chosen to rent homes in Yucca Valley.  No applications were submitted during the planning period for low or moderate income projects. Therefore, the Town has not had the opportunity to assist developers, nonprofit organizations, and agencies in the preparation of grant or loan applications for affordable housing.



Table HTR-42 2014–2021 Housing Element Progress

Housing Program	Progress	Continue/Modify/Delete				
Program H4-1 Facilitate the preservation of any deed-restricted affordable housing units by notifying the San Bernardino County Housing Authority and other qualified entities. The Town will be responsible for monitoring at-risk projects on an ongoing basis and will provide relevant information to tenants and the community as needed.	There are no at-risk, deed-restricted affordable housing units within the town limits. The Town will continue to monitor for at-risk units in compliance with State law throughout the upcoming Housing Element planning period.	Amend to comply with current State law and continue.				
Program H4-2 Continue to distribute the County of San Bernardino's materials for developers and low income households which detail the programs available to both parties for assistance in the development and rehabilitation of low income housing. Materials will be available at Town Hall and online.	This information is available to the public on the Town's website and at Town Hall.	Combine with Program H3-6 and continue.				
Timing: Ongoing						
Program H4-3 Continue to regulate the conversion of mobile home parks to permanent housing by ordinance to ensure that an appropriate relocation plan for park residents is developed and implemented.	No applications were submitted during the planning period for the conversion of mobile home parks. Therefore, the Town has not had the opportunity to regulate the conversion of mobile home parks to permanent housing.	Continue.				
Timing: Ongoing						
Program H4-4 Seek new funding sources to continue the Home Rehabilitation Program to enable lower income and senior households to maintain and rehabilitate their homes. Once funding has been secured, the program shall be advertised on the Town's website and at Town Hall, the Community Center, the Library, and local churches and social service agencies.	The Town continues to monitor new funding sources for housing projects. The Town continues to encourage home rehabilitation by partnering with the County to operate the Home Rehabilitation Program.	Delete because Program H4-2 will continue the coordination with the County as part of Program H3-6.				
Timing: Ongoing; program was previously funded through the Redevelopment Agency						

Table HTR-42 2014–2021 Housing Element Progress

Housing Program	Progress	Continue/Modify/Delete
Program H5-1 Refer local fair housing complaints to the Inland Fair Housing Mediation Board, which provides landlord and tenant conflict resolution and other fair housing services.	The Town continues to refer any housing complaints to the Inland Fair Housing Mediation Board through the Code Compliance Division.	Combine with Program H5-2 and HF-4 and continue. Also amend to address Assembly Bill 686 related to fair housing.
Timing: Ongoing		
Program H5-2 Continue to distribute fair housing information from the San Bernardino Housing Authority, Inland Fair Housing Mediation Board, San Bernardino County Community Housing Resource Board, or other appropriate agency, at Town Hall, other public facilities, religious institutions, and on the Town's website.	This information is available to the public on the Town's website and at Town Hall. The Town has not distributed fair housing information at other public facilities or religious institutions during the planning period.	Combine with Program H5-1 and H5-4 and continue. Also amend to address Assembly Bill 686 related to fair housing.
Timing: Ongoing		
Program H5-3 Continue reasonable accommodation procedures to accommodate modifications to, land use, zoning, and permitting processes to provide more housing options for people with disabilities.	Regulations to enforce this program were adopted in 2014 as part of the Development Code update.	Continue.
Timing: Ongoing		
Program H5-4 Continue to enforce the Fair Housing Act, which sets forth accessibility standards for multifamily projects with four or more units.  Timing: Ongoing	The Town continues to enforce the Fair Housing Act through Building Division requirements.	Combine with Program H5-1 and H5-2 and continue. Also amend to address Assembly Bill 686 related to fair housing.



This page intentionally left blank.



						,	VACANT SI	TES THAT A	LLOW RESIDE	NTIAL DEVELO	PMENT							
Address/Intersection	Zip Code	APN	General Plan Land Use	Zoning	Minimum Density Allowed (units/acre)	Maximum Density Allowed (units/acre)	Parcel Size (Acres)	Maximum Units Allowed	Existing Use/Vacancy	Infrastructure	Ownership	Repeat Site?	Site Status <sup>1</sup>	Lower Income Capacity	Moderate Income Capacity	Above Moderate Capacity	Total Capacity	Environmental Constraints
0 CAMARILLA AVE	92284	058860117	RR-0.5	R-S-2	n/a	2	0.61	2	Vacant	Yes - Current	NO – Privately Owned	No	Available			1	1	No
UTE TRL AND HERMOSA AV	92284	058804140	LDR	R-S-5 Senior	n/a	5	49.81	250	Vacant	Yes - Current	NO – Privately Owned	No	Available			200	200	No
0 ONAGA TRL	92284	058802136	RR-0.5	R-S-2	n/a	2	1.42	3	Vacant	Yes - Current	NO – Privately Owned	No	Available			2	2	No
0 ELK TRL	92284	058625201	LDR	R-S-5	n/a	5	0.35	2	Vacant	Yes - Current	NO – Privately Owned	No	Available			1	1	No
7788 SHAWNEE TRL	92284	058618112	LDR	R-S-5	n/a	5	0.38	2	Vacant	Yes - Current	NO – Privately Owned	No	Available			1	1	No
0 WARREN VISTA AVE	92284	058727307	RR-1	R-L-1	n/a	1	1.24	2	Vacant	Yes - Current	NO – Privately Owned	No	Available			1	1	No
7681 FOX UNIT A & UNIT B	92284	058637205	LDR	R-S-5	n/a	5	0.78	4	Vacant	Yes - Current	NO – Privately Owned	No	Available			3	3	No
0 FOX TRL	92284	058637104	LDR	R-S-5	n/a	5	0.33	2	Vacant	Yes - Current	NO – Privately Owned	No	Available			1	1	No
0 MOUNTAIN VIEW TR	92284	058624103	RR-1	R-L-1	n/a	1	1.24	2	Vacant	Yes - Current	NO – Privately Owned	No	Available			1	1	No
0 LUCERNE VISTA AVE	92284	058727109	RR-1	R-L-1	n/a	1	1.24	2	Vacant	Yes - Current	NO – Privately Owned	No	Available			1	1	No
0 LUCERNE VISTA	92284	058727404	RR-1	R-L-1	n/a	1	1.23	2	Vacant	Yes - Current	NO – Privately Owned	No	Available			1	1	No
JOSHUA VIEW TRL AND ON	92284	058728407	RR-1	R-L-1	n/a	1	1.00	2	Vacant	Yes - Current	NO – Privately Owned	No	Available			1	1	No
0 ELK TRL	92284	058637308	LDR	R-S-5	n/a	5	0.61	4	Vacant	Yes - Current	NO – Privately Owned	No	Available			3	3	No
0 SHAWNEE TRL	92284	058616202	LDR	R-S-5	n/a	5	0.30	2	Vacant	Yes - Current	NO – Privately Owned	No	Available			1	1	No
0 ACOMA TRL	92284	058706304	LDR	R-S-5	n/a	5	0.23	2	Vacant	Yes - Current	NO – Privately Owned	No	Available			1	1	No
7607 KICKAPOO TR	92284	058617118	MDR	R-M-8	n/a	8	1.10	9	Vacant	Yes - Current	NO – Privately Owned	No	Available			7	7	No
0 YUCCA TRL	92284	058728315	MDR	R-M-8	n/a	8	0.62	5	Vacant	Yes - Current	NO – Privately Owned	No	Available			4	4	No
0 YUCCA TRL	92285	058728311	MDR	R-M-8	n/a	8	0.33	3	Vacant	Yes - Current	NO – Privately Owned	No	Available			2	2	No
INCA TRL AND ONAGA TRI	92284	058615101	LDR	R-S-5	n/a	5	0.31	2	Vacant	Yes - Current	NO – Privately Owned	No	Available			1	1	No
55685 NAVAJO TRL	92284	058619405	LDR	R-S-5	n/a	5	0.47	3	Vacant	Yes - Current	NO – Privately Owned	No	Available			2	2	No
0 DEER TRL	92284	058625403	LDR	R-S-5	n/a	5	0.35	2	Vacant	Yes - Current	NO – Privately Owned	No	Available			1	1	No
0 MT VIEW TRL	92284	058606130	RR-1	R-L-1	n/a	1	5.01	6	Vacant	Yes - Current	NO – Privately Owned	No	Available			4	4	No
7484 ACOMA TR	92284	058706209	LDR	R-S-5	n/a	5	0.24	2	Vacant	Yes - Current	NO – Privately Owned	No	Available			1	1	No
0 ONAGA TRL	92284	058637702	LDR	R-S-5	n/a	5	0.46	3	Vacant	Yes - Current	NO – Privately Owned	No	Available			2.	2.	No
LUCERNE VISTA AND ONAC	92284	058727319	RR-1	R-L-1	n/a	1	1.23	2	Vacant	Yes - Current	NO – Privately Owned	No	Available			1	1	No
7769 SHAWANEE TRL	92284	058618202	LDR	R-S-5	n/a	5	0.37	2	Vacant	Yes - Current	NO – Privately Owned	No	Available			1	1	No
JEMEZ TRL AND NAVAJO T	92284	058617139	RR-1	R-L-1	n/a	1	1.26	2	Vacant	Yes - Current	NO – Privately Owned	No	Available			2	2	No
7329 JOSHUA VIEW S	92284	058728309	RR-1	R-L-1	n/a	1	1.12	2	Vacant	Yes - Current	NO – Privately Owned	No	Available			1	1	No
7331 JOSHUA LN	92284	058711305	MHDR	R-S-2	n/a	2	0.65	2	Vacant	Yes - Current	NO – Privately Owned	No	Available			2	2	No
7336 ASTER AVE	92284	058710111	RR-0.5	R-S-2	n/a	2	0.60	2	Vacant	Yes - Current	NO – Privately Owned	No	Available			1	1	No
0 JOSHUA VIEW DR	92277	058728410	RR-1	R-5-2 R-L-1	n/a	1	1.00	2	Vacant	Yes - Current	NO – Privately Owned	No	Available			2	2	No
0 WARREN VISTA AVE	92284	058727309	RR-1	R-L-1	n/a	1	2.49	3	Vacant	Yes - Current	NO – Privately Owned	No	Available			2	2	No
0 ELK TR	92284	058625306	LDR	R-L-1 R-S-5	n/a	5	0.39	2	Vacant	Yes - Current	NO – Privately Owned	No	Available			1	1	No
FOX TRL AND MOUNTAIN V	92284	058620217	RR-1	R-S-3 R-L-1	n/a	1	1.26	2	Vacant	Yes - Current	ES – Special District-Owne	No No	Available			1	1	No
7349 JOSHUA	92284	058711304	MHDR	R-L-1 R-S-2	n/a	2	0.80	2	Vacant	Yes - Current	NO – Privately Owned	No	Available			2	2	No
0 JOSHUA VIEW SOUTH	92284	058728507	RR-1	R-S-2 R-L-1	n/a	1		2	Vacant	Yes - Current	NO – Privately Owned	No	Available			1	1	No
3				1	<u> </u>	1	1.01				,		-			2	2	
7364 WARREN VISTA AVE	92284	058727214	RR-1	R-L-1	n/a	1	1.24	2	Vacant	Yes - Current	NO – Privately Owned	No	Available			2	2	No
0 VALLEY VISTA AVE	92284	058728104	RR-1	R-L-1	n/a	- I	1.46	2	Vacant	Yes - Current	NO – Privately Owned	No	Available			2	1	No
56139 PAPAGO TRL	92284	058706309	LDR	R-S-5	n/a	5	0.28	2	Vacant	Yes - Current	NO – Privately Owned	No	Available			1	1	No
7445 APACHE TRL	92284	058629406	LDR	R-S-5	n/a	5	0.33	2	Vacant	Yes - Current	NO – Privately Owned	No	Available			1	1	No
0 APACHE TRL	92284	058629305	LDR	R-S-5	n/a	5	0.33	2	Vacant	Yes - Current	NO – Privately Owned	No	Available			1	1 1	No
APACHE TRL AND PUEBLO	92284	058629306	LDR	R-S-5	n/a	5	0.33	2	Vacant	Yes - Current	NO – Privately Owned	No	Available			1	1	No
7476 ELK UNIT A & UNIT B T	92284	058634204	LDR	R-S-5	n/a	5	0.65	4	Vacant	Yes - Current	NO – Privately Owned	No	Available			3	3	No
7566 KICKAPOO TR	92284	058617120	MDR	R-M-8	n/a	8	1.25	11	Vacant	Yes - Current	NO – Privately Owned	No	Available			8	8	No
0 ELK TRL	92284	058636211	LDR	R-S-5	n/a	5	1.06	6	Vacant	Yes - Current	NO – Privately Owned	No	Available			4	4	No
7493 APACHE TRL	92284	058629401	LDR	R-S-5	n/a	5	0.32	2	Vacant	Yes - Current	NO – Privately Owned	No	Available			1	1	No

						,	VACANT S	TES THAT A	LLOW RESIDE	NTIAL DEVELO	PMENT							
Address/Intersection	Zip Code	APN	General Plan Land Use	Zoning	Minimum Density Allowed (units/acre)	Maximum Density Allowed (units/acre)	Parcel Size (Acres)	Maximum Units Allowed	Existing Use/Vacancy	Infrastructure	Ownership	Repeat Site?	Site Status <sup>1</sup>	Lower Income Capacity	Moderate Income Capacity	Above Moderate Capacity	Total Capacity	Environmental Constraints
JEMEZ TRL AND SANTA FE	92284	058617122	RR-0.5	R-S-2	n/a	2	0.57	2	Vacant	Yes - Current	NO – Privately Owned	No	Available			1	1	No
0 DEER TRL	92284	058636310	LDR	R-S-5	n/a	5	0.88	5	Vacant	Yes - Current	NO – Privately Owned	No	Available			4	4	No
0 DEER TRL	92284	058636404	LDR	R-S-5	n/a	5	0.33	2	Vacant	Yes - Current	NO – Privately Owned	No	Available			1	1	No
7543 ELK TR	92284	058636304	LDR	R-S-5	n/a	5	0.65	4	Vacant	Yes - Current	NO – Privately Owned	No	Available			3	3	No
0 APACHE TRL	92284	058629304	LDR	R-S-5	n/a	5	0.33	2	Vacant	Yes - Current	NO – Privately Owned	No	Available			1	1	No
PAXTON RD AND OLD MILE	92284	059617402	RR-0.5	R-L-2.5	n/a	2.5	0.94	3	Vacant	Yes - Current	NO – Privately Owned	No	Available			2	2	No
WARREN WAY AND WARRE	92284	059539129	RR-0.5	R-L-1	n/a	1	0.64	1	Vacant	Yes - Current	NO – Privately Owned	No	Available			1	1	No
57573 SUNNYSLOPE DR	92284	059526205	LDR	R-S-5	n/a	5	0.30	2	Vacant	Yes - Current	NO – Privately Owned	No	Available			1	1	No
0 WARREN VISTA AVE	92284	059535126	RR-0.5	R-L-1	n/a	1	0.55	1	Vacant	Yes - Current	NO – Privately Owned	No	Available			1	1	No
0 SIERRA WAY	92284	059539132	RR-0.5	R-L-1	n/a	1	1.22	2	Vacant	Yes - Current	NO – Privately Owned	No	Available			1	1	No
0 PALISADE DR	92284	060150108	MDR	R-M-8	n/a	8	0.44	4	Vacant	Yes - Current	NO – Privately Owned	No	Available			3	3	No
0 PALISADE DR	92284	060150107	MDR	R-M-8	n/a	8	0.41	4	Vacant	Yes - Current	NO – Privately Owned	No	Available			3	3	No
0 PALISADE DR	92284	060150106	MDR	R-M-8	n/a	8	0.41	4	Vacant	Yes - Current	NO – Privately Owned	No	Available			3	3	No
PALISADE WAY AND PALISA	92284	060150109	RR-0.5	R-S-2	n/a	2	0.83	2	Vacant	Yes - Current	NO – Privately Owned	No	Available			1	1	No
0 PALISADE DR	92284	060150105	MDR	R-M-8	n/a	8	0.41	4	Vacant	Yes - Current	NO – Privately Owned	No	Available			4	4	No
6823 WARREN VISTA AVE	92284	060156163	LDR	R-S-5	n/a	5	0.18	1	Vacant	Yes - Current	NO – Privately Owned	No	Available			1	1	No
LENNOX AVE AND SUNNYS	92284	060150201	MDR	R-M-8	n/a	8	0.56	5	Vacant	Yes - Current	NO – Privately Owned	No	Available			4	4	No
6829 WARREN VISTA AVE	92284	060156164	LDR	R-S-5	n/a	5	0.20	1	Vacant	Yes - Current	NO – Privately Owned	No	Available			1	1	No
LENNOX AVE AND PALISAI	92284	060150104	RR-0.5	R-S-2	n/a	2	0.64	2	Vacant	Yes - Current	NO – Privately Owned	No	Available			1	1	No
CRESTVIEW DR AND AIRWA	92284	060101231	RR-1	R-L-1	n/a	1	40.56	41	Vacant	Yes - Current	NO – Privately Owned	No	Available			32	32	No
0 WARREN VISTA DR	92284	060156104	LDR	R-S-5	n/a	5	0.40	3	Vacant	Yes - Current	NO – Privately Owned	No	Available		+	2	2	No
LENNOX AVE AND SUNNYS	92284	060150104	MDR	R-M-8	n/a	8	0.40	5	Vacant	Yes - Current	NO – Privately Owned	No	Available		+	1	4	No
6839 PALISADE WAY	92284	060150202	RR-0.5	R-N1-6 R-S-2	n/a	2	0.55	2	Vacant	Yes - Current	NO – Privately Owned	No	Available		+	1	1	No
0 WARREN VISTA DR	92284	060151101	LDR	R-S-5	n/a	5	0.53	3	Vacant	Yes - Current	NO – Privately Owned	No	Available		+	2	2	No
AVALON AVE AND PALISAI		060150103	MDR	+		8		4			,		Available			3	2	
	92284	<b>!</b>		R-M-8	n/a		0.43	4	Vacant	Yes - Current	NO – Privately Owned	No				3	2	No
0 PALISADE DR	92284	060151212	MDR	R-M-8	n/a	8	0.42	4	Vacant	Yes - Current	NO – Privately Owned	No	Available			3	3	No
LENNOX AVE AND SUNNYS		060150203	MDR	R-M-8	n/a	8	0.45	4	Vacant	Yes - Current	NO – Privately Owned	No	Available		<u> </u>	3	3	No
0 SUNNYSLOPE DR	92284	060150207	MDR	R-M-8	n/a	8	0.53	5	Vacant	Yes - Current	NO – Privately Owned	No	Available		<u> </u>	4	4	No
0 SUNNYSLOPE DR.	92284	060150208	MDR	R-M-8	n/a	8	0.61	5	Vacant	Yes - Current	NO – Privately Owned	No	Available			4	4	No
0 LINDBERGH LN	92284	060156134	LDR	R-S-5	n/a	5	0.18	1	Vacant	Yes - Current	NO – Privately Owned	No	Available			1	1	No
0 LINDBERGH LN	92284	060156135	LDR	R-S-5	n/a	5	0.18	1	Vacant	Yes - Current	NO – Privately Owned	No	Available			1	1	No
0 LINDBERGH LN	92284	060156136	LDR	R-S-5	n/a	5	0.18	1	Vacant	Yes - Current	NO – Privately Owned	No	Available			1	1	No
0 PALISADE DR	92284	060151107	MDR	R-M-8	n/a	8	0.44	4	Vacant	Yes - Current	NO – Privately Owned	No	Available			3	3	No
0 LINDBERGH LN	92284	060156137	LDR	R-S-5	n/a	5	0.18	1	Vacant	Yes - Current	NO – Privately Owned	No	Available			1	1	No
0 EMERSON AVE	92284	060134112	RR-0.5	R-S-2	n/a	2	0.70	2	Vacant	Yes - Current	NO – Privately Owned	No	Available			1	1	No
0 LINDBERGH LN	92284	060156138	LDR	R-S-5	n/a	5	0.18	1	Vacant	Yes - Current	NO – Privately Owned	No	Available			1	1	No
0 PALISADE DR	92284	060151106	MDR	R-M-8	n/a	8	0.43	4	Vacant	Yes - Current	NO – Privately Owned	No	Available			3	3	No
0 LINDBERGH LN	92284	060156139	LDR	R-S-5	n/a	5	0.18	1	Vacant	Yes - Current	NO – Privately Owned	No	Available		]	1	1	No
0 LINDBERGH LN	92284	060156140	LDR	R-S-5	n/a	5	0.18	1	Vacant	Yes - Current	NO – Privately Owned	No	Available			1	1	No
LINDBERGH LN AND CRES	92284	060156160	LDR	R-S-5	n/a	5	0.18	1	Vacant	Yes - Current	NO – Privately Owned	No	Available			1	1	No
0 LINDBERGH LN	92284	060156141	LDR	R-S-5	n/a	5	0.18	1	Vacant	Yes - Current	NO – Privately Owned	No	Available			1	1	No
0 LINDBERGH LN	92284	060156123	LDR	R-S-5	n/a	5	0.18	1	Vacant	Yes - Current	NO – Privately Owned	No	Available			1	1	No
0 PALISADE DR	92284	060151105	MDR	R-M-8	n/a	8	0.43	4	Vacant	Yes - Current	NO – Privately Owned	No	Available			3	3	No
0 LINDBERGH LN	92284	060156142	LDR	R-S-5	n/a	5	0.18	1	Vacant	Yes - Current	NO – Privately Owned	No	Available			1	1	No
0 LINDBERGH LN	92284	060156122	LDR	R-S-5	n/a	5	0.18	1	Vacant	Yes - Current	NO – Privately Owned	No	Available			1	1	No
PRESCOTT AVE AND PALISA	92284	060151108	RR-0.5	R-S-2	n/a	2	0.66	2	Vacant	Yes - Current	NO – Privately Owned	No	Available		1	1	1	No

						,	VACANT SI	TES THAT A	LLOW RESIDE	NTIAL DEVELO	PMENT							
Address/Intersection	Zip Code	APN	Use	Zoning	Minimum Density Allowed (units/acre)	Maximum Density Allowed (units/acre)	Parcel Size (Acres)	Maximum Units Allowed	Existing Use/Vacancy	Infrastructure	Ownership	Repeat Site?	Site Status <sup>1</sup>	Lower Income Capacity	Moderate Income Capacity	Above Moderate Capacity	Total Capacity	Environmental Constraints
0 MARVIN DR	92284	060110132	RR-1	R-L-1	n/a	1	1.25	2	Vacant	Yes - Current	NO – Privately Owned	No	Available			1	1	No
DAVID AVE AND RUTH DR	92284	060112201	RR-1	R-L-1	n/a	1	1.59	2	Vacant	Yes - Current	NO – Privately Owned	No	Available			1	1	No
0 YUCCA MESA RD	92284	060110170	RR-1	R-L-1	n/a	1	2.07	3	Vacant	Yes - Current	NO – Privately Owned	No	Available			2	2	No
MARVIN DR AND DAVID AV	92284	060110131	RR-1	R-L-1	n/a	1	1.25	2	Vacant	Yes - Current	NO – Privately Owned	No	Available			1	1	No
0 INDIO AVE	92284	060116203	MDR	R-S-5	n/a	5	0.18	1	Vacant	Yes - Current	NO – Privately Owned	No	Available			1	1	No
6340 INDIO AVE	92284	060116204	MDR	R-S-5	n/a	5	0.18	1	Vacant	Yes - Current	NO – Privately Owned	No	Available			1	1	No
6474 DEL MONTE AVE	92284	060118313	MDR	R-S-5	n/a	5	0.20	1	Vacant	Yes - Current	NO – Privately Owned	No	Available			1	1	No
58630 PAXTON RD	92284	060118314	MDR	R-S-5	n/a	5	0.20	1	Vacant	Yes - Current	NO – Privately Owned	No	Available			1	1	No
0 PAXTON DR	92284	060118330	MDR	R-S-5	n/a	5	0.20	1	Vacant	Yes - Current	NO – Privately Owned	No	Available			1	1	No
0 CAMARILLA AVE	92284	060118316	MDR	R-S-5	n/a	5	0.20	1	Vacant	Yes - Current	NO – Privately Owned	No	Available			1	1	No
0 PAXTON OH	92284	060117218	MDR	R-S-5	n/a	5	0.18	1	Vacant	Yes - Current	NO – Privately Owned	No	Available			1	1	No
0 INDIO AVE	92284	060116303	MDR	R-S-5	n/a	5	0.36	2	Vacant	Yes - Current	NO – Privately Owned	No	Available			1	1	No
0 HERMOSA AVE	92284	060116221	MDR	R-S-5	n/a	5	0.18	1	Vacant	Yes - Current	NO – Privately Owned	No	Available			1	1	No
58766 PAXTON RD	92284	060117219	MDR	R-S-5	n/a	5	0.19	1	Vacant	Yes - Current	NO – Privately Owned	No	Available			1	1	No
58754 29 PALMS HWY	92284	060117220	MDR	R-S-5	n/a	5	0.19	1	Vacant	Yes - Current	NO – Privately Owned	No	Available			1	1	No
0 MARVIN DR	92284	060110130	RR-1	R-L-1	n/a	1	1.25	2	Vacant	Yes - Current	NO – Privately Owned	No	Available			1	1	No
0 29 PALMS HWY	92284	060118214	MDR	R-S-5	n/a	5	0.17	1	Vacant	Yes - Current	NO – Privately Owned	No	Available			1	1	No
0 PAXTON OH	92284	060118215	MDR	R-S-5	n/a	5	0.17	1	Vacant	Yes - Current	NO – Privately Owned	No	Available			1	1	No
0 PAXTON RD	92284	060118216	MDR	R-S-5	n/a	5	0.17	1	Vacant	Yes - Current	NO – Privately Owned	No	Available			1	1	No
0 PAXTON RD	92284	060118217	MDR	R-S-5	n/a	5	0.17	1	Vacant	Yes - Current	NO – Privately Owned	No	Available			1	1	No
0 RUTH DR	92284	060110217	RR-1	R-L-1	n/a	1	1.25	2	Vacant	Yes - Current	NO – Privately Owned	No	Available			1	1	No
59280 BARRON RD	92284	060110102	RR-1	R-L-1	n/a	1	3.14	4	Vacant	Yes - Current	ES – Special District-Owner	No.	Available			3	3	No
59190 BARRON AVE	92284	060110116	RR-1	R-L-1	n/a	1	2.15	3	Vacant	Yes - Current	NO – Privately Owned	No	Available			2	2	No
BARRON AVE AND RUTH D	92284	060110111	RR-1	R-L-1	n/a	1	2.13	3	Vacant	Yes - Current	NO – Privately Owned	No	Available			2.	2	No
DAVID AVE AND RUTH DR	92284	0601111105	RR-1	R-L-1	n/a	1	1.35	2	Vacant	Yes - Current	NO – Privately Owned	No	Available			1	1	No
59060 BARRON DR	92284	060111103	MDR	R-S-5	n/a	5	0.45	3	Vacant	Yes - Current	NO – Privately Owned	No	Available			2	2	No
BARRON AVE AND RUTH D	92284	060111111	RR-1	R-S-3 R-L-1	n/a	1	1.25	2	Vacant	Yes - Current	NO – Privately Owned	No	Available			1	1	No
58750 BARRON DR	92284	060115118	MDR	R-S-5		5	0.27	2	Vacant	Yes - Current	NO – Privately Owned	No	Available			1	1	
58748 BARRON DR	92284	060115119	MDR	R-S-5	n/a n/a	5	0.27	2	Vacant	Yes - Current	NO – Privately Owned	No	Available			1	1	No No
					,	Ü					,					1	1	
58738 BARRON DR  ABOVE MODERATE SUBTO	92284	060115120	MDR	R-S-5	n/a	5	0.27	2 585	Vacant	Yes - Current	NO – Privately Owned	No	Available			438	438	No
DESERT SKY DR AND VILLA	92284	058743121	MHDR	R-M-10	n/a	10	0.09	1.0	Vacant	Yes - Current	NO – Privately Owned	No	Available		1	436	1	No
7501 PALM AVE	92284	058739162	MHDR	R-M-10	n/a	10	0.09	1.0	Vacant	Yes - Current	NO – Privately Owned	No	Available		1		1	No
56335 PUEBLO TRL	92284	058708131	MHDR	R-M-10	n/a	10	0.80	8.0	Vacant	Yes - Current	NO – Privately Owned	No	Available		6		6	No
STARDUST TRL AND PALM	92284	058708131	MHDR	R-M-10	n/a	10	0.80	8.0	Vacant	Yes - Current	NO – Privately Owned	No	Available		6		6	No
STARDUST TRL AND PALM A	92284	058708130	MHDR	R-M-10 R-M-10	+	10	0.80	+	Vacant	Yes - Current Yes - Current	NO – Privately Owned	No	Available		6		6	No
	92284	058708129		1	n/a	10	0.80	8.0	1		NO – Privately Owned NO – Privately Owned	No	Available		1		1	No
7501 PALM AVE 7501 PALM AVE	92284		MHDR	R-M-10	n/a			1.0	Vacant	Yes - Current	· · · · · · · · · · · · · · · · · · ·				1		1	
CHURCH ST AND PUEBLO T	92284	058739141	MHDR	R-M-10	n/a	10	0.09	1.0	Vacant	Yes - Current	NO – Privately Owned	No	Available Available		20		20	No
		058708126	MHDR	R-M-10	n/a	10	2.51	26.0	Vacant	Yes - Current	NO – Privately Owned	No			20		20	No
7501 PALM AVE	92284	058739163	MHDR	R-M-10	n/a	10	0.09	1.0	Vacant	Yes - Current	NO – Privately Owned	No	Available		1		1	No
56690 DESERT SKY DR	92284	058743182	MHDR	R-M-10	n/a	10	0.17	2.0	Vacant	Yes - Current	NO – Privately Owned	No	Available		1		1	No
DESERT SKY DR AND VILLA	92284	058743117	MHDR	R-M-10	n/a	10	0.10	1.0	Vacant	Yes - Current	NO – Privately Owned	No	Available		1		1	No
DESERT SKY DR AND VILLA	92285	058743116	MHDR	R-M-10	n/a	10	0.09	1.0	Vacant	Yes - Current	NO – Privately Owned	No	Available		1		1	No
DESERT SKY DR AND VILLA	92286	058743115	MHDR	R-M-10	n/a	10	0.09	1.0	Vacant	Yes - Current	NO – Privately Owned	No	Available		1		1	No
DESERT SKY DR AND VILLA	92287	058743114	MHDR	R-M-10	n/a	10	0.09	1.0	Vacant	Yes - Current	NO – Privately Owned	No	Available		1		1	No
DESERT SKY DR AND VILLA	92288	058743122	MHDR	R-M-10	n/a	10	0.09	1.0	Vacant	Yes - Current	NO – Privately Owned	No	Available		1		1	No

						,	VACANT SI	TES THAT A	LLOW RESIDE	NTIAL DEVELO	PMENT							
Address/Intersection	Zip Code	APN	General Plan Land Use	Zoning	Minimum Density Allowed (units/acre)	Maximum Density Allowed (units/acre)	Parcel Size (Acres)	Maximum Units Allowed	Existing Use/Vacancy	Infrastructure	Ownership	Repeat Site?	Site Status <sup>1</sup>	Lower Income Capacity	Moderate Income Capacity	Above Moderate Capacity	Total Capacity	Environmental Constraints
7501 PALM AVE	92284	058739143	MHDR	R-M-10	n/a	10	0.10	2.0	Vacant	Yes - Current	NO – Privately Owned	No	Available		1		1	No
7501 PALM AVE	92284	058739144	MHDR	R-M-10	n/a	10	0.09	1.0	Vacant	Yes - Current	NO – Privately Owned	No	Available		1		1	No
7501 PALM AVE	92284	058739145	MHDR	R-M-10	n/a	10	0.09	1.0	Vacant	Yes - Current	NO – Privately Owned	No	Available		1		1	No
7501 PALM AVE	92284	058739146	MHDR	R-M-10	n/a	10	0.09	1.0	Vacant	Yes - Current	NO – Privately Owned	No	Available		1		1	No
7501 PALM AVE	92284	058739147	MHDR	R-M-10	n/a	10	0.09	1.0	Vacant	Yes - Current	NO – Privately Owned	No	Available		1		1	No
7501 PALM AVE	92284	058739148	MHDR	R-M-10	n/a	10	0.09	1.0	Vacant	Yes - Current	NO – Privately Owned	No	Available		1		1	No
DESERT SKY DR AND VILLA	92284	058743113	MHDR	R-M-10	n/a	10	0.09	1.0	Vacant	Yes - Current	NO – Privately Owned	No	Available		1		1	No
DESERT SKY DR AND VILLA	92284	058743112	MHDR	R-M-10	n/a	10	0.09	1.0	Vacant	Yes - Current	NO – Privately Owned	No	Available		1		1	No
DESERT SKY DR AND VILLA	92284	058743111	MHDR	R-M-10	n/a	10	0.09	1.0	Vacant	Yes - Current	NO – Privately Owned	No	Available		1		1	No
0 DESERT SKY DR	92284	058743110	MHDR	R-M-10	n/a	10	0.09	1.0	Vacant	Yes - Current	NO – Privately Owned	No	Available		1		1	No
DESERT SKY DR AND VILLA	92284	058743177	MHDR	R-M-10	n/a	10	0.14	2.0	Vacant	Yes - Current	NO – Privately Owned	No	Available		2		2	No
PALM AVE AND DESERT SK	92284	058743168	MHDR	R-M-10	n/a	10	0.16	2.0	Vacant	Yes - Current	NO – Privately Owned	No	Available		2		2	No
DESERT SKY DR AND VILL	92284	058743213	MHDR	R-M-10	n/a	10	0.09	1.0	Vacant	Yes - Current	NO – Privately Owned	No	Available		1		1	No
DESERT SKY DR AND VILLA	92284	058743214	MHDR	R-M-10	n/a	10	0.10	1.0	Vacant	Yes - Current	NO – Privately Owned	No	Available		1		1	No
DESERT SKY DR AND VILLA	92284	058743215	MHDR	R-M-10	n/a	10	0.10	1.0	Vacant	Yes - Current	NO – Privately Owned	No	Available		1		1	No
DESERT SKY DR AND VILLA	92284	058743216	MHDR	R-M-10	n/a	10	0.10	1.0	Vacant	Yes - Current	NO – Privately Owned	No	Available		1		1	No
DESERT SKY DR AND VILLA	92284	058743217	MHDR	R-M-10	n/a	10	0.10	1.0	Vacant	Yes - Current	NO – Privately Owned	No	Available		1		1	No
DESERT SKY DR AND VILL	92284	058743219	MHDR	R-M-10	n/a	10	0.10	1.0	Vacant	Yes - Current	NO – Privately Owned	No	Available		1		1	No
DESERT SKY DR AND VILLA	92284	058743220	MHDR	R-M-10	n/a	10	0.10	1.0	Vacant	Yes - Current	NO – Privately Owned	No	Available		1		1	No
DESERT SKY DR AND VILLA	92284	058743123	MHDR	R-M-10	n/a	10	0.09	1.0	Vacant	Yes - Current	NO – Privately Owned	No	Available		1		1	No
7501 PALM AVE	92284	058739153	MHDR	R-M-10	n/a	10	0.09	1.0	Vacant	Yes - Current	NO – Privately Owned	No	Available		1		1	No
7501 PALM AVE	92284	058739142	MHDR	R-M-10	n/a	10	0.10	2.0	Vacant	Yes - Current	NO – Privately Owned	No	Available		1		1	No
7501 PALM AVE	92284	058739154	MHDR	R-M-10	n/a	10	0.09	1.0	Vacant	Yes - Current	NO – Privately Owned	No	Available		1		1	No
7501 PALM AVE	92284	058739155	MHDR	R-M-10	n/a	10	0.09	1.0	Vacant	Yes - Current	NO – Privately Owned	No	Available		1		1	No
7501 PALM AVE	92284	058739156	MHDR	R-M-10	n/a	10	0.10	2.0	Vacant	Yes - Current	NO – Privately Owned	No	Available		2		2.	No
7501 PALM AVE	92284	058739157	MHDR	R-M-10	n/a	10	0.09	1.0	Vacant	Yes - Current	NO – Privately Owned	No	Available		1		1	No
7501 PALM AVE	92284	058739164	MHDR	R-M-10	n/a	10	0.09	1.0	Vacant	Yes - Current	NO – Privately Owned	No	Available		1		1	No
7501 PALM AVE	92284	058739158	MHDR	R-M-10	n/a	10	0.09	1.0	Vacant	Yes - Current	NO – Privately Owned	No	Available		1		1	No
7419 PALM AVE	92284	058743169	MHDR	R-M-10	n/a	10	0.17	2.0	Vacant	Yes - Current	NO – Privately Owned	No	Available		2		2	No
DESERT SKY DR AND VILLA	92284	058743118	MHDR	R-M-10	n/a	10	0.10	1.0	Vacant	Yes - Current	NO – Privately Owned	No	Available		1		1	No
DESERT SKY DR AND VILLA	92284	058743212	MHDR	R-M-10	n/a	10	0.10	1.0	Vacant	Yes - Current	NO – Privately Owned	No	Available		1		1	No
DESERT SKY DR AND VILLA	92284	058743124	MHDR	R-M-10	n/a	10	0.10	1.0	Vacant	Yes - Current	NO – Privately Owned	No	Available		1		1	No
7501 PALM AVE	92284	058739125	MHDR	R-M-10	n/a	10	0.10	2.0	Vacant	Yes - Current	NO – Privately Owned	No	Available		2		2.	No
7501 PALM AVE	92284	058739124	MHDR	R-M-10	n/a	10	0.10	2.0	Vacant	Yes - Current	NO – Privately Owned	No	Available		2		2	No
DESERT SKY DR AND VILLA	92284	058743230	MHDR	R-M-10	n/a	10	0.10	2.0	Vacant	Yes - Current	NO – Privately Owned	No	Available		2		2	No
7501 PALM AVE	92284	058743230	MHDR	R-M-10	n/a	10	0.09	1.0	Vacant	Yes - Current	NO – Privately Owned	No	Available		1		1	No
7501 PALM AVE	92284	058739139	MHDR	R-M-10	n/a	10	0.09	2.0	Vacant	Yes - Current	NO – Privately Owned	No	Available		2		2	No
					+		1				·		Available		-		2	
VIA REAL LN AND DESERT	92284 92284	058743231 058743232	MHDR MHDR	R-M-10	n/a	10	0.10	2.0	Vacant	Yes - Current	NO – Privately Owned	No	Available Available		2 2		2	No
VIA REAL LN AND DESERT				R-M-10	n/a	10	0.10	2.0	Vacant	Yes - Current	NO – Privately Owned	No					2	No
VIA REAL LN AND DESERT	92284	058743233	MHDR	R-M-10	n/a	10	0.10	2.0	Vacant	Yes - Current	NO – Privately Owned	No	Available		2		4	No
VIA REAL LN AND DESERT	92284	058743234	MHDR	R-M-10	n/a	10	0.10	2.0	Vacant	Yes - Current	NO – Privately Owned	No	Available		1		1 2	No
VIA REAL LN AND DESERT	92284	058743235	MHDR	R-M-10	n/a	10	0.10	2.0	Vacant	Yes - Current	NO – Privately Owned	No	Available		2		2	No
VIA REAL LN AND DESERT	92284	058743210	MHDR	R-M-10	n/a	10	0.09	1.0	Vacant	Yes - Current	NO – Privately Owned	No	Available		1		1	No
VIA REAL LN AND DESERT	92284	058743209	MHDR	R-M-10	n/a	10	0.10	1.0	Vacant	Yes - Current	NO – Privately Owned	No	Available		1		1	No
VIA REAL LN AND DESERT	92284	058743208	MHDR	R-M-10	n/a	10	0.10	1.0	Vacant	Yes - Current	NO – Privately Owned	No	Available		1		1	No
VIA REAL LN AND DESERT	92284	058743207	MHDR	R-M-10	n/a	10	0.10	1.0	Vacant	Yes - Current	NO – Privately Owned	No	Available		1		1	No

	VACANT SITES THAT ALLOW RESIDENTIAL DEVELOPMENT																	
Address/Intersection	Zip Code	APN	General Plan Land Use	Zoning	Minimum Density Allowed (units/acre)	Maximum Density Allowed (units/acre)	Parcel Size (Acres)	Maximum Units Allowed	Existing Use/Vacancy	Infrastructure	Ownership	Repeat Site?	Site Status <sup>1</sup>	Lower Income Capacity	Moderate Income Capacity	Above Moderate Capacity	Total Capacity	Environmental Constraints
VIA REAL LN AND DESERT	92284	058743206	MHDR	R-M-10	n/a	10	0.10	1.0	Vacant	Yes - Current	NO – Privately Owned	No	Available		1		1	No
VIA REAL LN AND DESERT	92284	058743205	MHDR	R-M-10	n/a	10	0.10	1.0	Vacant	Yes - Current	NO – Privately Owned	No	Available		1		1	No
VIA REAL LN AND DESERT	92284	058743204	MHDR	R-M-10	n/a	10	0.10	1.0	Vacant	Yes - Current	NO – Privately Owned	No	Available		1		1	No
VIA REAL LN AND DESERT	92284	058743211	MHDR	R-M-10	n/a	10	0.09	1.0	Vacant	Yes - Current	NO – Privately Owned	No	Available		1		1	No
VIA REAL LN AND DESERT	92284	058743125	MHDR	R-M-10	n/a	10	0.09	1.0	Vacant	Yes - Current	NO – Privately Owned	No	Available		1		1	No
7501 PALM AVE	92284	058739130	MHDR	R-M-10	n/a	10	0.09	1.0	Vacant	Yes - Current	NO – Privately Owned	No	Available		1		1	No
7501 PALM AVE	92284	058739126	MHDR	R-M-10	n/a	10	0.09	1.0	Vacant	Yes - Current	NO – Privately Owned	No	Available		1		1	No
7501 PALM AVE	92284	058739123	MHDR	R-M-10	n/a	10	0.09	1.0	Vacant	Yes - Current	NO – Privately Owned	No	Available		1		1	No
7501 PALM AVE	92284	058739160	MHDR	R-M-10	n/a	10	0.09	1.0	Vacant	Yes - Current	NO – Privately Owned	No	Available		1		1	No
VIA REAL LN AND DESERT	92284	058743119	MHDR	R-M-10	n/a	10	0.09	1.0	Vacant	Yes - Current	NO – Privately Owned	No	Available		1		1	No
VIA REAL LN AND DESERT	92284	058743126	MHDR	R-M-10	n/a	10	0.10	1.0	Vacant	Yes - Current	NO – Privately Owned	No	Available		1		1	No
7501 PALM AVE	92284	058739122	MHDR	R-M-10	n/a	10	0.09	1.0	Vacant	Yes - Current	NO – Privately Owned	No	Available		1		1	No
VIA REAL LN AND DESERT	92284	058743120	MHDR	R-M-10	n/a	10	0.09	1.0	Vacant	Yes - Current	NO – Privately Owned	No	Available		1		1	No
VIA REAL LN AND DESERT	92284	058743229	MHDR	R-M-10	n/a	10	0.11	2.0	Vacant	Yes - Current	NO – Privately Owned	No	Available		2		2	No
VIA REAL LN AND DESERT	92284	058743127	MHDR	R-M-10	n/a	10	0.09	1.0	Vacant	Yes - Current	NO – Privately Owned	No	Available		1		1	No
VIA REAL LN AND DESERT	92284	058743128	MHDR	R-M-10	n/a	10	0.09	1.0	Vacant	Yes - Current	NO – Privately Owned	No	Available		1		1	No
VIA REAL LN AND DESERT	92284	058743129	MHDR	R-M-10	n/a	10	0.09	1.0	Vacant	Yes - Current	NO – Privately Owned	No	Available		1		1	No
VIA REAL LN AND DESERT	92284	058743130	MHDR	R-M-10	n/a	10	0.09	1.0	Vacant	Yes - Current	NO – Privately Owned	No	Available		1		1	No
VIA REAL LN AND DESERT	92284	058743131	MHDR	R-M-10	n/a	10	0.09	1.0	Vacant	Yes - Current	NO – Privately Owned	No	Available		1		1	No
VIA REAL LN AND DESERT	92284	058743132	MHDR	R-M-10	n/a	10	0.09	1.0	Vacant	Yes - Current	NO – Privately Owned	No	Available		1		1	No
VIA REAL LN AND DESERT	92284	058743133	MHDR	R-M-10	n/a	10	0.09	1.0	Vacant	Yes - Current	NO – Privately Owned	No	Available		1		1	No
VIA REAL LN AND DESERT	92284	058743134	MHDR	R-M-10	n/a	10	0.09	1.0	Vacant	Yes - Current	NO – Privately Owned	No	Available		1		1	No
VIA REAL LN AND DESERT	92284	058743135	MHDR	R-M-10	n/a	10	0.09	1.0	Vacant	Yes - Current	NO – Privately Owned	No	Available		1		1	No
0 STARDUST	92284	058708138	MHDR	R-M-10	<b>-</b>	10	0.09	10.0	1		,	No	Available		8		0	No
VIA REAL LN AND DESERT		058743228	MHDR		n/a				Vacant	Yes - Current	NO – Privately Owned NO – Privately Owned		Available		Ü		0	
	92284			R-M-10	n/a	10	0.10	2.0	Vacant	Yes - Current	,	No	<u> </u>		2		2	No
VIA REAL LN AND DESERT	92284	058743227	MHDR	R-M-10	n/a	10	0.10	2.0	Vacant	Yes - Current	NO – Privately Owned	No	Available		2		2	No
VIA REAL LN AND DESERT	92284	058743226	MHDR	R-M-10	n/a	10	0.10	2.0	Vacant	Yes - Current	NO – Privately Owned	No	Available		2			No
VIA REAL LN AND DESERT	92284	058743225	MHDR	R-M-10	n/a	10	0.10	2.0	Vacant	Yes - Current	NO – Privately Owned	No	Available		2		2	No
VIA REAL LN AND DESERT	92284	058743224	MHDR	R-M-10	n/a	10	0.10	2.0	Vacant	Yes - Current	NO – Privately Owned	No	Available		2		2	No
VIA REAL LN AND DESERT	92284	058743223	MHDR	R-M-10	n/a	10	0.10	2.0	Vacant	Yes - Current	NO – Privately Owned	No	Available		2		2	No
VIA REAL LN AND DESERT	92284	058743222	MHDR	R-M-10	n/a	10	0.09	1.0	Vacant	Yes - Current	NO – Privately Owned	No	Available		1		1	No
VIA REAL LN AND DESERT	92284	058743136	MHDR	R-M-10	n/a	10	0.09	1.0	Vacant	Yes - Current	NO – Privately Owned	No	Available		1		1	No
VIA REAL LN AND DESERT	92284	058743137	MHDR	R-M-10	n/a	10	0.09	1.0	Vacant	Yes - Current	NO – Privately Owned	No	Available		1		1	No
7426 CHEMEHUEVI WAY	92284	058607301	MHDR	R-M-10	n/a	10	0.21	3.0	Vacant	Yes - Current	NO – Privately Owned	No	Available		3		3	No
0 CHEMEHUEVI WAY	92284	058607213	MHDR	R-M-10	n/a	10	0.22	3.0	Vacant	Yes - Current	NO – Privately Owned	No	Available		2		2	No
0 KATJE WAY	92284	058607203	MHDR	R-M-10	n/a	10	0.22	3.0	Vacant	Yes - Current	NO – Privately Owned	No	Available		3		3	No
0 CHEMEHUEVI WAY	92284	058607212	MHDR	R-M-10	n/a	10	0.22	3.0	Vacant	Yes - Current	NO – Privately Owned	No	Available		2		2	No
0 KATJE WAY	92284	058607215	MHDR	R-M-10	n/a	10	0.43	5.0	Vacant	Yes - Current	NO – Privately Owned	No	Available		4		4	No
0 SANTA FE TRL	92284	058613113	OTCR	OTC/R	n/a	24	0.35	9.0	Vacant	Yes - Current	NO – Privately Owned	No	Available		7		7	No
7455 LA HONDA	92284	058607312	MHDR	R-M-10	n/a	10	0.22	3.0	Vacant	Yes - Current	NO – Privately Owned	No	Available		2		2	No
7460 CHEMEHUEVI WAY	92284	058607304	MHDR	R-M-10	n/a	10	0.22	3.0	Vacant	Yes - Current	NO – Privately Owned	No	Available		2		2	No
0 LA HONDA WAY	92284	058607311	MHDR	R-M-10	n/a	10	0.22	3.0	Vacant	Yes - Current	NO – Privately Owned	No	Available		2		2	No
7470 CHEMEHUEVI WAY	92284	058607305	MHDR	R-M-10	n/a	10	0.22	3.0	Vacant	Yes - Current	NO – Privately Owned	No	Available		2		2	No
55540 PUEBLO TRL	92284	058613112	MDR	C-MU	n/a	40	0.37	15.0	Vacant	Yes - Current	NO – Privately Owned	No	Available		12		12	No
0 PUEBLO TRL	92284	058613109	MDR	C-MU	n/a	40	0.24	10.0	Vacant	Yes - Current	NO – Privately Owned	No	Available		8		8	No
55975 TWENTYNINE PALMS	92284	058631204	OTMU	OTMU	n/a	40	0.15	7.0	Vacant	Yes - Current	NO – Privately Owned	No	Available		5		5	No

						,	VACANT S	ITES THAT A	LLOW RESIDE	NTIAL DEVELO	PMENT							
Address/Intersection	Zip Code	APN	General Plan Land Use	Zoning	Minimum Density Allowed (units/acre)	Maximum Density Allowed (units/acre)	Parcel Size (Acres)	Maximum Units Allowed	Existing Use/Vacancy	Infrastructure	Ownership	Repeat Site?	Site Status <sup>1</sup>	Lower Income Capacity	Moderate Income Capacity	Above Moderate Capacity	Total Capacity	Environmental Constraints
55944 SANTA FE TRL	92284	058630204	OTCR	OTC/R	n/a	24	0.21	6.0	Vacant	Yes - Current	NO – Privately Owned	No	Available		4		4	No
0 AIRLANE DRIVE	92284	058607214	MHDR	R-M-10	n/a	10	0.21	3.0	Vacant	Yes - Current	NO – Privately Owned	No	Available		2		2	No
PALO ALTO AVE AND YUC	92284	059528202	MHDR	R-M-10	n/a	10	0.50	6.0	Vacant	Yes - Current	NO – Privately Owned	No	Available		4		4	No
0 YUCCA TRL	92284	059518202	MHDR	R-M-10	n/a	10	0.41	5.0	Vacant	Yes - Current	/ES – Other Publicly-Own	e No	Available		4		4	No
7257 PALO ALTO AVE	92284	059528205	MHDR	R-M-10	n/a	10	0.50	6.0	Vacant	Yes - Current	NO – Privately Owned	No	Available		4		4	No
0 YUCCA TRL	92284	059518209	MHDR	R-M-10	n/a	10	0.41	5.0	Vacant	Yes - Current	NO – Privately Owned	No	Available		4		4	No
PALO ALTO AVE AND YUC	92284	059528253	MHDR	R-M-10	n/a	10	0.06	1.0	Vacant	Yes - Current	NO – Privately Owned	No	Available		1		1	No
0 PALO ALTO AVE	92284	059528203	MHDR	R-M-10	n/a	10	0.50	6.0	Vacant	Yes - Current	NO – Privately Owned	No	Available		4		4	No
57367 LUPINE DR	92284	059518213	MHDR	R-M-10	n/a	10	0.41	5.0	Vacant	Yes - Current	NO – Privately Owned	No	Available		4		4	No
57353 LUPINE DR	92284	059518212	MHDR	R-M-10	n/a	10	0.27	3.0	Vacant	Yes - Current	NO – Privately Owned	No	Available		2		2	No
0 LUPINE DR	92284	059518211	MHDR	R-M-10	n/a	10	0.23	3.0	Vacant	Yes - Current	NO – Privately Owned	No	Available	1	2		2	No
PALO ALTO AVE AND YUC	92284	059528206	MHDR	R-M-10	n/a	10	0.50	6.0	Vacant	Yes - Current	NO – Privately Owned	No	Available	1	4	1	4	No
7120 PALO ALTO AVE	92284	059528212	MHDR	R-M-10	n/a	10	0.67	7.0	Vacant	Yes - Current	NO – Privately Owned	No	Available		5	<u> </u>	5	No
0 WARREN VISTA AVE	92284	060160101	MU-TC	C-MU	n/a	40	0.34	14.0	Vacant	Yes - Current	NO – Privately Owned	No	Available		11	<u> </u>	11	No
0 WARREN VISTA AVE	92284	060160102	MU-TC	C-MU	n/a	40	0.34	14.0	Vacant	Yes - Current	NO – Privately Owned	No	Available		12		12	No
0 WARREN VISTA AVE	92284	060160103	MU-TC	C-MU	n/a	40	0.34	14.0	Vacant	Yes - Current	NO – Privately Owned	No	Available		11		11	No
0 WARREN VISTA AVE	92284	060160105	MU-TC	C-MU	n/a	40	0.33	14.0	Vacant	Yes - Current	NO – Privately Owned	No	Available		11		11	No
0 WARREN VISTA AVE	92284	060160106	MU-TC	C-MU	n/a	40	0.37	15.0	Vacant	Yes - Current	NO – Privately Owned	No	Available		12	1	12	No
0 WARREN VISTA AVE	92284	060160119	MU-TC	C-MU	n/a	40	0.34	14.0	Vacant	Yes - Current	NO – Privately Owned	No	Available		11	1	11	No
0 WARREN VISTA AVE	92284	060160113	MU-TC	C-MU	n/a	40	0.32	13.0	Vacant	Yes - Current	NO – Privately Owned	No	Available		11		11	No
0 WARREN VISTA AVE	92284	060160113	MU-TC	C-MU	n/a	40	0.35	15.0	Vacant	Yes - Current	NO – Privately Owned	No	Available		12	1	12	No
MODERATE SUBTOTAL	72204	000100112	MC-1C	C-IMC	11/ a	10	0.55	417	v acant	res - current	110 - I iivately Owned	110	Tivanabic		343		343	110
0 ANTELOPE TRL	92284	059508105	С	C-MU	n/a	40	1.10	44.0	Vacant	Yes - Current	NO – Privately Owned	No	Available	17	0.0		17	Fire hazards
0 ANTELOPE TRL	92284	059508107	С	C-MU	n/a	40	0.76	31.0	Vacant	Yes - Current	NO – Privately Owned	No	Available	12			12	Fire hazards, flooding
SAGE AVE AND TWENTYN	92284	059511103	C	C-MU	n/a	40	0.60	24.0	Vacant	Yes - Current	NO – Privately Owned	No	Available	10			10	Fire hazards
0 TWENTYNINE PALMS HW	92284	059511113	C	C-MU	n/a	40	0.80	33.0	Vacant	Yes - Current	NO – Privately Owned	No	Available	13			13	Fire hazards
RABBIT TRL AND GRAND A	92284	059511114	C	C-MU	n/a	40	1.83	74.0	Vacant	Yes - Current	NO – Privately Owned	No	Available	30			30	Fire hazards
56781 ANTELOPE TRL	92284	059511126	C	C-MU	n/a	40	0.55	22.0	Vacant	Yes - Current	NO – Privately Owned	No	Available	9			9	Fire hazards, flooding
0 ANTELOPE TR	92284	059511130	C	C-MU	n/a	40	0.68	28.0	Vacant	Yes - Current	NO – Privately Owned	No	Available	11		1	11	Fire hazards, flooding
0 HILTON AVE	92284	060101104	MU-TC	C-MU	n/a	40	3.95	158.0	Vacant	Yes - Current	NO – Privately Owned	No	Available	12		1	12	Flooding
YUCCA TRL AND WARREN	92284	060101101	MU-TC	C-MU	n/a	40	5.01	201.0	Vacant	Yes - Current	NO – Privately Owned	No	Available	23		1	23	Flooding
0 29 PALMS HWY	92284	060101114	MU-TC	C-MU	n/a	40	1.12	45.0	Vacant	Yes - Current	NO – Privately Owned	No	Available	18			18	No
0 TWENTYNINE PALMS HW	92284	060101114	MU-TC	C-MU	n/a	40	5.54	222.0	Vacant	Yes - Current	NO – Privately Owned	No	Available	89			89	No
0 BALSA AVE	92284	060141603	MU-TC	C-MU	n/a	40	0.85	34.0	Vacant	Yes - Current	NO – Privately Owned	No	Available	14	+		14	No
0 ANTELOPE TRL	92284	059508102	C C	C-MU	n/a	40	0.65	22.0	Vacant	Yes - Current	NO – Privately Owned	No	Available	9	+		9	Fire hazards, flooding
0 BALSA AVE	92284	060141604	MU-TC	C-MU	n/a	40	1.46	59.0	Vacant	Yes - Current	NO – Privately Owned	No	Available	24	1	1	24	No
0 TWENTYNINE PALMS HW		060141004	MU-TC	C-MU	n/a	40	2.32	93.0	Vacant	Yes - Current	NO – Privately Owned	No	Available	37	+	1	37	No
7345 INCA TRL	92284	058608108	OTIC	OTI/C	n/a	30	0.87	27.0	Vacant	Yes - Current	NO – Privately Owned	No	Available	9	+	1	9	Fire hazards, flooding
WAMEGO TRL AND YUCCA	92284	058632112	OTMU	OTMU		40	0.67	27.0	Vacant	Yes - Current	YES – Town-Owned	No	Available		+	1	21	Fire hazards, flooding
LOWER SUBTOTAL	92284	036032112	OTMU	OTMU	n/a	40	0.07		vacant	res - Current	1E3 – 10wn-Owned	1/10	Available	21 <b>356</b>			356	rire nazards
								1144							242	420		
TOTAL Source: Town of Yucca Valley, 2								2146						356	343	438	1137	

Source: Town of Yucca Valley, 2021

Note 1: Available means the site has not been entitled for development









3 MacArthur Place, Suite 1100 Santa Ana, California 92707 t: 714.966.9220

www.placeworks.com



April 12, 2022

Gerlinde Bernd
Department of Housing and Community Development
Division of Housing Policy Development
2020 W. El Camino, Suite 500
Sacramento, CA 95833

Subject: Town of Yucca Valley Adopted 2021-2029 Housing Element

Dear Ms. Bernd:

We are pleased to submit the adopted 2021-2029 Yucca Valley Housing Element for its final 60-day review. This Housing Element describes the Town's updated plan for addressing the housing needs of its residents through October 15, 2029. As stated in your letter dated October 11, 2021, the draft housing element submitted on August 12, 2021 would require additional revisions listed in the October 11th letter appendix to be in compliance with state law. The draft housing element was revised to address the October 11th findings letter and resubmitted on October 29th to HCD for a second 60-day review. A second HCD findings letter was received by the Town on December 28, 2021. PlaceWorks emailed additional information to HCD in response to the December 28<sup>th</sup> letter and a discussion between Town staff, HCD, and PlaceWorks staff occurred on January 27, 2022. Based on that discussion and revisions made since then, the City believes that its latest draft fully addresses the issues raised in your previous comment letter. Please find the adopted element and Yucca Valley Town Council Resolution No. 22-15 attached.

The Town is committed to working with the California Department of Housing and Community Development (HCD) to continue to implement the housing element, to ensure the legal adequacy of the general plan, and to preserve local control of land use decisions.

We have greatly appreciated the Department's assistance throughout the process. Please do not hesitate to contact me at (805) 295-1530 or asinsheimer@placeworks.com with any questions.

Sincerely,

**PLACEWORKS** 

Amy Sinsheimer, AICP Senior Associate

Amy Sinshamer

Attached:

Town of Yucca Valley Adopted 2021-2029 Housing Element

Town Council Resolution No. 22-15

#### **RESOLUTION NO. 22-15**

A RESOLUTION OF THE TOWN COUNCIL OF THE TOWN OF YUCCA VALLEY, CALIFORNIA, APPROVING THE UPDATES TO THE HOUSING AND SAFETY ELEMENTS OF THE 2014 YUCCA VALLEY GENERAL PLAN (GENERAL PLAN)

WHEREAS, Section 65300 of the California Government Code of the State of California authorizes cities to prepare long-range comprehensive guides known as general plans; and

WHEREAS, the Town of Yucca Valley has been operating under the General Plan adopted in 1995 along with their respective General Plan text and maps; and

WHEREAS, the Town of Yucca Valley's General Plan complies with Section 65300 in that it meets the state mandate of a general plan; and

WHEREAS, the General Plan advances regional planning policies; and

WHEREAS, Section 65361 limits the amendment of a mandatory element of the General Plan to not more than four (4) times per year; and

WHEREAS, the General Plan contains seven elements: 1) Land Use, 2) Housing; 3) Circulation; 4) Open Space; 5) Conservation; 6) Safety; 7) Noise; and

WHEREAS the Land Use, Housing, Circulation, Open Space, Conservation, Safety and Noise elements are mandatory elements of the General Plan per Section 65302; and

WHEREAS, the Town of Yucca Valley has determined that the existing General Plan required revision to bring the document into conformance with state law and to make all the elements internally consistent; and

WHEREAS, the Town of Yucca Valley has prepared the updates to the 2014 General Plan Update; and

WHEREAS, The Yucca Valley General Plan Update- General Plan Environmental Impact Report (EIR, SCH No. 2012111021) was reviewed, studied, and found to comply with the California Environmental Quality Act (CEQA); and

WHEREAS, the Town of Yucca Valley made The Yucca Valley General Plan Housing and Safety Updates available on the Town's website; and

WHEREAS, the Town of Yucca Valley has developed a Local Hazard Mitigation Plan; and

WHEREAS, the Town's Local Hazard Mitigation Plan adopted on May 2, 2018 has been approved by the Federal Emergency Management Agency; and

WHEREAS, incorporation of the Town of Yucca Valley Hazard Mitigation Plan into the Safety Element of the Town's General Plan by reference, as required by Assembly Bill 2140 to increase opportunities for financial assistance under the California Disaster Assistance Act, will satisfy Government Code Sections 8685.9 and 65302.6 and Commit the Town of Yucca Valley to fulfill the mitigation goals and objectives in the LHMP to reduce potential harm to people and property from future hazard occurrences; and

WHEREAS, the proposed General Plan amendments are hereby declared to be severable and if any proposed amendment is adjudged unconstitutional or otherwise invalid, the remaining proposed amendments shall not be affected thereby; and

WHEREAS, the Planning Commission is responsible for reviewing updates to the General Plan, including associated maps and graphics and related documents and forwarding a recommendation to the Town Council on the adoption of the General Plan and Map; and

WHEREAS, in accordance with California Government Code Section 65300 et. seq., the General Plan has been developed to be comprehensive, internally consistent, long term and to address mandatory elements; and

WHEREAS, the State Department of Housing and community Development (HCD) reviewed the Draft Housing Element for compliance with State Housing Element Law; and

WHEREAS, the Yucca Valley General Plan Elements Update meets all the requirements of such plans as contained in the Planning and Zoning Law (Government Code, sections 65300-65303.4) and all other related laws; and

WHEREAS, the Goals, Policies and Implementation Actions and other relevant content contained in the Yucca Valley General Plan Elements Update, pursuant to Government Code Section 65302.3 (a) are consistent with and do not conflict with the applicable airport land use compatibility policies and criteria contained in the Yucca Valley Airport Comprehensive Land Use Plan; and

WHEREAS, all other legal prerequisites to the adoption of this Resolution have occurred.

NOW, THEREFORE, BE IT RESOLVED BY THE TOWN COUNCIL OF THE TOWN OF YUCCA VALLEY:

SECTION 1. Based on the entire record before the Town Council, all written and oral evidence presented, and the findings made in this Resolution, the Planning Commission of the Town of Yucca Valley recommended that the Town Council amend the General Plan by adoption the 2021 through 2029 Housing Element and the 2021 Safety Element, including incorporating by reference the Town's Local Hazard Mitigation Plan, as adopted in May 2018.

<u>SECTION 2.</u> Based on the entire record before the Town Council and all written and oral evidence presented, the Council finds the General Plan Elements Update promotes the goals and objectives of the Town of Yucca Valley and leaves the General Plan Update a long-term, compatible, integrated, and internally consistent statement of policies.

**SECTION 3.** Based on the entire record before the Town Council and all written and oral evidence presented to the Town Council, the Town Council finds that the environmental effects of the General Plan Update have been analyzed and discussed in compliance with CEQA based upon the attached Addendum to the Yucca Valley General Plan Environmental Impact Report.

<u>SECTION 4.</u> The location and custodian of the documents and any other material which constitute the record of proceedings upon which the Town Council based its decision is as follows: Town Clerk, Town of Yucca Valley, 57090 29 Palms Highway, Yucca Valley CA 92284.

SECTION 5. The Town Clerk shall certify the adoption of the Resolution.

APPROVED AND ADOPTED by the Town of Yucca Valley this 5<sup>th</sup> day of April, 2022.

Mayor

ATTEST:

Town Clerk

APPROVED AS TO FORM:

Town Attorney

#### STATE OF CALIFORNIA

#### **COUNTY OF SAN BERNARDINO**

#### **TOWN OF YUCCA VALLEY**

I, <u>Lesley R. Copeland</u>, Town Clerk of the Town of Yucca Valley, California hereby certify that the foregoing Resolution No. <u>22-15</u> as duly and regularly adopted at a meeting of the Town Council of the Town of Yucca Valley, California at a meeting thereof held on the 5<sup>th</sup> day of April 2022, by the following vote:

Ayes:

Council Members Abel, Denison, Drozd, Lombardo, and Mayor Schooler

Noes:

None

Abstain:

None

Absent:

None

Lesley R. Copeland, CMC

**TOWN CLERK** 



# TOWN OF YUCCA VALLEY

## 2021-2029 HOUSING ELEMENT

Adopted April 5, 2022 Resolution No. 22-15











## TOWN OF YUCCA VALLEY

## 2021-2029 HOUSING ELEMENT

Adopted April 5, 2022 Resolution No. 22-15

for the Town of Yucca Valley



**Prepared By: PlaceWorks** 

3 MacArthur Place, Suite 1100 Santa Ana, California 92707 t: 714.966.9220

## 3. HOUSING









This page intentionally left blank.

## **TABLE OF CONTENTS**

3	Hous	ing Element	. 3-1				
	3.1	Housing Diversity	. 3-3				
	3.2	Neighborhood Quality	. 3-8				
	3.3	Assisted Housing	3-13				
	3.4	Housing Conservation and Preservation	3-17				
	3.5	Fair Housing	3-21				
	3.6	Meeting the RHNA	3-27				
	3.7 Quantified Objectives						
T/	ABLES						
Table H-1		I-1 Summary of Land Resources, 2021–20293	3-28				
Table H-2			3-29				



This page intentionally left blank.

## 3 HOUSING ELEMENT

The Housing Element is intended to guide residential development and preservation consistent with the overall values of the community and to meet State requirements. The Housing Element provides a framework of housing opportunities designed to meet the specific needs of the towns' existing and future residents. An adequate supply of quality housing that is affordable to a range of household types is fundamental to the economic sustainability and social well-being of Yucca Valley.

#### **Purpose**

The purpose of the Yucca Valley Housing Element is to provide a comprehensive understanding of the existing and projected housing needs within the community and to set forth goals, policies, and programs to enable the Town to address them.

State law (Government Code Section 65580 et seq.) requires every county and incorporated community to prepare a housing plan with programs to meet local housing needs. Unlike most other General Plan elements, which can be updated as the jurisdiction feels appropriate, State law mandates an update to the Housing Element every eight years. Communities that fail to comply with State housing law are subject to updating their Housing Element every four years.

An important part of compliance with State housing law is accommodating the Regional Housing Needs Assessment (RHNA) by identifying opportunities for future housing development. The Town of Yucca Valley was assigned a RHNA of 75049 units for the 2021–2029 planning period. This Housing Element contains programs to provide development capacity to meet the RHNA, address other housing concerns such as the improvement and preservation of existing housing, and provide additional content required to comply with State law (Government Code Section 65583).

#### **Relationship to Other Documents**

The Housing Element draws from data provided in the Housing Technical Report. The Housing Technical Report contains a description of the town's housing needs and the constraints and resources to meeting those needs. The Housing Technical Report is organized into five sections:

#### **Regional Housing Needs Assessment:**

The Regional Housing Needs Assessment (RHNA) is an assignment of development potential by income category. Since the RHNA is based on regional growth projections, the RHNA is considered a community's share of the regional projected housing demand. The RHNA represents a minimum amount of residential development that could be accommodated in the town during a time frame established by the State, called a planning period. The current planning period is from 2021 to 2029.





A hillside single-family detached neighborhood.

- Introduction. This includes the statutory authority and requirements for the Housing Element and an overview of the public outreach process.
- Housing Needs. This is an assessment of demographic, housing, economic, and special needs characteristics in the Town of Yucca Valley.
- Housing Constraints. This is an evaluation of existing governmental, market, and environmental constraints to the development, preservation, and conservation of housing in Yucca Valley.
- Land Inventory. This is an analysis of vacant sites that are available to be developed for residential or mixed use during the 2021–2029 planning period.
- Previous Housing Element Progress. This is a summary of progress toward implementing the goals, policies, and programs in the 2014–2021 Housing Element.

The Housing Element is also related to local water and wastewater service planning documents. State law (Government Code Section 65589.7) requires communities to share the Housing Element with water and wastewater service providers. This process is intended to facilitate priority service to affordable housing and ensure that utility plans account for population projections.

Government Code Section 65302 links the updating of the Housing Element with updates to Safety and Open Space and Conservation Elements. This connection was established to ensure adequate flood hazard information and management planning. The Safety and Open Space and Conservation Elements are being updated concurrently with the Housing Element.

Yucca Valley's Housing Element is also related to the San Bernardino County Consolidated Plan. Yucca Valley is a member of the San Bernardino County Urban County Consortium and participates in countywide efforts to receive federal housing and community development funds. These funds are potential resources for affordable housing construction, rehabilitation, and preservation. The San Bernardino County Consolidated Plan is an assessment of existing affordable housing and community development needs that informs the U.S. Department of Housing and Urban Development as part of a federal fund awarding process.

The following goals, policies, and programs are designed to meet State requirements and enable the Town of Yucca Valley to address current and projected housing needs during the 2021–2029 planning period. Program implementation is the responsibility of the Community Development Department, which will coordinate and collaborate with other departments and agencies as needed.

## 3.1 Housing Diversity

An adequate supply of quality housing provides opportunities for residents to live in Yucca Valley, supports future economic growth and our workforce, and raises municipal revenues needed to sustain our community. To meet local needs, the housing stock should include a variety of housing types and supportive community amenities for residents of all ages. A balanced community includes rental and for-sale housing types that are appropriate for different family sizes, lifestyles, and incomes.

#### **GOAL H1**

High quality housing with a variety of development types, sizes, and affordability levels to accommodate the diverse lifestyle and life stage needs of current and future residents.

#### **Policies**

Policy H1-1 Provide a diversity of land uses to encourage residential development with a range of sizes, affordability levels, and amenities.

Policy H1-2 Remove governmental constraints to the development of a variety of housing types, including affordable and multifamily housing.

#### **Programs**

Program H1-1 Incorporate the Corridor Residential Overlay, Mixed Use-Town Center, and Mixed Use-Civic Center land use designations in the adopted General Plan into the Development Code.

Timing: Amend Development Code by the end of 2023.

Responsible Agency: Community Development Department

Funding Source: General Fund



Cactus Garden Apartments.



Program H1-2 Monitor building capacity of all sites within specific plans listed in the Land Inventory to help ensure that adequate lower income capacity is maintained throughout the planning period.

Timing: Annually

Responsible Agency: Community Development

Department

Funding Source: General Fund

**By Right:** When the permitting process does not involve a discretionary review to allow a use in a particular zone. The design of the project, however, is still subject to development standards to ensure quality and protect public health, safety, and welfare. State law requires that several types of housing, including second units, are permitted by right in appropriate zones.

Accessory Dwelling Unit: Small, separate living quarters located on the same site or in the same structure as a primary dwelling. An accessory dwelling unit can be rented, but cannot be sold separately from the main house.

**Single Room Occupancy Unit:** A oneroom rental unit intended to be occupied by one person. These units may contain complete kitchen or bathroom facilities or have shared facilities.

**Emergency Shelter:** Housing for homeless persons that is limited to stays of no more than six months.

**Transitional Housing:** Rental housing operated under programs that provide assistance for stays of at least six months.

**Supportive Housing:** Housing with no limit on length of stay that is linked to on-site or off-site services to assist the resident.

Program H1-3

Encourage housing types that address the housing needs of small, lower income households by continuing to allow accessory dwelling units in multiple zones and also continuing to permit single room occupancy units through a conditional use permit in the Industrial zone. The accessory dwelling unit regulations, including parking requirements, need towill be updated to comply with current State law. The Town will promote the opportunity to develop accessory dwelling units to the public in high resource neighborhoods located within the area bounded by Highway 62 to Kickapoo Trail, Navajo Trail to Acoma Trail, San Andreas Road to Sage Avenue, Onaga Trail to Balsa Avenue, Arcadia Trail to Avalon Avenue, and Highway 62 to the town boundaries high resource areas and in neighborhoodsareas of concentrated poverty delineated by Highway 62, the east by Highway 247 and north and west by Sunnyslope Drive to Shawnee Trail, Sunland Drive to Camino del Cielo Trail, Coyote Trail to Camino del Cielo Trail, Benecia Trail to Fairway Drive, and Pinon Drive to Rockaway Avenue as a strategy to increase the supply of affordable housing and reduce displacement risk by raising awareness of this option through pre-application meetings, and updating through the Town's website, and developing marketing strategy to encourage homeowners located in high resource areas south of Highway 62 to develop ADUs affordable to lower income households. The marketing program will include developing engaging materials that will be available at Town meetings and public events, as well as online, and include a strategy to proactively outreach to homeowners,

both directly and through community-based partners to promote ADU development for lower income households.

Timing: Update accessory dwelling unit regulations by the end of 2023 and make necessary updates to the Town's website in early 2024 to reflect updates; develop ADU marketing strategy in early 2024 and implement by July 2024, continuing program throughout planning period; implementation of regulations governing single room occupancy units is ongoing; ongoing public education about accessory dwelling units

Responsible Agency: Community Development Department and Town Council

Funding Source: General Fund, State grants

Quantified Objective: Over the course of the planning period, develop 4 accessory dwelling units developed in areas designated as high resource with at least 2 units affordable to lower income households.

Program H1-4 Continue to allow emergency shelters without discretionary review in the Industrial zone. Amend the regulations operational standards for emergency shelters to remove the Special Use Permit requirement and allow emergency shelters without any discretionary review before adoption of the housing element. Updates will also be made to allowed operational standards for emergency shelters if needed for consistency with State law, including standards related to distance between shelters. This is in accordance with Government Code Section 65583(a)(4).

> Timing: Amend zoning regulating emergency shelter operational standards by the end of 2023 prior to adoption of this housing element.

> Responsible Agency: Community Development Department and Town Council

Funding Source: General Fund, State grants



Program H1-5 Continue to provide technical assistance to facilitate lot consolidation in the Old Town Specific Plan area and seek opportunities to streamline the approval process by meeting with developers annually to identify barriers to housing development, supporting efforts to increase housing supply in the Highway 62 corridors.

Timing: As applications are received or potential applicants approach the Town about projects in the Old Town Specific Plan; meet with developers annually.

Responsible Agency: Community Development Department

Funding Source: General Fund

Program H1-6 Encourage applicants of new multifamily and single-family attached projects to include units with two or more bedrooms to accommodate the housing needs of Yucca Valley families. Raise awareness of this need through pre-application meetings and through the Town's website.

Timing: Update the website by June 2022.

Responsible Agency: Community Development Department

Funding Source: General Fund

Special Use Permit: Review procedure that allows the Town to evaluate proposed development and determine its consistency with the General Plan, the Development code and applicable Town ordinances. This type of permit is a staff-level review, giving the Director reviewing authority. When approving an application for a Special Use Permit, the Director may impose conditions to ensure compliance with the Development Code.

Program H1-7 To address AB 686 and County fair housing goals, the Town will amend the Development Code to permit residential care facilities serving seven or more people with a Site Plan and Design Review Permit in all zones that permit residential uses of the same type, in accordance with State law and the Town's definition of family. Residential care facilities would still be subject to State licensing.

Timing: Amend zoning by the end of 2023.

Responsible Agency: Community Development Department

Funding Source: General Fund, State grants

Program H1-8 The Town will review its Development Code to ensure compliance with AB 2162 related to allowing supportive housing. The Development Code will be reviewed to assess whether supportive housing is allowed without discretionary review in all zoning districts that multifamily housing or mixed-use development, including nonresidential zoning districts, as applicable. If it is determined that the allowed uses in the Development Code are not in compliance with AB 2162, the Town will revise the allowed uses along with corresponding development standards, as detailed in AB 2162.

Timing: Review the Development Code by the summer of 2023; ilf needed, amend zoning by the end of 2023.

Responsible Agency: Community Development Department

Funding Source: General Fund, State grants

Program H1-9 Amend the Development Code to allow lowbarrier navigation centers without discretionary review in compliance with AB 101 in areas zoned for mixed use and nonresidential zones permitting multifamily uses.

Timing: Amend zoning by the end of 2023.

Responsible Agency: Community Development Department

Funding Source: General Fund, State grants

Program H1-10 To encourage farmworker housing, as needed, the Town will amend the existing relevant regulations in the Development Code to identify farmworker/ employee housing as a residential use in the use tables. The Development Code will be amended to ensure that permit processing procedures for farmworker housing do not conflict with Health and Safety Code, Section 17021.5, which states that farmworker housing for six or fewer employees should be "deemed a single-family structure with a residential land use designation," Section 17021.6, which states that for "employee housing consisting of no more



than 36 beds in a group quarters or 12 units or spaces designed for use by a single family or household ... [n]o CUP, zoning variance, or other discretionary zoning clearance shall be required of this employee housing that is not required of any other agricultural activity in the same zone," and Section 17021.8 which requires ministerial approval of certain farmworker housing projects that meet the criteria in that section.

Timing: Within two years of Housing Element adoption

Responsible Agency: Community Development Department

Funding Source: General Fund

Program H1-11 The Town will update the Development Code to specify the maximum allowable dimensions for parcels great than one acre in the R-S zoning districts.

Timing: Within two years of Housing Element adoption

Responsible Agency: Community Development Department

Funding Source: General Fund

## 3.2 Neighborhood Quality

Neighborhoods require infrastructure, public services, and other facilities and amenities to support a variety of household needs. However, many existing residential areas do not have sidewalks or paved roads, and a portion of the community will transition from septic to sewer service during the planning period. Investing in infrastructure improves neighborhoods and adds to economic stability and Yucca Valley's overall quality of life. Yucca Valley's reputation and longevity require that neighborhoods are high quality, sustainable places to live, raise children, and retire.

#### **GOAL H2**

Stable, sustainable neighborhoods served by parks, infrastructure, and other public services and amenities.

#### **Policies**

Policy H2-1 Revitalize the core of the community with new housing that capitalizes on existing and planned public facilities.

Policy H2-2 Encourage new development and rehabilitation efforts to maximize energy efficiency through architectural and landscape design and the use of renewable resources and conservation.

### Programs

Program H2-1

Concentrate higher density residential with a variety of unit sizes in proximity to public transit, public facilities, and commercial uses. This will create an accessible and convenient living environment for seniors, persons with disabilities, and lower income families. The Town will promote development in high-resource neighborhoods in the area bounded by Highway 62 to Kickapoo Trail, Navajo Trail to Acoma Trail, San Andreas Road to Sage Avenue, Onaga Trail to Balsa Avenue, Arcadia Trail to Avalon Avenue, and Highway 62 to the town boundaries and in lowresource neighborhoods located within the area bounded to the south by Highway 62, the east by Highway 247 and north and west by Sunnyslope Drive to Shawnee Trail, Sunland Drive to Camino del Cielo Trail, Coyote Trail to Camino del Cielo Trail, Benecia Trail to Fairway Drive, and Pinon Drive to Rockaway Avenue. Locating higher density residential in the identified neighborhoods is an important place-based revitalization high resource areas and in areas of concentrated poverty as a strategy to increase the supply of affordable housing to reduce displacement risk, particularly for extremely low income households, persons with disabilities, and senior residents. The Town will raise awareness of the option to develop in -the identified high resource (on parcels zoned C-MU or RM, which permit high density housing) areas, and areas of



A neighborhood with curbs, gutters and paved roads.



concentrated povertlow resource neighborhoods y during pre-application meetings and through the Town website. To support opportunities for housing mobility for lower income households, including special needs groups, the Town will proactively seek opportunities to encourage a variety of housing types in high resource areas by developing a marketing program for parcels zoned C-MU or RM in high resource areas in southern Yucca Valley. Elements of the marketing program will include developing a map of sites in high resource areas that permit higher density housing to provide to interested developers and meeting with property owners of sites zoned C-MU and RM on an annual basis to discuss opportunities for housing development.

Timing: Regulations to enforce this program were adopted in 2014. Any needed amendments to the Development Code to implement the General Plan will be completed by the end of 2023. Develop proactive marketing strategy to encourage development of variety of housing types in high resource areas south of Highway 62 by end of 2024 and implement by beginning of 2025, continuing the marketing program on an ongoing basis.

Responsible Agency: Community Development Department, Town Council

Funding Source: General Fund, State grants

Quantified Objective: 56 lower income units in areas along Highway 62 designated as low resource; 20 lower income units in high resource areas south of Highway 62

Program H2-2 Encourage developers of affordable or agerestricted housing to confer with local public transportation providers to ensure adequate service to the project area as feasible, prioritizing opportunities in the Highway 62 corridor to facilitate place-based revitalization in neighborhoods along Highway 62. This will further the Town's efforts to support the goals of AB 686 related to fair housing goals by facilitating affordable housing to reduce displacement risk and encourage affordable development near essential services.

Timing: Ongoing as affordable or age-restricted housing is proposed; —consultation typically occurs will occur in the pre-application meetings.

Responsible Agency: Community Development Department

Funding Source: General Fund, grants

Quantified Objective: 56 lower income units in areas designated as low resource along Highway 62

Program H2-3 Continue to provide local water and wastewater service providers with a copy of the Housing Element to inform them of local housing goals. Water and wastewater service for affordable housing projects is a priority, per Government Code Section 95589.7.

Timing: Upon Housing Element adoption

Responsible Agency: Community Development Department

Funding Source: General Fund

Program H2-4 Encourage the use of LEED design principles and other energy efficiency programs to lower energy costs for residents in the long term. Applicants shall be encouraged to use LEED principles in their designs during the pre-application meeting and application review process.

Timing: On a project-by-project basis; consider codifying opportunities for LEED design in the Development Code update

Responsible Agency: Community Development Department

Funding Source: General Fund



residential neighborhood with unpaved roads.

**LEED:** A sustainable building certification program—Leadership in Energy and Environmental Design—that is operated by the U.S. Green Building Council.



Program H2-5 Continue to maintain a Planned Residential Development (PRD) permit ordinance that allows flexibility in development standards to encourage housing construction while preserving natural resources.

**Timing: Ongoing** 

Responsible Agency: Community Development Department

Funding Source: General Fund

Quantified Objective: 40 units serving all income categories.

Program H2-6

Amend the Town Code to require ministerial review of projects proposed in the overlay zone through the Specific Plan Review process. The Planning Director will be the reviewing authority for Specific Plan Reviews, and the process will include objective review for consistency with local, State and federal codes to reduce permit processing time during building permit plan check. The ministerial Specific Plan Review process will not be subject to discretionary review, hearings, public workshops or public notification requirements. Throughout the planning period, the Town will monitor the status of Site Plan and Design Review applications in the C-MU,- R-M-4, R-M-8, R-M-10, and R-M-14 zones for potential constraints to proposed housing developments due to the review process.

Timing: Within two years of Housing Element adoption Ongoing, as applications are received.

Responsible Agency: Community Development Department

Funding Source: General Fund

Program H2-<u>76</u> Continue to enforce Town Codes on property development and maintenance. Use the Code Enforcement program as the primary tool for <u>the Town to identify and confirm dwelling units that are unsafe to occupy and initiate appropriate action to bringing substandard housing units into compliance and forfor improving the</u>

improvement improvement of overall housing conditions in Yucca Valley and to minimize the impact of substandard housing oin displacement risk for lower income households.

**Timing: Ongoing** 

Responsible Agency: Code Compliance Division

Funding Source: General Fund

Quantified Objective: Rehabilitation of at least three units.

## 3.3 Assisted Housing

Subsidized housing is an important resource for lower income households. Without tax increment financing through redevelopment agencies, it is a greater challenge to assist residents with securing adequate and affordable housing. Leveraging and combining multiple resources may be necessary to assist lower and moderate income households, but especially to serve extremely low income households.

#### **GOAL H3**

Affordable housing opportunities for extremely low, very low, low, and moderate income households.

#### **Policies**

Policy H3-1 Support participation in federal, State, regional, and local programs aimed at providing housing opportunities for lower and moderate income households. Streamline affordable housing

projects consistent with State law.

Policy H3-2 Collaborate with appropriate agencies and organizations to provide housing assistance to

Yucca Valley residents.

#### **Programs**

Program H3-1 Continue to seek additional financial resources, including Low Income Housing Tax Credits, for the construction of deed-restricted affordable housing projects. In addition, assist qualified developers, nonprofit organizations, and agencies in the preparation of applications for county, State, and federal housing grants and



loans for the construction of lower and moderate income housing in Yucca Valley, prioritizing opportunities in the Highway 62 corridor to facilitate place-based revitalization. Additionally, identify. Focus on opportunities for development in high resource areas by raising awareness of these areas through pre-application meetings and through the Town's website to increase the supply of affordable housing and reduce the risk of displacement for low and extremely low income households. The Town shall process requests that require supportive documentation within 30 days of receipt.

Timing: Look for funding opportunities annually; assist applicants on an ongoing basis

Responsible Agency: Community Development Department

Funding Source: LIHTC, grants

Quantified Objective: 50 lower income units

Program H3-2 Continue to update the Density Bonus Ordinance (when amended by the State) to incentivize affordable housing.

Timing: Amend Development Code to update Density Bonus regulations by the end of 2023 and every two years thereafter if changes to State law have occurred

Responsible Agency: Community Development Department, Town Council

Funding Source: General Fund, State grants

Program H3-3 Maintain membership in the San Bernardino County Urban County Consortium and attend regular meetings to participate in the County's efforts to obtain federal funding for affordable housing and community development prioritizing opportunities in the Highway 62 corridor.

Timing: Ongoing

Responsible Agency: Community Development Department

Funding Source: CDBG, other grants

Program H3-4

Continue to coordinate with the San Bernardino County Housing Authority to ensure that Section 8 housing assistance, an important resource for lower income households, is provided in Yucca Valley, with an. Work with the San Bernardino County Housing Authority to actively emphasizes andon promoteing acceptance of vouchers to property owners in high resource areashighresource neighborhoods, concentrating efforts to the area delineated by Highway 62 to Kickapoo Trail, Navajo Trail to Acoma Trail, San Andreas Road to Sage Avenue, Onaga Trail to Balsa Avenue, Arcadia Trail to Avalon Avenue, and Highway 62 to the town boundaries. Continue to maintain information about this program on the Town website and at Town Hall. Develop an educational program for homeowners and property owners to increase awareness of Section 8 housing assistance that includes proactive measures to engage the public, such as a booth at citywide public events, holding an educational program for property owners in partnership with the San Bernardino Housing Authority on an annual basis, and identifying community-based partners, such as local realtor groups and/or property owners with tenants supported by Section 8 housing assistance currently, to promote Section 8 housing assistance to homeowners and property owners.

Timing: Ongoing and annually as part of the HCD Annual Report preparation process

Responsible Agency: Community Development Department

Funding Source: General Fund

Quantified ObjectiveH3-4: 16 lower income households access rental opportunities with Section 8 housing assistance, including 8 households in areas designated as high resource south of Highway 62



Program H3-5 Continue to distribute San Bernardino County lower and moderate income rental housing, homebuyer assistance program information, and materials for developers that detail the programs available to lower and moderate income households and developers at Town Hall and on the Town's website. In addition, meet with developers annually to promote these options for affordable housing development.

Timing: Ongoing: meet annually with developers.

Responsible Agency: Community Development Department

Funding Source: General Fund

Program H3-6 Establish a written policy or procedure and other guidance as appropriate to specify the SB 35 (2017) streamlining approval process and standards for eligible projects, as set forth under Government Code Section 65913.4.

Timing: Complete in 2022.

Responsible Agency: Community Development Department

Funding Source: General Fund

Program H3-7 Ensure that the needs of extremely low-income households, including homeless youth, are specifically considered in local housing programs.

The Town allows single-room occupancy units, which are suitable for extremely low-income households, with a conditional use permit in four other districts: C-G, C-MU, C-N, and I.

The Town, as feasible, will continue to apply for and use available housing resources, including project-based rental subsidies such as local housing choice vouchers, federal housing assistance payment vouchers, and state Mental Health Services Act vouchers, as well as other resources such as CDBG and HOME funds for the provision of housing for extremely low-income households.

The Town will coordinate with affordable and special needs housing providers to track the number of extremely low-income units produced and preserved to maintain the affordability of existing housing affordable to extremely low-income households.

Timing: Meet with special needs providers annually and ongoing.

Responsible Agency: Community Development Department

Funding Source: General Fund; regional, state, and federal housing grants; loans; and other funding programs

Quantified Objective: Assist in obtaining funds and supporting services for extremely low-income households, including the homeless; pursue funding applications for 4 or 5 extremely low-income households access stable housing during the planning period, with .Encourage 2 of these units in areas of concentrated poverty to reduce displacement risk and at least 1 unit in a high opportunity area to facilitate mobility.

# 3.4 Housing Conservation and Preservation

Market factors can encourage the conversion of affordable housing projects to market rate. The Town has administrative resources to encourage affordable housing project owners to extend covenants, preventing the affordable units from converting to market rate. In an administrative capacity, the Town also has the ability to oversee mobile home park conversions to ensure that mobile home closures and conversions do not displace residents.

#### **GOAL H4**

Ensured longevity and quality of the affordable housing stock.

**Policies** 

Policy H4-1 Support the maintenance of the town's deedrestricted affordable housing stock and relatively affordable development types such as mobile homes.





An aging single-family detached home.

Policy H4-2 Monitor and protect the town's deed-restricted affordable housing stock.

Programs

Program H4-1

The Town will monitor the list of all dwellings in the town that are subsidized by government funding or low-income housing developed through local regulations or incentives. The list will include, at least, the number of units, the type of government program, and the date on which the units are at risk to convert to market rate. The Town did not identify any units at risk of converting to market rate within 10 years of the beginning of the sixth-round Housing Element planning period. The town has 165 subsidized units, and the Town will work to reduce the potential conversion of any units to market rate through the following actions:

- Monitor the status of affordable projects, rental projects, and mobile homes in Yucca Valley. Should the property owners indicate the desire to convert properties, consider providing technical and financial assistance, when possible, to ensure long-term affordability.
- If conversion of units is likely, work with local service providers to subsidize the at-risk units in a way that mirrors the HUD Housing Choice Voucher (Section 8) program. Funding sources may include State or local sources.
- Pursuant to State law (Government Code Sections 65853.10, 65863.11, and 65863.13), owners of deed-restricted affordable projects are required to provide notice of restrictions that are expiring to all prospective tenants, existing tenants, and the Town at 3 years, 12 months, and 6 months before the scheduled expiration of rental restrictions. In addition, the Town or owner will provide notice to HUD, HCD, the San Bernardino County Housing Authority, and the local legal aid organization. Owners shall also refer tenants of at-risk units to educational resources regarding:

- Tenant rights
- Conversion procedures
- Information regarding Section 8 rent subsidies
- Any other affordable housing opportunities in the town

In addition, notice shall be required prior to conversion of any units to market rate for any additional deed-restricted lower-income units that were constructed with the aid of government funding, that were required by inclusionary zoning requirements, that were part of a project granted a density bonus, or that were part of a project that received other incentives.

If a development is offered for sale, HCD must certify persons or entities that are eligible to purchase the development and to receive notice of the pending sale. Placement on the eligibility list will be based on experience with affordable housing.

When necessary, the Town shall continue to work with property owners of deed-restricted affordable units who need to sell within 45 years of initial sale. When the seller is unable to sell to an eligible buyer within a specified time period, equity-sharing provisions are established (pursuant to the affordable housing agreement for the property), whereby the difference between the affordable and market values is paid to the Town to eliminate any incentive to sell the converted unit at market rate. Funds generated would be used to develop additional affordable housing in the town. The Town shall continue tracking all residential projects that include affordable housing to ensure that affordability is maintained for at least 45 years for owner-occupied units and 55 years for rental units, and that any sale or change of ownership of these affordable units prior to satisfying the 45or 55-year restriction shall be "rolled over" for another 45 or 55 years to protect "at-risk" units.



Timing: Ongoing communication with owners, service providers, and eligible potential purchasers; work with owners of deed-restricted units on an ongoing basis—particularly at the time of change of ownership. Track through the Annual Report to HCD.

Responsible Agency: Community Development Department, Housing Authority

Funding Sources: CalHFA Help Program; Multifamily Housing Program; HOME, CalHFA (preservation acquisition financing); mortgage insurance for purchase/refinance (HUD)

Quantified Objective: Assist, as needed, in the preservation of 165 subsidized units

Program H4-2 Continue to regulate the conversion of mobile home parks to permanent housing by ordinance to ensure that an appropriate relocation plan for park residents is developed and implemented.

Timing: Ongoing

Responsible Agency: Community Development

Department

Funding Source: General Fund

## 3.5 Fair Housing

Federal and State fair housing laws require all local governments to affirmatively promote fair housing opportunities. Fair housing means equal opportunities without discrimination in the selling or renting of housing on the basis of race, religion, gender, marital status, ancestry, national origin, color, or disability status. Many landlords may not be aware of these laws, making fair housing referral services an important resource for both landlords and tenants. Another way to make housing more equitable is to make reasonable modifications when necessary so that disabled persons can access and enjoy a dwelling.

In 2018, AB 686 amended California Government Code Sections 8899.50, 65008, and 65583, creating new requirements for housing elements due to be revised on or after January 21, 2021. As stated in HCD's 2021 Affirmatively Furthering Fair Housing Guidance Memo, "These requirements include an assessment of fair housing practices, an analysis of the relationship between available sites and areas of high or low resources, and concrete actions in the form of programs to affirmatively further fair housing. The purpose of this assessment and analysis is to replace segregated living patterns with truly integrated and balanced living patterns and to transform racially and ethnically concentrated areas of poverty (R/ECAP) into areas of opportunity."



Equal housing opportunities for all Yucca Valley residents.

#### **Policies**

Policy H5-1 Enforce fair housing laws prohibiting discrimination.

Policy H5-2 Support local and regional organizations that provide fair housing services to Yucca Valley.

Policy H5-3 Provide a supportive administrative environment that facilitates barrier-free housing for disabled residents.

#### **Programs**

Program H5-1 Continue to enforce the Fair Housing Act, including referring local fair housing complaints to the Inland Fair Housing Mediation Board, which provides landlord and tenant conflict resolution and other fair housing services.



An apartment complex in town.



Continue to distribute fair housing information from the San Bernardino Housing Authority, Inland Fair Housing Mediation Board, San Bernardino County Community Housing Resource Board, or other appropriate agencies, at Town Hall, other public facilities, religious institutions, and on the Town's website.

**Timing: Ongoing** 

Responsible Agency: Community Development

Department

Funding Source: General Fund

Program H5-2 Continue to offerReviewAmend the reasonable accommodation procedures findings in Section 9.74 of the Development Code to address for constraints and conflicts with State law. If constraints or inconsistencies with State law are identified, the Town will amend the Development Code to remove all identified constraints and to comply with State lawto accommodate modifications to land use, zoning, and permitting processes to provide more housing options for people with disabilities.in particular related to the "potential impact on surrounding uses" approval finding.

Timing: Ongoing Complete in 2022.

Responsible Agency: Community Development **Department** 

Funding Source: General Fund

Program H5-3

In an effort to comply with AB 686, the Town will develop a plan to Affirmatively Further Fair Housing (AFFH). The AFFH Plan shall take actions to address significant disparities in housing needs and in access to opportunity for all persons regardless of race, color, religion, national origin, familial status, disability, gender, gender identity, gender expression, sexual orientation, marital status, ancestry, veteran or military status, source of income, and genetic information, as protected categories by the California Fair Employment and Housing Act (Part 2.8 [commencing with Section 12900] of Division 3 of Title 2), Section 65008, and any other State and federal fair housing and planning law.

Specific actions to foster an inclusive community include:

- Implement Programs H1-3-, H1-8, H2-1, H2-2, -H3-1, H3-2, H3-3, H3-4, H3-5, H3-6, and H3-76 to affirmatively further fair housing by facilitating the development of a variety of affordable housing types, addressing housing needs for extremely low income households, households at-risk for displacement, persons with disabilities, and female-headed households.
- Within two years of Housing Element adoption, develop a targeted program to connect lower-income residents with affordable homeownership and rental opportunities within the town, particularly in high resource areas. Increase the number of qualifying households that can access homeownership opportunities utilizing the San Bernardino County homebuyer assistance program by 5 households and the number of qualifying households that can access rental opportunities by 15 households.
- To encourage community conservation, the Town will recruit residents from low resource neighborhoods in central Yucca Valley (delineated to the south by Highway 62, the east by Highway 247 and north and west by Sunnyslope Drive to Shawnee Trail, Sunland Drive to Camino del Cielo Trail, Coyote Trail to Camino del Cielo Trail, Benecia Trail to Fairway Drive, and Pinon Drive to Rockaway Avenue) and northwest Yucca Valley (delineated by Highway 62 to the north and west of Highway 247) to serve on boards, committees, task forces and other local government decision-making bodies during the Town's next local election cycle. To further encourage community participation in community meetings and Town Council hearings, the Town will issue a survey to assess what barriers exist to attending



meetings (e.g., language barriers, meeting times, in-person versus virtual, etc.). This survey will be issued within two years of housing element adoption and made available for at least 30 days. Appoint at least 3 residents from low resource neighborhoods to local boards, committees, task forces, and/or government decision making bodies.

- Meet with school districts within one year of Housing Element adoption to determine what, if any, outside factors impede student performance that can be alleviated, such as stable housing opportunities, childcare opportunities for working parents, and more. If such a need for such a program or specific issues are identified, the Town will pursue solutions, which may include:
  - Reviewing the Development Code to ensure childcare facilities are permitted in close proximity to schools and employment centers;
  - Meeting with developers to identify sites suitable for housing affordable on a teacher salary;
  - Facilitating coordination between school districts and transit agencies to increase the availability of bussing and transportation, as needed, for students to/from school, childcare, or athletic events.
- Post Housing and Urban Development (HUD)
   Office of Fair Housing and Equal Opportunity bulletins and other fair housing materials and posters twice per year in a variety of locations throughout the community, such as the Town Hall, library, post office, and Chamber of Commerce, and post on the Town's website.
- Provide fair housing materials to all appropriate organizations and agencies working to provide low-income housing in the community.

- Annually provide materials to property managers on the benefits of subsidized housing units. Develop an educational program for homeowners and property owners to increase awareness of subsidized housing units in tandem with Program H3-4. The educational program shall include proactive measures to engage the public, such as a booth at citywide public events, holding an educational program for property owners in partnership with the San Bernardino Housing Authority on an annual basis, and identifying community-based partners, such as local realtor groups and/or property owners with tenants supported by subsidized housing assistance currently, to promote subsidized housing assistance to homeowners and property owners. Through these efforts, assist 16 lower income households access rental opportunities with subsidized housing assistance, including 8 households in areas designated as high resource south of Highway 62. -
- Within six months of Housing Element adoption, provide information on the Town's website about affordable homeownership and rental options in the town and update as new opportunities become available. Work with San Bernardino County to establish a training on available resources for Town residents on at least an annual basis, Utilize community-based partners, such as faithbased leaders, to encourage attendance at program trainings. Increase the number of qualifying households that can access homeownership opportunities utilizing the San Bernardino County homebuyer assistance program by 5 households and the number of qualifying households that can access rental opportunities by 15 households.
- Within one year of adoption, meet with Morongo Basin Transit Authority and Omnitrans to identify unmet transit demand, particularly determining if Yucca Valley residents would benefit from frequent, direct



access to San Bernardino Valley. Continue to meet with the Morongo Basin Transit Authority and Omnitrans on an annual basis.

- Within one year of adoption, partner with San Bernardino County to promote CalWorks program to provide assistance for eligible low income families with children to meet basic needs and enter or re-enter the workforce. The Town will increase the effectiveness of these programs for lower income residents and special needs groups, particularly in low resource areas, which may include:
  - Reviewing the Development Code to alleviate constraints on small business establishment so interested residents located in rural areas are able to secure home occupation permits;
  - Engage the County to establish opportunities to provide at least annual events where Town and County staff go to communities (such as the neighborhoods in low resource areas along Highway 62 and in northern Yucca Valley) to connect residents with resources and training.
- Within six months of adoption, create a monitoring program to assess the impacts of the growth of short-term rentals on longterm housing options.

Timing: Milestones specified in program above and ongoing

Responsible Agency: Community Development Department

Funding Source: General Fund; CDBG; HOME (administrative funds related to Yucca Valley)

<u>Quantified Objectives: Identified with the specific activities.</u>

<u>Program H5-4 Update the definition of "family" to be compliant</u> with State law.

Timing: Complete in 2022.

Responsible Agency: Community Development
Department

**Funding Source: General** 

### 3.6 Meeting the RHNA

The Town of Yucca Valley was allocated a RHNA of 75049 housing units divided by income category for the 2021–2029 planning period. The Town is responsible for identifying vacant lands with residential development potential. Higher density housing is typically more affordable to lower and moderate income households, so the Housing Element Land Inventory includes developable vacant sites at a variety of densities. The Town's strategy to address the RHNA is detailed in the policies and programs under Goals H1 and H3.

A variety of land resources will have the potential to comprehensively accommodate the RHNA and help meet the Town's other housing goals. The Town has taken several steps to identify land resources that will exceed the housing development potential assigned in the RHNA. Providing a surplus of sites is important so the Town will not have to amend the land inventory should a large site be rezoned to a nonresidential use during the eight-year planning period.

Vacant land is the Town's critical resource for accommodating the RHNA. Vacant land at a variety of densities facilitates housing development that can meet different affordability targets. As in the previous Housing Element cycle, the C-MU zone provides enough higher density development potential to exceed the lower income RHNA. Several parcels in the R-M-10 zone can accommodate housing to exceed the moderate income RHNA. The town also has an adequate supply of vacant low density sites to exceed the above moderate income need for single-family detached housing. A thorough description of the Land Inventory, including a parcel-by-parcel development potential analysis and maps, is provided in the Housing Technical Report (Appendix A).

Table H-1 provides a summary of the development potential of vacant sites that are readily available for development within the 2021–2029 planning period.



Table H-1 Summary of Land Resources, 2021–2029

Zoning	Acres	Maximum Density	Lower Income Units	Moderate Income Units	Above Moderate Income Units	Total Units
R-L-1	84.7	1	-	-	74	74
R-L-2.5	0.9	2.5	-	-	2	2
R-M-8	9.9	8	-	-	68	68
R-S-2	8.0	2	-	-	14	14
R-S-5	19.0	5	-	-	80	80
R-S-5-Senior	49.8	5	-	-	200	200
R-M-10	21.4	10	-	<del>222</del> 216	-	<del>222</del> 216
C-MU	30.5	40	<del>435</del> 326	111	-	<del>546</del> 437
OTCR	0.6	24	-	11	-	11
OTIC	0.9	30	<u>9</u> 21	-	-	<del>21</del> 9
OTMU	0.8	40	21	5	-	26
Total	N/A	N/A	4 <del>77</del> 356	34 <u>3</u> 9	438	1, <u>137</u> 26 4
RHNA	N/A	N/A	27 <u>2</u> 0	145	33 <u>3</u> 4	7 <u>50</u> 49
Surplus Capacity	N/A	N/A	<del>20<u>84</u>7</del>	<del>204</del> 198	10 <u>5</u> 4	<del>51</del> 387 <del>5</del>

Source: PlaceWorks, 2021.

## 3.7 Quantified Objectives

The goals and policies of the Housing Element are implemented through a variety of programs designed to encourage the maintenance, improvement, development, and conservation of housing and neighborhoods in the community. The Town will also seek to achieve the quantified objectives for major housing activities shown in Table H-2. The quantified objectives for new housing construction correspond to the Town's RHNA. The quantified objectives for rehabilitation are based on Program H2-T6 and the Town's estimate of current rehabilitation need. The quantified objectives for preservation are based on the number of assisted lower income units in the town.

Table H-2 Quantified Objectives by Income Category, 2021–2029

Activity	Extremely Low	Very Low	Low	Moderate	Above Moderate	Total
Construction	<del>77</del> 776	7 <u>8</u> 7	11 <u>7</u> 6	145	33 <u>3<del>5</del></u> 4	7 <u>50</u> 49
Rehabilitation	0	0	1	2	0	3
Preservation	55	55	55	0	0	165

Source: Town of Yucca Valley, 2021.



This page intentionally left blank.

Housing Technical Report

This page intentionally left blank.

## HOUSING TECHNICAL REPORT

## **TABLE OF CONTENTS**

1	In	troduction	1
	1.1	State Requirements	2
	1.2	Public Outreach	2
2	Н	ousing Needs	11
	2.1	Demographic Information	
	2.2	Economic Characteristics	14
	2.3	Housing Characteristics	23
	2.4	Special Needs	32
	2.5	Housing at Risk of Conversion	45
	2.6	Assessment of Fair Housing	47
3	Co	onstraints and Resources	117
	3.1	Nongovernmental Constraints	117
	3.2	Governmental Constraints	123
4	La	and Inventory	165
	4.1	Vacant Land	
5	Pr	evious Housing Element Progress	177

**Attachment: Sites Inventory** 



<b>TABLES</b>		
Table HTR-1	Regional Population Trends	12
Table HTR-2	Age Distribution of Yucca Valley 2018	12
Table HTR-3	Racial and Ethnic Characteristics 2018 in Yucca	
	Valley	
Table HTR-4	Population Projections	14
Table HTR-5	Nonmilitary Employment by Industry 2018 in Yu	
	Valley	
Table HTR-6	Employment Projections	
Table HTR-7	Major Employers in San Bernardino County	
Table HTR-8	Worker Wage Earning in Riverside-San Bernardi	
	Ontario Metropolitan Statistical Area	
Table HTR-9	Worker Commuting Patterns in Yucca Valley	
Table HTR-10	San Bernardino County Area Median Income	
Table HTR-11	Income Distribution by Household 2018 in Yucc	
T           T   40	Valley	
Table HTR-12	Housing by Units 2019	
Table HTR-13	Housing Unit Growth Projections	
Table HTR-14	Age of Housing Stock in Yucca Valley 2018	
Table HTR-15	Housing Problems for All Households	
Table HTR-16	Household by Tenure	
Table HTR-17	Vacancy Rates	
Table HTR-18	Overcrowded Housing Units 2018	
Table HTR-19	Affordability Analysis, 2021	
Table HTR-20	Median Sales Price	
Table HTR-21	Average Rental Rates in Yucca Valley	32
Table HTR-22	Senior Households in Yucca Valley in 2018	33
Table HTR-23	Senior Households by Income Group	
Table HTR-24	Disability by Employment Status	35
Table HTR-25	Person with Disabilities by Disability Type 2018	
	Yucca Valley	
Table HTR-26	Developmentally Disabled Residents by Residen	
	Type 2019	
Table HTR-27	Female-Headed Households 2018 in Yucca Valle	•
Table HTR-28	Household Size by Tenure	
Table HTR-29	Homeless Population in Yucca Valley	41
Table HTR-30	Assisted Units in Yucca Valley	
Table HTR-31	Factors That Contribute to Fair Housing Issues	.111
Table HTR-32	General Plan Land Use Categories Permitting	
	Residential Uses	
Table HTR-33	Residential Uses Permitted by Zone	.127

## HOUSING TECHNICAL REPORT

Table HTR-35	Specific Plan Land Use Categories Permitting Residential Use	122
Table HTR-36	Old Town Specific Plan Standards	
Table HTR-37	Application Deposits	
Table HTR-38	Residential Development Fees	
Table HTR-39	Proportion of Ratio of Planning Fees to Estimate	
Table TTTC-33	Total in Overall Development Cost for a Typical	-u
	Residential Development	. 164
Table HTR-40	Regional Housing Needs Assessment	
Table HTR-41	Land Inventory Development Potential	
	Summary	. 166
Table HTR-42	2014–2021 Housing Element Progress	. 179
FIGURES		
Figure HTR-1	HCD/TCAC Map 2021	52
Figure HTR-2	HCD/TCAC Map 2020	53
Figure HTR-3	Diversity Index 2010	58
Figure HTR-4	Diversity Index 2018	59
Figure HTR-5	Median Income	61
Figure HTR-6	Female-Headed Households 2019	63
Figure HTR-7	Population with a Disability 2014	65
Figure HTR-8	Population with a Disability 2019	66
Figure HTR-10	Job Proximity Index 2017	71
Figure HTR-11	Renter Overpayment 2014	74
Figure HTR-12	Renter Overpayment 2019	75
Figure HTR-13	Vacant Land Inventory, Town Scale	. 173
Figure HTR-14	Vacant Land Inventory, West Side Inventory	
	Scale	. 174
Figure HTR-15	Vacant Land Inventory, Central Inventory Scale.	. 175
Figure HTR-16	Vacant Land Inventory, East Side Inventory Scale	e176
CHART		
Chart HTR-1	Units and Site Acreage by 2021 TCAC/HCD	
	Opportunity Map Category	
Chart HTR-2	Units and Site Acreage by Median Income	
Chart HTR-3	Percent Racial/Ethnic Population, Unit Count, ar	
	Site Acreage by 2021 TCAC/ HCD Opportunity I	
a	Category	
Chart HTR-4	Unit Count and Site Acreage by Percent Female	
Chart LITE 5	Headed Households	
Chart HTR-5	Unit Count and Site Acreage by Population with Disability	
Chart UTD_6	Unit Count and Site Acreage by Joh Provinity	



This page intentionally left blank.

# 1 INTRODUCTION

The State of California recognizes that an adequate supply of affordable housing for all income levels is a fundamental need for all communities. To achieve that goal, it is critical that local governments share in the responsibility of implementing solutions to address local and regional housing needs. To that end, California local governments are required to prepare a housing element (or housing chapter of the General Plan) with a coordinated and comprehensive strategy that specifies how the community will plan for its housing needs and promote the production of safe, decent, and affordable housing, a priority of both state and local governments.

The detailed statutory requirements for preparing a housing element are codified in the California Government Code (Sections 65580–65589). As stated therein, the housing element must contain an identification and analysis of its existing and projected housing needs; an analysis of the various governmental and nongovernmental constraints to meeting that need; and a series of goals, policies, and scheduled programs to further the development, improvement, and preservation of housing.

The housing element is an eight-year plan for the 2021–2029 period. This differs from other general plan elements, which have a longer time horizon and/or fewer review requirements by State agencies. During the general plan time horizon, the housing element will need to be updated multiple times. The housing element serves as an integral part of the general plan but is updated more frequently to ensure its relevancy, accuracy, and compliance with State law. The housing element contains the Town's plan to address identified housing needs through housing goals, policies, and programs.

The Yucca Valley Housing Element is supported by the Housing Technical Report—a reference document that contains a description of the town's housing needs, potential constraints to development, and existing vacant land resources to meet local needs. The Technical Report is organized into five sections:

- Introduction. The statutory authority and requirements for the Housing Element and an overview of the public outreach process.
- Housing Needs. Assessment of demographic, housing, economic, and special needs characteristics in the Town of Yucca Valley.



- Housing Constraints and Resources. Evaluation of existing governmental, market, and environmental constraints and resources that pertain to the development, preservation, and conservation of housing in Yucca Valley.
- Land Inventory. Analysis of vacant sites that are available to be developed for residential use during the 2021–2029 planning period.
- Previous Housing Element Progress. Summary of progress toward implementing the goals, policies, and programs in the 2014–2021 Housing Element.

### 1.1 State Requirements

The California Legislature has identified the attainment of a decent home and suitable living environment for every resident as a major housing goal. Recognizing the important role of local planning programs in pursuing this goal, the legislature has mandated that all cities and counties prepare housing elements as part of their comprehensive general plans. Section 65302(c) of the Government Code sets forth the specific components to be contained in a community's housing element.

State law establishes a schedule for updates to housing elements to reflect a community's changing housing needs. A critical measure of compliance with State housing element law is the ability of a jurisdiction to accommodate its share of the regional housing construction need. The Town of Yucca Valley is part of the six-county Southern California Association of Governments, which adopted a Regional Housing Needs Plan on March 4, 2021. This plan covers the period from October 2021 through October 2029.

## 1.2 General Plan Consistency

State law requires the Housing Element to contain a statement of "the means by which consistency will be achieved with other General Plan elements and community goals" (GC § 65583[c][6][B]). There are two aspects of this analysis: 1) an identification of other General Plan goals, policies, and programs that could affect implementation of the Housing Element or that could be affected by the implementation of the Housing Element, and 2) an identification of actions to ensure consistency between the Housing Element and affected parts of other General Plan elements.

The Town is concurrently updating the Safety Element of the General Plan, and it will be consistent with the Housing Element Update. The Town is not required under State law to complete a stand alone Environmental Justice Element. This Housing Element Update is consistent with the adopted 2035 General Plan. If amendments are needed, the Housing Element will be amended to be consistent with the existing elements. In the future the Town will continue to ensure that the Housing Element's goals and policies are consistent with—and supported by—goals and policies in the other elements, amending the Housing Elements or other elements as necessary to maintain consistency. If any disadvantaged communities are identified in the Town, the Town will amend the Land Use and Housing elements.

### 1.21.3 Public Outreach

California law requires that local governments include public participation as part of the housing element. Specifically, Government Code Section 65583(c)(7) states "that the local government shall make a diligent effort to achieve public participation of all economic segments of the community in the development of the housing element, and the program shall describe this effort."

The following section describes the Town's efforts to engage all segments of the community during the preparation of the updated Housing Element, including the individuals, organizations, and agencies with which the Town consulted; the methods of community outreach; and a summary of comments received and how these comments have been addressed. All segments of the community were encouraged by the Town to participate in the preparation of the Housing Element through a combination of an email blast (sent in the May 14th Issue of the Community Update to 4,756 recipients), general public notices published in local newspapers, or posted to the Spotlight section on the Town's website, and direct contacts by email with organizations serving low-income and special needs groups. The Town invited representatives of these groups to attend the public workshop on the Housing Element.

#### Consultations

In April through July 2021, five consultations were conducted with stakeholders to offer opportunities for each of them to provide one-on-one input. Representatives from the following stakeholders were interviewed:

Desert Arc on April 30, 2021



- East Valley Steering Committee on May 6, 2021
- Morongo Basin Unity Home on April 29, 2021
- Housing Authority of the County of San Bernardino on July 20, 2021
- Inland Fair Housing and Mediation Board on July 23, 2021

In each of the consultations, the stakeholders were asked some or all of the following questions, depending on the type of organization interviewed:

- What services do you currently provide?
- What are your organization's funding sources (federal funds, EDHSA funds, grants from foundations, donations, etc.)?
- What are the 3 top opportunities you see for the future of housing in this jurisdiction? What are your 3 top concerns for the future of housing in this jurisdiction?
- What types of housing types do your clients prefer? Is there
  adequate rental housing in the community? Are there
  opportunities for home ownership? Are there accessible
  rental units for seniors and persons with disabilities?
- What are the biggest barriers to finding affordable, decent housing? What are the unmet housing needs in this jurisdiction?
- How would you characterize the physical condition of housing in this jurisdiction? What opportunities do you see to improve housing in the future?
- How many homeless individuals are in the jurisdiction? Is the Point-In-Time count accurate?
- What factors limit or deny civil rights, fair housing choice, or equitable access to opportunity? What actions can be taken to transform racially and ethnically concentrated areas of poverty into areas of opportunity (without displacement)? What actions can be taken to make living patterns more integrated and balanced?
- How has COVID affected the housing situation?

Through these interviews, the stakeholders expressed concerns over current challenges and barriers to housing in the town. These included lack of affordable housing and heightened displacement risk for lower-income households and fixed-income households (including seniors) as housing costs rise with increased tourism. In addition, stakeholders noted that there is a lack of rental properties, and existing rentals often do not accept Section 8 Housing Choice Vouchers, are old or in disrepair, and are inaccessible by public transit.

With regard to fair housing choice and equitable access to opportunity, the Inland Fair Housing and Mediation Board (IFHMB) identified that the lack of affordable housing in the largest unmet housing need, including affordable housing appropriate for persons with disabilities. Available affordable housing is often older and in need of rehabilitation and requesting rehabilitation can result in fair housing complaints. IFHMB additionally reported that the limited access to public transportation in Yucca Valley deprives residents access to resources. In particular, Yucca Valley residents have limited access to fair housing education, legal services, and fair housing service providers.

However, the stakeholders also identified several opportunities to address these concerns moving forward. The stakeholders discussed potential partnerships between the Town and affordable housing developers, opportunities for shared housing, and a refurbished mobile home park for lower-income households. In light of the COVID-19 pandemic, stakeholders identified an increased risk of evictions, despite the eviction moratorium, due to the trend of increasing home sales in the area.

#### Workshop

A virtual public workshop was held on May 25, 2021, at 6 p.m. on Zoom, an online video/audio conference platform, due to COVID-19 pandemic health concerns. In addition, some community members attended the meeting in person at the Yucca Valley Community Center. English and Spanish versions of the workshop flyer and presentation were published on the Town website and made available for pick up at various locations throughout the town. Spanish translation was also available at the workshop. No attendees utilized the translation services at the workshop The meeting was hosted jointly with a Town Planning Commission meeting to bolster attendance. Five planning commissioners and over nineteen community members joined, including a representative from the Morongo Basin Aligning Resources



Challenging Homelessness (ARCH). The Town presented information on the following topics:

- Housing Element Requirements and the Importance of Compliance
- New Legislation
- Regional Housing Needs Allocation (RHNA)
- Schedule
- Question and Answer

Four meeting attendees and all five planning commissioners commented or asked questions. Input received at the meeting was generally focused on making housing affordable and preserving existing open space by focusing on infill development of denser, multifamily housing. The public and planning commissioners were also interested in seeking balance between Airbnb's impact on housing for local residents with the economic revenue brought in by the associated tourism. Other comments cited the need to keep regulatory costs low to encourage housing development, acknowledged that Yucca Valley's median income is lower than the countywide median income, and asked the Town to consider the needs of the homeless population. Mobile home parks and tiny homes were both referenced as potential solutions to homelessness in Yucca Valley. Questions at the meeting included:

- Are newly constructed single-family units considered above moderate income units unless otherwise specified?
- Are there specific grants that the Town can use to help developers construct affordable housing units?
- Are short-term vacation rentals evaluated as a potential barrier to housing as part of the Housing Element Update?

#### Hearings

On Tuesday, August 10, 2021, the Town held a virtual public meeting at its regularly-scheduled joint Planning Commission and Town Council Hearing. Approximately 14 community members attended the meeting virtually, and 20 people attended in person. The Planning Commission and Town Council discussed the General Plan Draft Housing, Safety, and Open Space & Conservation Elements. They had questions about limiting development in the Very High Fire Hazard Severity Zone, the age of the housing stock, the barriers to housing development in Yucca Valley, the implications of

supportive housing ministerial review, the implementation timeline for Program H1-1, accessory dwelling units (ADUs) in relation to the RHNA, and funding available to support affordable housing development. Public commenters asked the following questions and comments:

- If the RHNA was 930 units in the previous Housing Element, and only one-sixth of those units were actually developed during that planning period, does that indicate that one-sixth of the 75049 units allocated to the Town for this planning period will be developed? Were all of the vacant sites in the previous Housing Element's site inventory included in the updated site inventory?
- Do any of the identified sites qualify as Surplus Land under AB-1486 Surplus Land Act of 2020?
- What process will the Town be using to make identified land available to qualified affordable housing developers, and is there a timeline?
- Town of Yucca Valley should continue to preserve, protect and save the Joshua Trees when building new homes. Please include public opinions about the future acquisition of land for these projects.
- The rising cost of housing, caused by short-term vacation rentals, indicates that we need affordable housing for people who have a low income and to address our homeless population.

The Planning Commission and Town Council then provided direction to staff to submit the draft to HCD.

On February 22, 2022, the Town presented the adoption draft of the Housing Element to the Planning Commission. The Town highlighted the changes to the Housing Element since the Planning Commission had seen the draft in Summer 2021. The Planning Commission had questions about how the Town treats Joshua Trees on parcels in the Land Inventory. Commissioners were supportive of the changes to residential uses in commercial zones, as updated in the Housing Element. The Planning Commission reviewed the element and recommended it for approval by the Town Council.

On April 5, 2022, the Town brought the adoption draft of the Housing Element to the Town Council. The Town Council asked how the Town can encourage multi-family developments in Yucca Valley in the future, which Town staff clarified are addressed in programs



in the Housing Element. Councilmembers also asked about the environmental protections for Joshua Trees and if there are other communities in California providing attractive, deed-restricted housing for seniors. One councilmember was supportive of Program H3-4, which educates property owners to increase awareness of Section 8 housing assistance. The Town Council adopted the Housing Element unanimously per Resolution 22-15.

#### Response to Input Received

The Town received four comment letters on the public draft Housing Element from members of the community. They requested that the Housing Element Update address constraints to housing development imposed by short-term vacation rentals, the development standard constraints on single-family residential development, the lack of available rental housing, and supportive services for persons experiencing homelessness. The draft Housing Element was reviewed before the revised draft was submitted to HCD for review to confirm that the policies and programs address the commenters' concerns.

The Town received three comment letters on the version of the Housing Element submitted to HCD for review. The specific comments and Town's response are listed below:

- One commenter requested that the Town remove unnecessary building regulations. The Town regulates buildings with the 2019 California Building Code with amendments necessary to accommodate local climactic, geological, and topographic conditions. The California Building Code is enforced by the California Department of General Services and this is consistent with building regulations in other jurisdictions.
- Two comments indicated that the Town reverse the zoning on single-family residential lots and industrial use lots that were rezoned from multi-family residential uses in the 2014 General Plan Update. In 2014, the Town designated some areas for single-family zoning in order to preserve hillside views and natural habitat based on feedback from community.
- One comment asked that the Town rezone commercial properties to be mixed use. The Town underwent a major rezoning of sites in 2014 with the General Plan Update, which was informed by significant public outreach, to zone adequate sites to allow both commercial and residential

- uses on the same site. In addition, the Town promotes concentration of higher-density residential uses in zones that also allow commercial uses as part of Program H2-1.
- A comment recommended that the Town increase the Community Development Department staff to increase the approval of new development projects. The Town operates with limited resources and does not have sufficient budget to hire additional staff at this time.
- One commenter asked that the Town educate the community about the accessory dwelling unit (ADU) approval process. Program H1-3 enacts the Town to promote the opportunity to develop ADUs through actions such as updating the Town Code and educating the public.
- A comment asked that the Town provide more affordable housing, including rentals, in the community. Programs H3-1 through H3-7 in this Housing Element support affordable housing opportunities, including creation of affordable rental housing, in Yucca Valley.
- One commenter requested that the Town remove requirements for a geologic survey on land within the earthquake fault zone to reduce the cost of development. The Town requires this survey to ensure that new development is safe, and this requirement should not be removed.

### Circulation of the Housing Element

The public draft Housing Element was made available on the Town website on July 23, 2021. The Town notified stakeholders of its availability including the Hi-Desert Water District and all organizations contacted for consultations during the Housing Element update.



This page intentionally left blank.

#### 2 **HOUSING NEEDS**

#### **Demographic Information** 2.1

This section of the Housing Element provides the demographic basis for the analysis that follows. The information provided below is primarily based on data workbook prepared by the Southern California Association of Governments (SCAG), which relies on data reported by American Community Survey (ACS), California Department of Finance (DOF), California Economic Development Department, U.S. Department of Housing and Urban Development (HUD) Comprehensive Housing Affordability Strategy (CHAS), and the Department of Agriculture Agricultural Census. Where more current information is available, it has been provided. Please note that numbers for the same type of data (e.g., households) may not exactly match in different tables and sections because of the different data sources and samples used.

#### **Population Growth**

The town's population was 16,865 in 2000 and increased to 20,700 persons in 2010. Based on California DOF population estimates, the population of the town increased to 22,236 in 2020, an increase of 7.4 percent over 10 years and an estimated annual growth rate of 1.4 percent during those 10 years. As a point of comparison, the SCAG region grew from a population of 18,051,534 in 2010 to 19,021,787 in 2020, an increase of 5.4 percent for that 10-year period.

As shown in Table HTR-1, Yucca Valley's population growth rate (6.7) percent) exceeded the growth rate for San Bernardino County, which only saw a growth of 5.8 percent from 2010 to 2018. According to DOF's modeling, Twentynine Palms and Yucaipa had the largest growth since 2010; each had a growth rate of 7.3 percent. Conversely, Big Bear Lake grew by less than 100 residents since 2010, a growth rate of 3.2 percent. Overall, Yucca Valley and its neighboring jurisdictions experienced limited growth since 2010, similar to San Bernardino County as a whole.



Table HTR-1 **Regional Population Trends** 

Age	2010	2018	% Change
Yucca Valley	20,700	22,082	6.7%
Twentynine Palms	25,048	26,872	7.3%
Yucaipa	51,367	55,138	7.3%
Big Bear Lake	5,019	5,178	3.2%
San Bernardino County	2,035,210	2,152,845	5.8%

Source: E-5 2010 and 2018 Population and Housing Estimates for Cities, Counties, and the State, January 2011-2020, with 2010 Benchmark.

#### Age Distribution

Yucca Valley's residents had a median age of 44 years in 2018. The table below illustrates the number of persons in various age ranges and the percentage of total population for each group. As shown in the table, the town's population is primarily composed of adults between 25 and 54 years (33.7 percent) and seniors aged 65 and over (33.5 percent). Senior residents have special needs when it comes to housing; often they need a low maintenance home with access to public transportation. Options for senior residents are discussed further in the Special Needs section.

Table HTR-2 Age Distribution of Yucca Valley 2018

Age	Number	% of Total Population
0–19 years	5,437	23.7%
20–24 years	708	3.1%
25–54 years	7,715	33.7%
55–64 years	1,365	6.0%
65–84 years	7,204	31.4%
85+ years	479	2.1%
Total	22,908	100.0%
Median Age	44	N/A

Source: 2014-2018 ACS Data, Table S0101.

#### Race and Ethnicity

While the majority of Yucca Valley residents self-identify as white, the community is becoming more diverse. Nearly 20 percent of Yucca Valley's population identified their ethnicity as being from Hispanic origin. The greatest change in race between 2010 and 2018 was the increase of residents identifying as black, which increased from 3.2 to 4.9 percent. The following table illustrates the estimated racial and ethnic makeup of the town for 2018.

Table HTR-3 Racial and Ethnic Characteristics 2018 in Yucca Valley

Race	Number	% of Total Population
Race		
White	17,860	82.9%
Black or African American	1,059	4.9%
Asian	252	1.2%
American Indian & Alaska Native	323	1.5%
Native Hawaiian & Other Pacific Islander	48	0.2%
Some Other Race	1,109	5.1%
Two or More Races	892	4.1%
Total*	21,543	100.0%
Ethnicity		
Hispanic Origin*	4,121	19.1%

Source: 2014-2018 ACS Data, Table DP05. \*Hispanic Origin not included in the total.

#### Household Size

The town's average household size was 2.32 persons in 2010. By 2020, the Department of Finance estimates that there are on average 2.51 persons per household, expressed as the population to housing unit ratio. Household size is important because it influences the type and size of housing stock needed to meet the needs of the population.



#### **Population Projections**

According to SCAG projections, Yucca Valley's population is estimated to grow to 25,800 in 2045, an increase of 20.6 percent since 2016. Table HTR-4 shows that this translates to an annual growth rate of 0.7 percent over the time period. Yucca Valley is expected to have the slowest growth rate of other nearby jurisdictions in San Bernardino County. Yucaipa and Big Bear Lake are projected to grow by at least a third of their 2016 population, with Yucaipa expected to grow by nearly 40 percent. Twentynine Palms does not exceed the County's expected growth rate (31.5 percent) but is expected to grow by over a quarter. In 2019, the Town reported that the area experienced an unusual level of growth which has been attributed to the COVID-19 pandemic. It is unclear at this time whether the population increase will be temporary or sustained in the long term.

Table HTR-4
Population Projections

Jurisdiction	2016	2045	Percent Change
Yucca Valley	21,400	25,800	20.6%
Twentynine Palms	26,500	33,300	25.6%
Yucaipa	53,800	75,200	39.7%
Big Bear Lake	4,900	6,600	34.7%
San Bernardino County	2,141,000	2,815,000	31.5%

Source: SCAG RTP/SCS, 2020, Table 14. 2016-2045.

#### 2.2 Economic Characteristics

### **Employment**

In 2010, a total of 8,367 persons residing in the Town of Yucca Valley were employed. The education, social services, or health care, and retail trade industries were the two largest employment sectors in town. By 2018, the labor force had decreased to 7,910 total employed residents. Of the residents in the civilian labor force, 30 percent were employed in education, health or social services; 15 percent were employed in retail trade; and 9.2 percent were employed in arts, entertainment, and recreation, and accommodation and food services industry. Table HTR-5 provides a breakdown of nonmilitary employment by industry.

Table HTR-5 Nonmilitary Employment by Industry 2018 in Yucca Valley

Industry	Number	% of Total
Agriculture, Forestry, Fishing and Hunting, and Mining	-	0.0%
Construction	571	7.2%
Manufacturing	321	4.1%
Wholesale Trade	83	1.0%
Retail Trade	1,188	15.0%
Transportation and Warehousing, and Utilities	331	4.2%
Information	199	2.5%
Finance and Insurance, Real Estate, and Rental and Leasing	394	5.0%
Professional, Scientific, and Management, and Administrative and Waste Management Services	592	7.5%
Educational Services, and Health Care and Social Assistance	2,371	30.0%
Arts, Entertainment, and Recreation, and Accommodation and Food Services	728	9.2%
Other Services, except Public Administration	524	6.6%
Public Administration	608	7.7%
Total	7,910	100.0%

Source: ACS 2014-2018 5-year estimates using groupings of 2-digit NAICS codes.

## **Employment Projections**

Table HTR-6 shows the SCAG job forecasts for Yucca Valley in 2040 compared to the 2016 baseline total employment figures used in the SCAG Regional Transportation Plan/Sustainable Communities Strategy (RTP/SCS). From 2016 to 2040, Yucca Valley is expected to add 4,000 jobs, a 58 percent increase from 2016. Yucca Valley's employment growth rate exceeds San Bernardino County as a whole and will be similar to the growth projected for Yucaipa. Twentynine Palms has the highest growth rate; its job forecast is expected to grow by nearly 100 percent.



Table HTR-6 Employment Projections

Jurisdiction	2016	2045	Percent Change
Yucca Valley	6,900	10,900	58.0%
Twentynine Palms	4,400	8,600	95.4%
Yucaipa	10,800	17,600	63.0%
Big Bear Lake	4,700	5,800	23.4%
San Bernardino County	791,000	1,064,000	34.5%

Source: SCAG RTP/SCS, 2020, Table 14. 2016-2045.

### **Major Employers**

Table HTR-7 shows the major employers in San Bernardino County. The largest employers are the Loma Linda Health Board and Loma Linda University Health Center, both located in Loma Linda, and Ontario International Airport in Ontario, which each employ between 5,000 and 9,999 employees. None of the largest employers are in Yucca Valley.

Table HTR-7 Major Employers in San Bernardino County

Employer Name	Location	Industry	Number of Employees
Amazon Fulfillment Center	Redlands	Mail Order Fulfillment Service	1,000-4,999
Amazon Fulfillment Center	San Bernardino	Mail Order Fulfillment Service	1,000-4,999
Arrowhead Regional Medical Center	Colton	Hospitals	1,000-4,999
Bear Mountain	Big Bear Lake	Skiing Centers & Resorts	1,000-4,999
Big Bear Mountain Resorts	Big Bear Lake	Resorts	1,000-4,999
Burlington Distribution Center	San Bernardino	Distribution Services	1,000-4,999
California State University San Bernardino	San Bernardino	Schools-Universities & Colleges Academic	1,000-4,999
Community Hospital-San Bernardino	San Bernardino	Hospitals	1,000-4,999
Environmental Systems Research	Redlands	Geographics Information Systems	1,000-4,999
FedEx Ground	Bloomington	Delivery Service	1,000-4,999
Inland Empire Health Plan	Rancho Cucamonga	Health Plans	1,000-4,999
Mountain High Ski Resort	Wrightwood	Skiing Centers & Resorts	1,000-4,999
Ontario Montclair School District	Ontario	School Districts	1,000-4,999
Patton State Hospital	Patton	Hospitals	1,000-4,999
Redlands Community Hospital	Redlands	Hospitals	1,000-4,999
San Antonio Regional Hospital	Upland	Hospitals	1,000-4,999
San Bernardino County School	San Bernardino	Schools & Educational Services NEC	1,000-4,999
San Bernardino County Sheriff	San Bernardino	County Government-General Offices	1,000-4,999
St Bernardine Medical Center	San Bernardino	Hospitals	1,000-4,999
St Mary's Medical Center	Apple Valley	Hospitals	1,000-4,999
Transportation Department	San Bernardino	Government Offices-State	1,000-4,999
YRC Freight	Bloomington	Trucking-Motor Freight	1,000-4,999
Loma Linda University Medical Center	Loma Linda	Hospitals	5,000-9,1000
Ontario International Airport	Ontario	Airports	5,000-9,1000
Loma Linda University Health Board	Loma Linda	University/College Governing Body/ Regent/Trustee	5,000-9,999

Source: EDD Labor Market Information, San Bernardino County, 2021.



#### Worker Earnings

As shown in Table HTR-8, the State Economic Development Department produces occupational employment and wage data for the Riverside-San Bernardino-Ontario Metropolitan Statistical Area, which includes Yucca Valley as part of the larger region. When comparing annual incomes to the median San Bernardino County income in 2021 for a family of four of \$75,500 (see Table HTR-10), only six of the occupational groups exhibited in Table HTR-8 offer mean annual salaries above this median income.

Of the 22 occupational groups, the highest mean annual salaries are in the management occupations and legal occupations at \$113,451 and \$109,895, respectively. The lowest mean annual salary is in the farming, fishing, and forestry occupation, which earns \$26,322 annually.

Table HTR-8 Worker Wage Earning in Riverside-San Bernardino-Ontario Metropolitan Statistical Area

Statistical Area	May 2017	Mean	Mean
Occupational Title	Employment	Hourly	Annual
Total occupations	<b>Estimates</b> 1,435,200	<b>Wage</b> \$23.27	<b>Salary</b> \$48,414
Management Occupations	60,090	\$54.54	\$113,451
Business and Financial Operations	00,090	φ <b>υ4.</b> υ4	φ113, <del>4</del> 31
Occupations	51,410	\$32.97	\$68,575
Computer and Mathematical Occupations	14,740	\$37.86	\$78,739
Architecture and Engineering Occupations	14,510	\$40.49	\$84,203
Life, Physical, and Social Science Occupations	8,180	\$37.47	\$77,927
Community and Social Services Occupations	21,160	\$26.86	\$55,871
Legal Occupations	5,630	\$52.88	\$109,985
Education, Training, and Library Occupations	99,050	\$30.23	\$62,878
Arts, Design, Entertainment, Sports, and Media Occupations	10,910	\$24.56	\$51,088
Healthcare Practitioners and Technical Occupations	75,620	\$44.17	\$91,880
Healthcare Support Occupations	31,050	\$17.21	\$35,796
Protective Service Occupations	36,270	\$26.18	\$54,455
Food Preparation and Serving-Related Occupations	142,940	\$13.06	\$27,166
Building and Grounds Cleaning and Maintenance Occupations	44,470	\$15.41	\$32,062
Personal Care and Service Occupations	81,210	\$13.11	\$27,279
Sales and Related Occupations	150,070	\$18.59	\$38,677
Office and Administrative Support Occupations	215,150	\$18.70	\$38,886
Farming, Fishing, and Forestry Occupations	6,860	\$12.65	\$26,322
Construction and Extraction Occupations	72,400	\$26.45	\$55,015
Installation, Maintenance, and Repair Occupations	55,820	\$24.31	\$50,573
Production Occupations	81,760	\$17.72	\$36,858
Transportation and Material Moving Occupations	155,890	\$18.07	\$37,580

Source: EDD Occupational Employment (May 2017) & Wage (2018 - 1st Quarter) Data.



#### **Commuting Patterns**

Commute distance is an important factor in housing need and affordability and is also an indicator of jobs/housing balance. Communities with extended commute distances (60 minutes or more) generally have a poor jobs/housing balance, while those with shorter average commutes tend to have a strong jobs/housing balance. The burden of the additional costs associated with extended commuting disproportionately affects lower-income households, who must spend a larger portion of their overall income on fuel and vehicle maintenance. This in turn affects a household's ability to find decent, affordable housing. Table HTR-9 indicates that most of Yucca Valley residents travel less than 30 minutes from home to work, and about 10 percent travel an extended amount of time (60 or more minutes). The number of employed persons in Yucca Valley (7,617) divided by the number of households (8,895) shows that while there is less than one job for each household, the ratio is close to one (0.86:1). This analysis indicates that many of the jobs are within 20 miles of the town and that there is a relatively strong jobs/housing balance, meaning that the available jobs are within relatively close distance to the employees' places of residence, and commuting does not place a large financial burden on the majority of town residents. While commuting does not pose an issue for the majority of residents, access to low wage jobs attainable for residents who did not attain college-level degrees remains an issue for much of Yucca Valley, as shown in Figure HTR-10. Overall Yucca Valley has a relatively strong jobs/housing balance; however, the available jobs are not attainable for all residents, creating areas of limited economic mobility within Yucca Valley.

Table HTR-9 Worker Commuting Patterns in Yucca Valley

Time	Number	% of Total Population
Total:	7,617	100.0%
Less than 5 minutes	425	5.6%
5 to 9 minutes	1,166	15.3%
10 to 14 minutes	1,901	25.0%
15 to 19 minutes	567	7.4%
20 to 24 minutes	574	7.5%
25 to 29 minutes	48	0.6%
30 to 34 minutes	645	8.5%
35 to 39 minutes	324	4.3%
40 to 44 minutes	361	4.7%
45 to 59 minutes	862	11.3%
60 to 89 minutes	489	6.4%
90 or more minutes	255	3.3%

Source: 2014-2018 ACS, Table B08303.

#### Household Income

Household income is one of the most important factors affecting housing opportunity since it determines a household's ability to purchase or rent housing and balance housing costs with other necessities. Income levels vary considerably among households, affecting household choices regarding tenure, location, and housing type. While higher-income households have more discretionary income to spend on housing, low- and moderate-income households are limited in the range of housing that they can afford. Typically, as the income of households decreases, the incidence of cost burden/overpayment and overcrowding increases.

For the purpose of evaluating housing affordability, housing need, and eligibility for housing assistance, income levels are defined by guidelines adopted each year by the California Department of Housing and Community Development (HCD). For San Bernardino County, the area median income (AMI) for 2021 is \$77,500 according to HCD's annual Income Limits report, as shown in Table HTR-10.



Table HTR-10 San Bernardino County Area Median Income

Income	1	2	3	4	5	6
Category	Person	Person	Person	Person	Person	Person
Extremely Low Income	\$16,600	\$19,000	\$21,960	\$26,500	\$31,040	\$35,580
Very Low Income	\$27,650	\$31,600	\$35,550	\$39,500	\$42,700	\$45,850
Low Income	\$44,250	\$50,600	\$56,900	\$63,200	\$68,300	\$73,350
Median Income	\$54,250	\$62,000	\$69,750	\$77,500	\$83,700	\$89,900
Moderate Income	\$65,100	\$74,400	\$83,700	\$93,000	\$100,450	\$107,900

Source: 2021 HCD income limits.

According to the Table HTR-11, approximately two-thirds of Yucca Valley homeowners earn less than the median income for a four-person household (\$77,500) in San Bernardino County. One-third of homeowners earn up to \$25,000 and are considered extremely low income for a four-person household. Similarly, over one-third of Yucca Valley renting households are extremely low income, earning less than \$25,000. Nearly 75 percent of renting households earn less than the median income for a four-person household. Above moderate income households (earning more than \$93,000 for a four-person household) represent more of the owner-occupied households than renting households: approximately 23 percent of homeowners are known to earn more than \$93,000, while only 9 percent of renting households fall in the same income category.

Table HTR-11 Income Distribution by Household 2018 in Yucca Valley

	Number of Households				
Income	Owner Oc	cupied	Renter Occupied		
income	Number   % of   Total		Number	% of Total	
\$0-\$10,000	409	7.1%	349	11.2%	
\$10,000-\$14,999	205	3.6%	422	13.5%	
\$15,000-\$24,999	1025	17.8%	388	12.4%	
\$25,000-\$34,999	524	9.1%	342	10.9%	
\$35,000-\$49,999	742	12.9%	534	17.1%	
\$50,000-\$74,999	866	15.0%	287	9.2%	
\$75,000-\$99,999	656	11.4%	523	16.7%	
\$100,000-\$149,000	925	16.0%	220	7.0%	
\$150,000+	414	7.2%	64	2.0%	
Total	5,766		3,129		

Source: ACS 2014-2018, Table B25118.

## 2.3 Housing Characteristics

#### **Housing Mix**

Yucca Valley has traditionally been a single-family residential community. In 2019, nearly 80 percent of the town's housing stock was single-family detached units. Recent specific plans and updated land uses in the 2014 General Plan encourage a greater variety of housing types, including apartments and senior housing. As the Town seeks opportunities to develop and grow, clustered residential uses with higher densities may be implemented to minimize impacts to natural open space areas. Table HTR-12 describes the types of units found in town in 2019.



Table HTR-12 Housing by Units 2019

Housing Type	Number	% of Total
Single-Family Detached	7,552	77.2%
Single-Family Attached	299	3.1%
Multifamily 2 to 4 Units	702	7.2%
Multifamily 5 Units Plus	470	4.8%
Mobile Home	756	7.7%
Total	9,779	100%

Source: SCAG Housing Element Data. Department of Finance, E-5 Population and Housing Estimates for Cities, Counties, and the State – January 2010-2019.

#### **Housing Unit Projections**

The SCAG Detailed Modeling Projections for 2045 updated projections for population, households, and jobs for 2045 for low-, mid-, and high-growth scenarios, using 2016 as a baseline for comparison. Table HTR-13 reports the midgrowth scenario as a 29.8 percent increase in housing units in Yucca Valley, from 8,400 in 2016 to 10,900 housing units in 2045. This prediction is consistent with Yucca Valley's current positioning as supplying employees to major employers in San Bernardino County. None of the major employers are in the town limits. The Yucca Valley housing unit growth rate is lower than the expected growth rate of similar cities and of San Bernardino County as a whole. Twentynine Palms is expected to have the highest housing unit growth rate (40.5 percent), followed closely by Yucaipa (39.6 percent).

Table HTR-13 Housing Unit Growth Projections

Jurisdiction	2016	2045	Percent Change
Yucca Valley	8,400	10,900	29.8%
Twentynine Palms	8,400	11,800	40.5%
Yucaipa	18,700	26,100	39.6%
Big Bear Lake	2,100	2,800	33.3%
San Bernardino County	630,000	875,000	38.8%

Source: SCAG RTP/SCS, 2020, Table 14.

### Age of Housing Stock

One measure of housing condition is age. Safe and attractive housing improves the town's image and quality of life for its residents. Older housing can be costly to maintain and may require replacement. Table HTR-14 shows the number of units, by year built, in the town. Currently (2018), 5,361 units, or 53.8 percent of the housing stock is between 30 and 50 years old. Units constructed 30 years ago often require minor rehabilitation to comply with new safety standards and repair signs of inadequate maintenance. About 13.9 percent of the town's homes are 50 years or older. Homes built over 50 years ago are more likely to be in need of substantial rehabilitation.

Table HTR-14

Age of Housing Stock in Yucca Valley 2018

Year Built	Number	% of Total
Built 2014 or later	63	0.6%
Built 2010 to 2013	6	0.1%
Built 2000 to 2009	2,221	22.3%
Built 1990 to 1999	924	9.3%
Built 1980 to 1989	1,462	14.7%
Built 1970 to 1979	2,506	25.2%
Built 1960 to 1969	1,393	14.0%
Built 1950 to 1959	1,093	11.0%
Built 1949 or Earlier	296	3.0%
Total	9,964	

Source: ACS 2014-2018 5-year estimate. SCAG Housing Element Data.

## **Condition of Housing Stock**

The condition of the housing stock reflects its ability to adequately shelter residents and contribute to neighborhood quality and community pride. The condition of the housing stock can be demonstrated by the activities of the Code Compliance Division. For the period from 2014 through 2020, a total of 315 homes were cited for substandard conditions. A majority of the citations (205) were rectified by homeowner action. There were 110 substandard condition Code Compliance cases open in April 2021. Code Compliance estimates all 110 units require varying levels of rehabilitation, but only 3 units are in significant need of rehabilitation due to fire damage.



### **Housing Problems**

Table HTR-15 shows the number of households by tenure that have any housing problems according to the 2013-2017 ACS-based CHAS database. A housing problem includes conditions such as lack of kitchen or plumbing, more than one person per room, or a cost burden greater than 30 percent of the area median income (AMI) by income category. As shown in Table HTR-15, housing problems are experienced by the majority of extremely low- and very low-income households. Overall, 3,390 (64.6 percent) of the total very low- and extremely low-income households reported having any of the housing problems. Of extremely low- and very low-income renters, 68.1 percent reported having any housing problem, and 60.7 percent of owner-occupied households experienced any of the housing problems.

Table HTR-15 Housing Problems for All Households

Category	Renter- Occupied	Owner- Occupied	Total Households
Household income < 30% AMI with any housing problem	685	520	1,205
Household income > 30% to < 50% AMI with any housing problem	530	455	985
Total with a Housing Problem	1,785	1,605	3,390
Percentage of households (< 50% AMI) with any housing problem	68.1%	60.7%	64.6%

Source: HUD CHAS Data 2013-2017.

### **Tenure and Vacancy**

Tenure refers to whether a housing unit is owner or renter occupied. Adequate ownership and rental opportunities allow people of all incomes, household sizes, and lifestyles to choose the type of housing and location best suited to their needs and preferences. Tenure rates reflect the ability of the housing stock to meet the needs of households looking for investment or those looking for housing with fewer responsibilities and maintenance costs. Table HTR-16 shows that there were 5,766 owner-occupied housing units

in Yucca Valley in 2018 (64.8 percent of the occupied units), and 3,129 renter-occupied housing units (35.2 percent of the occupied units). Yucca Valley varies from the SCAG region as a whole because most of the town's units are owner occupied. Regionally, the majority of occupied units are renters (47.5 percent).

Table HTR-16 Household by Tenure

	Yucca Valley		SCAG	
	Number	Percentage	Number	Percentage
Owner Occupied	5,766	64.8%	3,150,310	35.2%
Renter Occupied	3,129	35.2%	2,852,437	47.5%
Total Households	8,895		6,002,747	

Source: 2014-2018 5-year estimates. SCAG Housing Element Data.

Vacancy rates, in combination with housing tenure, also affect the price and rents charged for housing. A vacancy rate measures the overall housing availability in a community and is often a good indicator of how efficiently for-sale and rental housing units are meeting the current demand for housing. A vacancy rate of 5 percent for rental housing and 2 percent for ownership housing is generally considered healthy and suggests that there is a balance between the demand for and supply of housing. A lower vacancy rate may indicate that households are having difficulty in finding housing that is affordable, leading to overcrowding or households having to pay more than they can afford.

The town's vacancy rate was 10.9 percent in 2018, and 5.4 percent when considering seasonal units, as shown in Table HTR-17. The 10.9 percent rate is slightly lower than that reported in the previous Housing Element. Approximately 50 percent of all vacancies are due to seasonal occupation. These vacancies reflect vacation homes (typically occupied in the winter months) and a potential oversupply of housing. A high vacancy rate allows Yucca Valley residents and employees a variety of options when selecting housing. Having too many units on the market can result in a reduction in asking rents and sales prices, making the community more affordable to lower and moderate income households. Overall, Yucca Valley's vacancy rate is higher than the vacancy rate experienced in the SCAG region, and it is considered healthy when seasonal units are excluded. However, Town staff report a trend of few to no rental housing units available due to low turnover rates since 2018.



Table HTR-17 Vacancy Rates

·	Yucca Valley		SCAG	
Housing Units by Occupancy Status	Number	Percentage of Total Units	Number	Percentage of Total Units
Housing Units	9,779	100%	6,634,320	100%
Total Occupied Housing Units	8,710	89.1%	6,126,631	92.3%
Vacant Housing Units	1,069	10.9%	507,689	7.7%
Vacant Housing		Percentage		Percentage
Unit	Number	of Vacant	Number	of Vacant
Subcategories		Units		Units
For Rent	148	13.8%	105,306	20.7%
Rented, not occupied	0	0.0%	27,532	5.4%
For Sale	123	11.5%	40,104	7.9%
Sold, not occupied	140	13.1%	22,839	4.5%
Seasonal	544	50.9%	170,043	33.5%
Migrant	0	0.0%	1,302	0.3%
Other	114	10.7%	140,563	27.7%
Vacancy Rates	10	0.9%	7	.7%
Vacancy Rates minus Seasonal Units	5	.4%	5	.1%

Source: 2014-2018 5-year estimates. SCAG Housing Element Data.

## Overcrowding

An overcrowded household is defined as one with more than one person per room. Households may be forced to overcrowd because they are unable to afford an adequately sized home. Overcrowding can overtax a home's utilities, such as plumbing, and create parking problems in residential areas. Table HTR-18 presents persons per room by occupied housing unit. Overcrowding is clearly not a significant issue in Yucca Valley, where less than 1 percent of owner-occupied housing units and less than 2 percent of renter-occupied housing units experience overcrowded conditions. In comparison, approximately 6.2 percent of owner-occupied housing units and 15.6 percent of renter-occupied housing units in the SCAG region experience overcrowded conditions.

**Overcrowding:** When occupancy exceeds more than one person per room (excluding the kitchen and bathrooms).

**Severe Overcrowding:** When occupancy exceeds more than 1.5 persons per room.

Table HTR-18 Overcrowded Housing Units 2018

	Yucca \	/alley	SCAG		
Occupants Per Room	Housing Units	% of Total	Housing Units	% of Total	
Owner Occupied:					
1.00 to 1.50	22	0.4%	113,670	4.9%	
1.51 or more	0	0.0%	40,745	1.3%	
Renter Occupied:					
1.01 to 1.50	34	1.6%	261,085	15.6%	
1.51 or more	17	0.5%	182,873	0.0%	
Total	73		598,373		

Source: ACS 2014-2018 5-year estimates. SCAG Housing Element Data.

As shown in the table above, 73 housing units within the town met the HCD criteria for "overcrowded" conditions in 2010, representing less than 1 percent of the total occupied housing units. This low percentage of overcrowded households suggests the number and type of units available in the community are adequate to meet the housing needs of Yucca Valley residents.

## Housing Affordability

For decades Yucca Valley has been celebrated as an affordable place for seniors to retire. Residents of all ages are attracted to the community's affordable housing prices and rents, among other features such as natural open spaces and clean air. The affordability of housing in Yucca Valley is determined by market factors and residents' ability to pay.

Cost burden (overpayment for housing-related costs) for households making less than \$35,000 – putting them in the very low-income category – impacts almost 41 percent of renting households and 45 percent of ownership households in Yucca Valley. More information about cost burden impacts on residents within Yucca Valley are discussed in the Assessment of Fair Housing section.

As discussed in the following section, housing prices continue to rise in Yucca Valley following economic recovery from the housing market crash 2008. High housing costs can lead to a number of unwanted situations, such as overcrowding, overpayment, and deferred maintenance. The calculation for rental housing



affordability assumes that a household can expend up to 30 percent of its monthly income on housing. The calculation for ownership affordability assumes that a household can contribute 10 percent of the total mortgage on a down payment because of the equity and tax benefits of homeownership. Table HTR-19 shows the maximum rent and purchase price for two- and four-person households by income category, compared to the median rent and average home price in Yucca Valley. This shows that in Yucca Valley, homes for rent and homes for sale are affordable to the community's low-, moderate-, and above-moderate-income households.

Table HTR-19 Affordability Analysis, 2021

Income Category	Maximum Annual Income <sup>1</sup>	Maximum Affordable Rent <sup>2</sup>	Median Rent <sup>3</sup>	Maximum Affordable Price <sup>4</sup>	Average Home Price (Single Family) <sup>5</sup>	
Two-Person	Household					
Extremely Low	\$19,000	\$475		\$89,700		
Very Low	\$31,600	\$790		\$149,100		
Low	\$50,600	\$1,265	\$858	\$238,800	\$200,000	
Moderate	\$74,400	\$1,860		\$351,200		
Above Moderate	N/A	>\$1,860		>\$351,200		
Four-Person	Household					
Extremely Low	\$26,500	\$663		\$125,100		
Very Low	\$39,500	\$988		\$186,400		
Low	\$63,200	\$1,580	\$1,225	\$298,300	\$200,000	
Moderate	\$93,000	\$2,325		\$438,900		
Above Moderate	N/A	>\$2,325		>\$438,900		

Source: Zillow.com, 2021; HCD 2021 Income Limits, 2020; PlaceWorks, 2021.

- State of California income limits for San Bernardino County, 2021. Area Median Income = \$77,500. Note that the median income in Yucca Valley is lower than the median income for the greater region.
- <sup>2</sup> Calculated as 30% of income.
- 3 Assumes 1-bedroom unit for a family of two and a 2-bedroom unit for a family of four.
- 4 Affordable housing sales prices are based on the following assumed variables: a down payment that is 10% of total housing cost, a 1.2% property tax rate, 0.33% monthly interest rate, and a 30-year fixed-rate mortgage at 4.00% annual interest rate (Zillow affordable payment calculator).
- <sup>5</sup> Most recent year available with this data was 2018, so 2018 data is used in this column.

#### For-Sale Affordability

According to Core Logic/Data Quick data collected by SCAG, home sales in Yucca Valley from 2011 to 2018 more than doubled but consistently remained less than 36 percent of the average home sales price in the SCAG region.

According to DataQuick, the median home sales price for 2018 was \$200,000. Overall, the annual increase in median home prices did not exceed 20 percent and was highest between 2012 and 2013 (20.8 percent increase) and between 2017 and 2018 (17.6 percent increase). As shown in Table HTR-20, Yucca Valley home prices do not exceed SCAG prices, but rising prices in Yucca Valley have steadily closed the gap between the price discrepancy locally and regionally. In 2018, Yucca Valley median home prices were 35.7 percent of the median home prices for the SCAG region.

Table HTR-20 Median Sales Price

Sale Year	Yucca Valley	SCAG	Yucca Valley Percentage of SCAG Price
2011	\$84,000	\$305,119	27.5%
2012	\$90,000	\$313,168	28.7%
2013	\$108,750	\$391,613	27.8%
2014	\$125,000	\$432,797	28.9%
2015	\$135,000	\$460,367	29.3%
2016	\$155,000	\$491,504	31.5%
2017	\$170,000	\$527,515	32.2%
2018	\$200,000	\$560,977	35.7%

Source: SCAG Local Profiles, Core Logic/Data Quick. SCAG median home sales price calculated as household-weighted average of county medians. SCAG Housing Element Data.

#### Rental Affordability

Rental housing plays a vital role in providing housing affordable for a variety of household sizes and special needs. Apartments and multiplexes are a good fit for households that are not ready for the cost or responsibilities of homeownership, such as a large down payment and ongoing building and property maintenance. Singlefamily home rentals can meet the housing size and amenity needs of large lower and moderate-income families.



Looking at asking rents by number of bedrooms provides a clear understanding of the affordability of rental housing in Yucca Valley. An internet survey conducted in March 2021 found rents between \$867 and \$2,698 per month, with average prices being most expensive for 3-bedroom units. However, there was only one 4-bedroom unit and one 5-bedroom unit available for rent at the time of the internet survey, so the average price of the largest homes may be skewed given the small sample size.

Table HTR-21 is a snapshot of rental housing prices in Yucca Valley. The multifamily and single-family rental stock is affordable to low-, moderate-, and above-moderate-income households, but not necessarily very low-, extremely low-, or larger low-income households (five or more members).

Table HTR-21
Average Rental Rates in Yucca Valley

Unit Size	Average	Median	Lowest	Highest
1 Bedroom	\$867	\$858	\$850	\$900
2 Bedroom	\$1,275	\$1,225	\$1,100	\$1,550
3 Bedroom	\$2,698	\$2,995	\$1,600	\$3,500
4 Bedroom <sup>1</sup>	\$1,700			
5 Bedroom <sup>1</sup>	\$2,600			

Source: Zillow, Apartments.com, Trulia, Hotpads, retrieved March 3, 2021.

## 2.4 Special Needs

Individuals and families in certain subpopulations have traditionally faced significant challenges to finding and affording adequate housing. As determined by State housing element law, subpopulations with special circumstances affecting housing include seniors, persons with disabilities (including those with developmental disabilities), female-headed households, large households, farmworkers, and the homeless.

#### Seniors

Senior persons often seek housing based on affordability, proximity to services, proximity to public transportation, and accessibility. Senior households may reside on fixed incomes, resulting in limited housing opportunities and sensitivity to market increases in housing costs.

There was only one unit at this size available on rental listings at the time of the survey.

Seniors are a significant demographic group in Yucca Valley. The 2018 ACS identified a total of 2,673 householders in Yucca Valley over the age of 65, representing 30.1 percent of the total households in Yucca Valley, as shown in Table HTR-22. Yucca Valley's senior population increased since 2010, when people over the age of 65 comprised about 18 percent of the town's total population. Housing needs for seniors vary. Depending on income and health, seniors can reside comfortably in a variety of housing types, including single-family homes, low-maintenance apartments, age-restricted communities, and assisted living facilities. Senior renter households exceeded senior homeowner households in 2018: there were 2,294 senior homeowner and 2.673 senior renter households.

Table HTR-22 Senior Households in Yucca Valley in 2018

Householders	Owner-Oc	cupied	Renter-Oc	cupied	Tota	l
by Age	Number of Households	Percent of Total	Number of Households	Percent of Total	Number of Households	Percent of Total
Total 65 and over	2,294	39.8%	379	12.1%	2,673	30.1%
65 to 74 years	1,252	21.7%	270	8.6%	1,522	17.1%
75 to 84 years	772	13.4%	49	1.6%	821	9.2%
85 years and over	270	4.7%	60	1.9%	330	3.7%
Total 64 and under	3,472	60.2%	2,750	87.9%	6,222	69.9%
Total (all ages)	5,766		3,129		8,895	

Source: ACS 2014-2018 5-year estimates. SCAG Housing Element Data.

Disabilities can create special housing needs for seniors. Limited mobility or sensory abilities make accessible, barrier-free housing and proximity to public transportation a priority for some senior households. According to the 2018 ACS data, 31.8 percent of all Yucca Valley residents aged 65 years and over have a disability, a total of 4,268 persons. Physical, self-care, and sensory disabilities are typically prevalent in senior communities. Senior residents seeking to remain independent benefit from housing in proximity to transit and programs that help them maintain and improve their homes.

As shown in Table HTR-23, most senior households fall within lower income categories, with over one-third living within the very lowincome category. Approximately 23 percent of senior households are considered low-income, and 38 percent of senior households are considered very low income.



Table HTR-23 Senior Households by Income Group

Income Group	Number	Percentage
Very Low (\$0 to < 50% of the AMI)	1,305	38%
Low (50% to 80% of the AMI)	765	23%
Moderate and Above Moderate (>80% AMI)	1,325	39%

Source: HUD CHAS, 2012-2016. SCAG Housing Element Data.

Numerous housing opportunities target seniors in Yucca Valley. There are six age-restricted mobile home parks and one agerestricted master planned manufactured home community. According to HCD, mobile and manufactured homes are an important source of affordable housing. According to the California Department of Health and Human Services, there are seven residential care facilities for seniors in Yucca Valley, with a combined capacity to serve 180 individuals.

In addition to these existing resources, a new senior housing complex is planned. In October 2012, the Yucca Valley Senior Apartments Specific Plan received low-income housing tax credits that completed the financial needs of the project. Other financial resources for this lower income multifamily senior project include funds from the Town of Yucca Valley, traditional lending, and the County of San Bernardino HOME program. The project opened in 2014. The Yucca Valley Senior Apartments site is adjacent to Town Hall, the Senior Center, Community Center, Library, Hi-Desert Nature Museum, and public transit stops.

In Yucca Valley various services are available for seniors, including the Senior Center, which provides numerous activities for seniors to promote their health, lifelong learning, and involvement in the community. The Senior Center offers a daily lunch program as well as Meals on Wheels. The County Department of Social Services provides adult protection services for those who are neglected and in-home supportive services, which is an alternative to nursing homes or other long-term care facilities. The Center for Healthy Generations (previously the Morongo Basin Senior Support Center) offers a variety of programs to enhance the quality of life for senior citizens, including a pool open daily and activities and special events. Reach Out Morongo Basin matches seniors and volunteers to help with shopping, minor home repairs and yard care, and social visits.

#### Persons with Disabilities

Disabled persons often have special housing needs with regard to accessibility, location, and transportation. They may face employment hardships and many rely on fixed incomes, reducing their ability to afford adequate housing. The breadth and variety of disabilities present a range of challenges for meeting the needs of disabled persons, including persons with developmental disabilities.

As shown in Table HTR-24, in 2018 there were approximately 2,117 persons living with a disability in Yucca Valley. Within this population, 26.5 percent are within the labor force, with 20.5 percent employed and 6.3 percent unemployed. Most of Yucca Valley's population with disabilities is not in the labor force.

Table HTR-24 Disability by Employment Status

Disability Status	Number	% of Total				
People with a Disability	People with a Disability					
Employed	433	20.5%				
Unemployed	134	6.3%				
Not in Labor Force	1,550	73.2%				
Total	2,117	100.0%				
People with no Disability						
Employed	6,872	69.6%				
Unemployed	850	8.6%				
Not in Labor Force	2,151	21.8%				
Total	9,873	100.0%				

Source: ACS 2014-2018 5-year Estimates. SCAG Housing Element Data.

The American Community Survey for 2018 collected data for persons with types of disabilities, including hearing, vision, cognitive, ambulatory, self-care, and independent living difficulty. Table HTR-25 shows the types of disabilities experienced by adults in Yucca Valley. Almost a third of Yucca Valley residents living with a disability experience an ambulatory disability, and 14.9 percent live with a cognitive disability.



Table HTR-25
Person with Disabilities by Disability Type 2018 in Yucca Valley

Persons with Disability by Disability Type	Number	% of Total Disabilities <sup>1</sup>
Hearing	908	9.4%
Vision	676	7.0%
Cognitive	1,449	14.9%
Ambulatory	2,824	29.1%
Self-care	1,686	17.4%
Independent Living	2,151	22.2%

Source: ACS 2014-2018 5-year Estimates. SCAG Housing Element Data.

Some disabilities are not closely tracked by the Census or American Community Survey. For example, the surveys do not specifically record persons or households affected by developmental disabilities, including autism spectrum disorders. Federal law defines developmental disability as a severe, chronic disability that:

- Is attributable to a mental or physical impairment or a combination of mental and physical impairments.
- Is manifested before the individual attains age 22.
- Is likely to continue indefinitely.
- Results in substantial functional limitations to three or more
  of the following areas of major life activities; self-care,
  receptive and expressive language, learning, mobility, selfdirection, capacity for independent living, and economic
  self-sufficiency.
- Reflects the individual's need for a combination and sequence of special, interdisciplinary, or generic services, supports, or other assistance that is of lifelong or extended duration and is individually planned and coordinated, except that such term, when applied to infants and young children means individuals from birth to age 5, inclusive, who have substantial developmental delay or specific congenital or acquired conditions with a high probability of resulting in developmental disabilities if services are not provided.

Since some disability types are not recorded for children below a certain age and some people may have more than one disability, calculating disability as a percentage of total population may not add to 100 percent.

Some residents with developmental disabilities may live comfortably without special accommodations, but others require a supervised living situation such as group housing or an assisted living facility, as shown in Table HTR-26. Yucca Valley residents with a developmental disability often live in the home of a parent, family, or guardian (126 residents). Those who do not live with a parent, family, or guardian reside in an independent living or supported living situation, community care facility, or foster care. Residents in the Town of Yucca Valley with developmental disabilities can seek assistance from Desert Arc. The facilities and programs of Desert Arc serve the greater Coachella Valley and the Morongo Basin. Desert Arc serves over 125 clients in the Morongo Basin area through a combination of day programs, employment and social service trainings, and case management /referral services. Their programs include a spectrum of services such as vocational training, job placement, independent living support, meals, and transportation. Desert Arc also operates an adult day care facility in Yucca Valley, which is a safe place for disabled adults to stay while their caregivers are away for a short time.

Table HTR-26 Developmentally Disabled Residents by Residence Type 2019

Yucca Valley Residences	Number			
By Residence:				
Home of Parent/Family/Guardian	126			
Independent/Supported Living	28			
Community Care Facility	5			
Intermediate Care Facility	0			
Foster/Family Home	5			
Other	0			
Total	164			
By Age:				
0–17 Years	59			
18+ Years	97			
Total	156			

Source: CA DDS consumer count by CA ZIP, age group and residence type for the end of June 2019. SCAG Housing Element Data.



People with disabilities may require modifications to allow freedom of movement to/from and within a housing unit. California Code of Regulations Title 24 sets forth accessibility and adaptability requirements for public buildings. The Town inspects plans to ensure compliance with Americans with Disabilities Act (ADA) standards. The Town's building code requires new residential construction to comply with the ADA, which requires design standards for "qualified" buildings consisting of three or more units. These requirements include the incorporation of (1) adaptive design features for the interior of the unit; (2) accessible public use and common use areas; and (3) sufficiently wide doors to allow wheelchair access. The Town requires compliance with these standards as part of the building permit review, issuance, and inspection process. However, because these standards are not mandatory for single-family homes, in-home accessibility can be an issue for people with disabilities.

The Town has regulations allowing for reasonable accommodation in their zoning to allow accessibility ramps in residential setbacks and allow a process for disabled individuals or those acting on their behalf to make requests for relief from the various land use, zoning, or building laws, rules, policies, practices, and/or procedures of the Town.

#### Female-Headed Households

Female-headed households often have special housing needs for affordable housing, accessible childcare, health care, and other supportive services. In 2018, there were 1,225 female-headed households in the Town of Yucca Valley, with 643 of these households also having children, as shown in Table HTR-27. Female-headed single-parent families tend to have a lower rate of home ownership and lower household incomes in comparison to other households. Female-headed households with young children face additional challenges as the sole income earner, especially in affording adequate housing if they expend a high percentage of income on child care or if they are only employed part-time. Of the 643 female-headed households with children, 158 have children under 6 years old. Within Yucca Valley, there are four licensed child care facilities and seven in-home child care programs, including a Head Start and a State Preschool that serve lower income families.

Table HTR-27 Female-Headed Households 2018 in Yucca Valley

Householder Type	Housing Units	% of Total
Total Households	8,895	
Total Female-Headed Households (FHH)	1,225	13.8%
FHH with children	643	7.2%
FHH with children under 6	158	1.8%

Source: ACS 2014-2018 5-year Estimates. SCAG Housing Element Data.

#### Large Households

A large family or household is one with five or more members. Large households are considered a special needs group because there is typically a limited supply of affordable housing, particularly rentals, with an adequate number of bedrooms.

As shown in Table HTR-28, there were 667 households with five or more members in town in 2018, of which 391 were homeowners and 276 were renters. This represents a decrease since 2010, when there were 887 such households. Large families are not a significant demographic group in Yucca Valley. Large families have a special need for three, four, or more bedrooms in a unit. The American Community Survey estimated that there were 4,441 three-bedroom units, 945 four-bedroom units, and 47 units with five or more bedrooms in 2018. Unlike other communities where most of the affordable rental units are small apartments, the majority of Yucca Valley's rental housing stock is single-family detached homes. These homes are more likely to accommodate large households, as indicated by the low rates of overcrowding mentioned previously.



Table HTR-28 Household Size by Tenure

	Owner-Occupied		Renter-Occupied		Total	
Household Size	Number of Households	Percentage of Total	Number of Households	Percentage of Total	Number of Households	Percentage of Total
1 Person Household	2,049	35.5%	826	26.4%	2,875	32.3%
2 Person Household	2,222	38.5%	975	31.2%	3,197	35.9%
3 Person Household	554	9.6%	513	16.4%	1,067	12.0%
4 Person Household	550	9.5%	539	17.2%	1,089	12.2%
5 Person Household	363	6.3%	145	4.6%	508	5.7%
6 Person Household	28	0.5%	114	3.6%	142	1.6%
7+ Person Household	0	0.0%	17	0.5%	17	0.2%
Total	5,766		3,129		8,895	

Source: ACS 2014-2018 5-year Estimate. SCAG Housing Element Data.

#### Farmworkers

Farmworkers typically have quite low incomes and sometimes have to relocate based on growing seasons, making finding and affording adequate housing more difficult. Based on the U.S. Department of Agriculture's Agricultural Census for San Bernardino County, there were 1,579 seasonal farmworkers working in San Bernardino County in 2017 and 667 permanent farmworkers. The 2017 Agricultural Census reported that 106 of the farmworkers were migrant workers. The 2018 ACS did not identify any Yucca Valley residents employed in "Agriculture, forestry, fishing and hunting, and mining," indicating that the County's farmworkers do not reside in Yucca Valley. Additionally, there is no commercial agricultural activity in town and therefore no need for farmworker housing.

#### People Who Are Homeless

Numerous factors can contribute to homelessness, such as unemployment, domestic violence, mental illness, and substance abuse. In addition to housing, homeless people typically have a variety of other unmet needs like adequate medical care, job training, childcare, mental health care, financial counseling, substance abuse treatment, or English language education. People who are homeless are the community's most vulnerable residents.

Due to the mobile nature of homelessness, it can be difficult to identify the number of homeless persons in a community. The Morongo Unified School District records the number of homeless students because it receives McKinney-Vento Homeless Education funding to support local homeless children and teens. The District serves students from Yucca Valley, Joshua Tree, Morongo Valley, Marine Corps Air Ground Combat Center, and Landers. The District has identified 680 students experiencing homelessness, approximately 8 percent of the student population. The Morongo Basin School District shared through consultation during the outreach process that students experiencing homelessness are either unsheltered or live "doubled- or tripled-up" with other families, leading to overcrowded housing situations and high risks for displacement.

As shown in Table HTR-29, a point-in-time survey of homeless persons conducted by the County of San Bernardino in 2019 identified 72 homeless persons in Yucca Valley. Of these, 27 self-reported as being sheltered and 45 reported as being unsheltered and lived in camps, cars, RVs, or vans. However, a point-in-time survey does not identify homeless persons who double or triple up to afford housing or shuffle between the houses of their friends and relatives.

Table HTR-29 Homeless Population in Yucca Valley

Category	Yucca Valley	SCAG Region
Sheltered	27	13,587
Unsheltered	45	53,231
Total Homeless	72	66,818
Total Population	22,236	19,021,787
Homeless Percent of Total Population	0.32%	0.35%

Source: 2019 San Bernardino County Point-In-Time Count. SCAG Housing Element Data.



In 2008, the Town signed a Letter of Commitment with the San Bernardino County Homeless Partnership and is participating in that program. The Partnership adopted the 10 Year Strategy to End Homelessness in San Bernardino County in 2009 and has a number of goals and tasks, including identifying and securing funds; coordinating participating agencies to encourage greater sharing of resources; and establishing multiple service centers throughout the county.

Although there are no homeless shelters in Yucca Valley, various agencies and organizations assist the homeless population. Regionally, a total of 703 beds are available year-round to persons experiencing homelessness. Many of the beds are available through programs that offer permanent housing (3,307 beds), permanent supportive housing (1,528 beds), and rapid rehousing (1,779 beds). Over 400 beds are available in emergency shelters. The closest emergency shelters to Yucca Valley are Morongo Basin Unity Home and American Red Cross, which are both in Joshua Tree. Numerous local faith-based organizations assist homeless persons with meals, personal item drives, coat drives, and other important needs, but do not provide residential facilities. Additionally, the Salvation Army provides emergency services, including food, clothing, and rent assistance. The County of San Bernardino operates a Transitional Assistance Department office in Yucca Valley, providing referrals and assistance from the County Department of Social Services. Some of the programs administered from this office include assistance for temporary housing, child care, and food stamps.

**Special Use Permit:** Review procedure that allows the Town to evaluate proposed development and determine its consistency with the General Plan, the Development Code and applicable Town ordinances. This type of permit is a staff level review, giving the Director reviewing authority. When approving an application for a Special Use Permit, the Director may impose conditions to ensure compliance with the Development Code.

The Town's Development Code allows emergency shelters with a Special Use Permit in the Industrial zone. A Special Use Permit is a staff level review and does not necessitate a public hearing. The findings for approval are:

- 1. The conditions stated in the approval are deemed necessary to protect the public health, safety, and general welfare. The Conditions of Approval ensure the proposed project is in compliance with the requirements of the Town of Yucca Valley in relation to access, circulation, fire protection, building construction, and compatibility with surrounding land uses.
- 2. The proposed project is consistent with the goals, policies, standards, and maps of the Town of Yucca Valley General Plan.
- 3. The proposed use is consistent with development in the zone in which it is proposed.

- 4. The site is physically suitable for the proposed type and intensity of development.
- 5. The site for the proposed use is adequate in size and shape to accommodate the proposed use, and all yards, open spaces, setbacks, walls and fences, parking areas, landscaping, and other features have been included in the proposed site plan and conditions of approval.
- 6. The site for the proposed use has adequate access.
- 7. The proposed use will not have a substantial adverse effect on abutting property or on the permitted use thereof.
- 8. The lawful conditions stated in the approval are deemed necessary to protect the public health, safety, and general welfare.

There are currently over 500 acres of vacant Industrial land in town. These lands are more than sufficient to support the construction of homeless shelters during the planning period. However, the approval of a Special Use Permit may pose a constraint to development, and Program H1-4 is proposed to update the Development Code to allow emergency shelters by right in the industrial zone, in compliance with State law.

#### Extremely Low-Income Households

Extremely low-income households earn annual incomes that are 30 percent or less of the area median income. Based on State income limits for 2021, a four-person extremely low-income household earns no more than \$26,500 and can afford \$663 per month for rent (expending up to 30 percent of annual income on housing). These households are generally living paycheck to paycheck and could be at risk of homelessness in the event of unemployment or a large expense such as medical treatment.

According to the HUD CHAS data for 2016, there were 1,545 extremely low-income households in town in 2016, representing 18.2 percent of all households. Of these households, 800 were renter occupied (25.2 percent of all renter households) and 745 were owner occupied (14.0 percent of all owner-occupied households). While most extremely low-income households were white (1,020 households, or 65.8 percent of extremely low-income households), this only represents about 16.1 percent of Yucca Valley's white households. Approximately 26.1 percent of black households, 24.9 percent of Hispanic households, and 22.3 percent of Asian households fall within Yucca Valley's extremely low-income group.



In January 2007, AB 2634 took effect, which requires housing elements to include an analysis of extremely low-income needs and address those needs in proposed programs. According to Government Code Section 65583(a)(1), the Town may "presume that 50 percent of the very low-income households qualify as extremely low-income households." For this reason, the number of very low-income units provided in the RHNA number has been split equally between these two income categories; HCD projects the need for 77 extremely low income-restricted housing units.

Extremely low income individuals or small households can be accommodated through accessory dwelling units, mobile homes, single room occupancy units, or renting a room in a private home. The Town permits a variety of housing opportunities by allowing single room occupancy units in the Industrial zone through a conditional use permit and accessory dwelling units by right in single family residential districts. Larger, extremely low income households may face greater difficulty in finding adequate and affordable housing, although the town does have many market rate, low-cost housing opportunities for families.

Many extremely low income households need public assistance, such as Housing Choice Vouchers (HCV), CalWORKS, SNAP, and Medi-Cal. State law requires that all landlords accept HCVs at apartment complexes and single-family rentals throughout Yucca Valley. Eligible households utilize HCVs to find housing in Yucca Valley, administered by the Housing Authority of County of San Bernardino (HACSB). As of April 2021, HACSB supported nearly 10,000 households countywide with rental assistance payments through the HCV program. Of those, 65 households elected to rent homes in Yucca Valley. Currently, the waitlist for HACSB's HCV program is closed, pending additional funding to expand the number of households the program can serve. Program H3--7 is proposed to address the needs of extremely low-income households and residents.

Deed-restricted housing is another important resource for extremely low income households. In 2021 there were four federally funded affordable housing projects in Yucca Valley, including 49 units at Sun West Villas Apartments, 32 units at Sunnyslope Apartments, 10 units at Yucca Valley Oasis, and 74 units at Yucca Valley Senior Apartments. The San Bernardino County Housing Authority owns and administers 30 apartment units in Yucca Valley that are affordable to lower income households.

#### Housing at Risk of Conversion 2.5

California law requires that all housing elements include an analysis of assisted multifamily housing projects. These assisted housing developments are multifamily rental housing complexes that receive government assistance under federal, State, and/or local programs. Housing that falls under this statute includes new construction assistance, rehabilitation assistance, and/or rental assistance. The analysis must verify units that are not at risk of conversion to market rents.

The reasons why publicly assisted housing might convert to market rate include mortgage prepayments and expiration of affordability restrictions. Affordable housing owned by a for-profit company is most likely to convert to market rents during inflationary times when market rents are increasing much faster than subsidized rents, and the project owner has a greater financial incentive to convert the project to market rents. Affordable housing owned by a public agency or nonprofit typically remains affordable.

In Yucca Valley there are four apartment complexes that are restricted to lower income households, as shown in Table HTR-30. None of these projects are at risk of converting to market rents within 10 years of the planning period.

Table HTR-30 Assisted Units in Yucca Valley

Name	Address	Affordable Units	Total Units	Expiration Date
Yucca Valley Senior Apartments	57110 Twentynine Palms Highway	74	75	2068
Sunwest Villas Apartments	6971 Mohawk Trail	49	50	2065
Sunnyslope Apartments	6947 Mohawk Trail	32	33	2065
Yucca Valley Oasis	7163 Sage Avenue	10	10	2032
<b>Total Units</b>		165	168	

Source: California Housing Partnership, 2021.



Community Housing Development Organization: A private nonprofit community-based service organization that has the capacity to develop affordable housing for the community it serves.

**Qualified Entity:** Housing nonprofits that have been approved by the California Department of Housing and Community Development. To qualify, an entity must be able to maintain affordability for at least 30 years or the remaining term of assistance.

Sunwest Villas Apartments. This 50-unit apartment complex at 6971 Mohawk Trail offers 5 units affordable to households earning up to 50 percent of the area median income and 44 units to households earning up to 60 percent. Sunwest Villas Apartments has units sized for families; 38 units have two bedrooms and 12 have three.

Sunnyslope Apartments. This 33-unit apartment complex at 6947 Mohawk Trail includes 4 units affordable to households earning up to 50 percent of the area median income and 28 units to households earning up to 60 percent. Sunnyslope Apartments is a family housing project that includes small units for individuals and couples as well as larger units for families with children. Of the 33 units, 13 have one bedroom, 10 have two, and 10 have three. In 2011, the U.S. Department of Agriculture Section 515: Multifamily Rental Program funding was extended by 55 years.

Yucca Valley Oasis Apartments. This 10-unit apartment complex at Sage Avenue includes units affordable to very low-income households (2 units) and low-income households (8 units). Yucca Valley Oasis Apartments offers two-bedroom units. The 10 apartments in Yucca Valley Oasis are due to expire in 2032, three years after the end of the planning period in 2029.

Yucca Valley Senior Apartments. This 75-unit senior apartment complex at 57110 Twentynine Palms Highway includes 8 units for senior households earning up to 30 percent of the area median income, 26 units to households earning up to 45 percent, 26 units earning up to 50 percent, and 14 units earning up to 55 percent. There are 74 one-bedroom units and 1 two-bedroom unit. The Yucca Valley Senior Apartments affordability is set to expire in 2068.

Housing Partners I, Inc. In 2011, the Housing Authority of the County of San Bernardino transferred all four of their lower income apartment complexes (7441 Cherokee Trail, 7333 Dumosa Avenue, 55730 Pueblo Trail, and 56021 Papago Trail) in Yucca Valley to their affiliate nonprofit, Housing Partners I Inc. Housing Partners I rehabilitates and preserves lower and moderate income housing at scattered sites throughout the county. As a Community Housing Development Organization, Housing Partners I is able to seek and secure funding to preserve affordable housing beyond what is available to the Housing Authority. By transferring the 30 units in Yucca Valley to Housing Partners I, the Housing Authority has ensured that they will remain affordable.

Although none of the affordability covenants are expected to expire within 10 years of the planning period, there are several resources available to preserve multifamily affordable housing in Yucca Valley. These resources include Low Income Housing Tax Credits, HOME Program funds, Substance Abuse and Mental Health Services Administration funds, Multifamily Mortgage Revenue Bonds, Housing Authority of San Bernardino County Housing Voucher Program, and other qualified entities. In addition, Program H4-1 is proposed to address a situation if any units become at risk during the planning period.

### 2.6 Assessment of Fair Housing

Assembly Bill (AB) 686 requires that all housing elements due on or after January 1, 2021, contain an Assessment of Fair Housing (AFH) consistent with the core elements of the analysis required by the federal AFFH Final Rule of July 16, 2015.

Under State law, affirmatively further fair housing means "taking meaningful actions, in addition to combatting discrimination, that overcome patterns of segregation and foster inclusive communities free from barriers that restrict access to opportunity based on protected characteristics."

AB 686 requires the Town of Yucca Valley and all jurisdictions in the state to complete three major requirements as part of the housing element update:

- Conduct an AFH that includes a summary of fair housing issues; an analysis of available federal, state, and local data knowledge to identify patterns of segregation or other barriers to fair housing; and prioritization of contributing factors to fair housing issues.
- 2. Prepare the Housing Element Land Inventory and identification of sites through the lens of AFFH.
- Include a program in the Housing Element that affirmatively furthers fair housing and promotes housing opportunities throughout the community for protected classes and addresses contributing factors identified in the AFH (applies to housing elements beginning January 1, 2019).

In order to comply with AB 686, the Town has completed the following outreach and analysis. Some of the information is based on the 2020-2025 San Bernardino County Regional Analysis of Impediments to Fair Housing Choice (Regional AI) that the Town participated in. The San Bernardino County Regional AI was completed in April 2020.



#### Outreach

As discussed in the Public Participation section of this Housing Element, the Town has used a variety of outreach methods, in addition to the standard public hearing process, to reach stakeholders and members of all socioeconomic segments of the town.

The San Bernardino County Regional AI used a variety of approaches to achieve meaningful public engagement with residents and stakeholders, including 20 public meetings, 20 stakeholder interviews, and a communitywide survey. Yucca Valley residents could participate and provide input by attending the public meeting held in Yucca Valley on July 16, 2019, which included an interactive discussion of fair housing, neighborhood conditions, and community resources in the region. Additionally, Yucca Valley residents could complete the 24-question communitywide survey available online and in hard-copy form. Responses from Yucca Valley residents primarily concerned the limited resources available to residents and accessibility issues. Residents acknowledged that the Town provides adequate services considering its limited resources, citing the Town is "trying to reach all with limited resources" and "Code enforcement gets addressed pretty quickly." However, it's difficult for residents to access regional resources, due to being outside the service area ("help was denied because the area wasn't in the jurisdiction") and limitations such as unpaved roads ("Many roads are not paved"). Residents also identified a need for a variety of affordable housing types; specifically, units appropriate for persons with disabilities and affordable units to accommodate large families. As shown in Table HTR-28, large families do not represent a significant demographic group in Yucca Valley, and the number of large families decreased from 2010 to 2018. This could indicate that housing suitable for large families is not sufficiently available, forcing large families to search for housing outside of Yucca Valley.

Stakeholder interviews were conducted with 20 local providers of fair housing/legal advocacy, affordable housing, persons with disabilities, seniors, low-income households, and others. Stakeholders spoke about housing conditions and fair housing issues regionally, but offered insights specific to the High Desert, which includes Yucca Valley. Stakeholders identified that "commuting and transportation," "lack of access to public transportation," and "lack of jobs" keep the High Desert from being an area of opportunity. In response to "Are there any barriers other than income/savings that might impact housing choices?" stakeholders found that "the prevalence of short-term rentals" and "access to needed services" affect housing choice in the eastern part

of the county, including the High Desert. Thirty percent of stakeholders identified rental qualification requirements (e.g., credit history, eviction history, foreclosures) as a barrier to accessing housing countywide.

#### Town of Yucca Valley History

The Serrano and Chemehuevi Peoples were the first residents of Yucca Valley. The Chemehuevi, part of the Southern Paiute, have been inhabitants of the Mojave Desert for thousands of years, and in the last few centuries migrated to the eastern parts of Joshua Tree National Park. The Serrano territory surrounded the oasis of Mara (near Twentynine Palms) and northern parts of Joshua Tree National Park. The influx of Mexican and American settlers into the Yucca Valley area in the 19th century for cattle ranching and gold mining in the San Bernardino Mountains led to the decimation of the Serrano and Chemehuevi Peoples' populations in the area due to smallpox epidemics and loss of land. In 1853, the Serrano and Chemehuevi Peoples lost their traditional lands when the federal government declared them public domain through the 1851 Land Claims Act. Remaining displaced Serrano were relocated to the Morongo Indian Reservation established in 1876, and the Chemehuevi relocated to the Chemehuevi Valley Reservation in 1907.

The Town of Yucca Valley as its known today grew up around the prominent stagecoach stop and stock-watering location established by Mark Warren in 1878 known as Warren's Well. Over the early 20th century, homesteaders took up residence in the Morongo Basin. First veterans of the Spanish-American War on 160-acre parcels, then veterans of World War I in the 1920s. The establishment of a gas station in 1923 catalyzed Yucca Valley's development, leading to markets, additional gas stations, and homes. The Small Tract Act of 1938 allowed for development of 2.5- to 5-acre parcels around Yucca Valley, raising livestock and growing alfalfa, beans, and other crops. Yucca Valley was established with the purchase of 3,000 acres, installation of waterlines, and subsequent subdivision in 1946. The Town was incorporated in 1991.

Growth over the latter half the 20th century was tempered by the availability of water supply and water quality. A building moratorium was instituted in 1980 to address overdraft conditions of Warren Basin, the groundwater basin that supplies Yucca Valley water. The moratorium was overturned in 1990 when residents voted to approve funding the construction of the Morongo Basin Pipeline. The Town incorporated in 1991 with a population of 16,000 residents. To support future town growth and protect the local



aquifer from contamination, the Hi-Desert Water District prepared plans to construct a new water treatment plant. The Town will finish construction of the water treatment plant in January 2022, providing a centralized sewer system with over 75 miles of pipes to transport waste water. With the completion of the new water treatment plant, Yucca Valley residents will not have to rely on septic systems.

#### Assessment of Fair Housing Issues

The California Government Code Section 65583 (10)(A)(ii) requires the Town of Yucca Valley to analyze areas of segregation, racially or ethnically concentrated areas of poverty, disparities in access to opportunity, and disproportionate housing needs, including displacement risk. According to HCD and the 2021 California Tax Credit Committee (TCAC) Opportunity Map (Figure HTR-1), Yucca Valley contains a mixture of high resource, moderate resource, and low resource areas.

The 2021 TCAC map includes a census tract with missing/insufficient data (census tract 104.11) that encompasses Yucca Valley north of Sunnyslope Drive and east of Highway 247. The TCAC map will exclude census tracts from being categorized as "high resource," "medium resource," or "low resource" when there is unreliable or insufficient data. The California Census Office identified this census tract as "hard to count" due to high vacancy rate (12.4 percent, including seasonal), an unemployment rate potentially leading to unsettled housing situations (14.5 percent), the number of households receiving public assistance, the potential reluctance to share true household size (8.5 percent), and limited broadband internet in the area (20 to 40 percent of households without internet). Town staff reviewed the 2020 TCAC Map (Figure HTR-1), which identifies this census tract as low resource and found that categorization accurate.

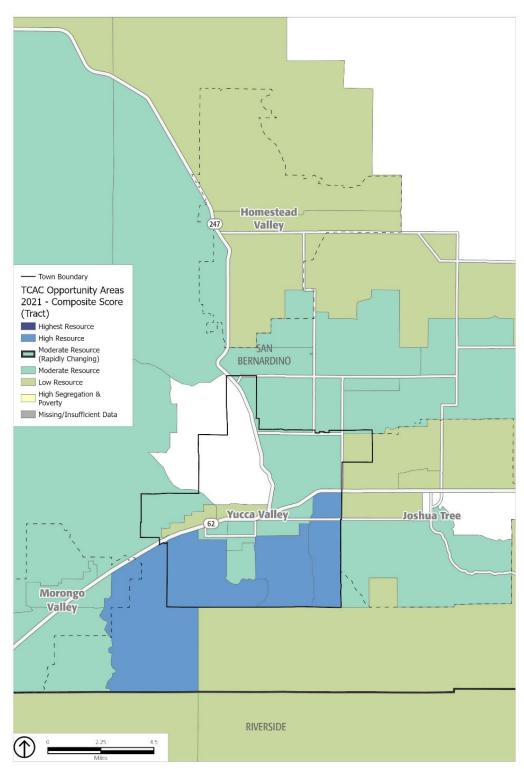
The HCD/TCAC opportunity area map identifies areas in every region of the state whose characteristics have been shown by research to support positive economic, educational, and health outcomes for low-income families—particularly long-term outcomes for children. Specifically, the TCAC Opportunity Map uses a composite score based on education, economic, and environmental indicators to categorize areas as "high resource," "medium resource," and "low resource." HCD describes its approach to assigning resource areas thusly:

Calculating index scores for nonfiltered areas. The TCAC/HCD Opportunity Map calculates regionally derived opportunity index scores for non-filtered tracts and rural block groups using twenty-

one indicators described later in [the Methodology for the 2021 TCAC/HCD Opportunity Map document]. These index scores make it possible to sort each non-filtered tract or rural block group into opportunity categories according to their rank within the region or rural county. To allow TCAC and HCD to incentivize equitable development patterns in each region to the same degree, the TCAC/HCD Opportunity Map allocates the 20 percent of tracts or rural block groups in each region or rural county, respectively, with the highest relative index scores to the "Highest Resource" designation and the next 20 percent to the "High Resource" designation. Each region thus ends up with 40 percent of its total tracts with reliable data as Highest or High Resource (or 40 percent of block groups in rural counties). The remaining non-filtered tracts or rural block groups are then evenly divided into "Low Resource" and "Moderate Resource" categories.

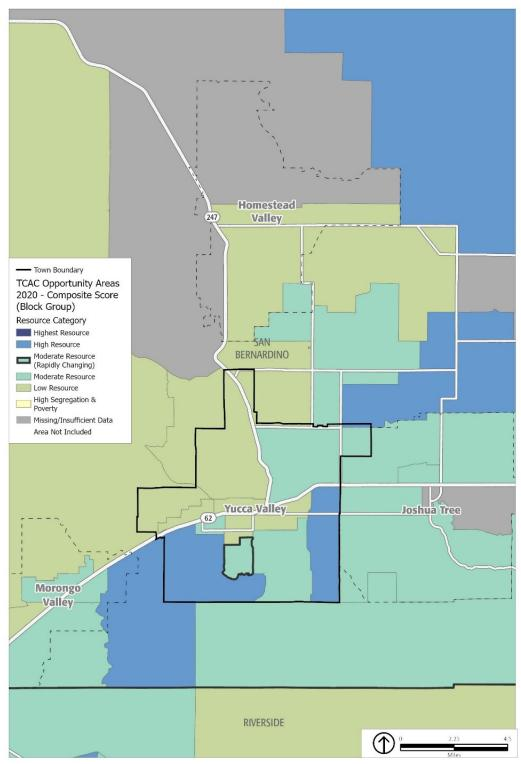


Figure HTR-1 HCD/TCAC Map 2021



TCAC 2021, census tracts

Figure HTR-2 HCD/TCAC Map 2020



TCAC 2021, census tracts



Yucca Valley's high resource areas are concentrated in the southern half of the town, south of Highway 62 to Kickapoo Trail, Navajo Trail to Acoma Trail, San Andreas Road to Sage Avenue, Onaga Trail to Balsa Avenue, Arcadia Trail to Avalon Avenue, and Highway 62 to the town boundaries. This area is largely residential, with larger lots in the foothills of the San Bernardino Mountains that provide views of Yucca Valley. The larger lots can support keeping livestock and horses. Other areas south of Highway 62 are designated as moderate resource, as is much of Yucca Valley west of Pioneertown Road and the area east of Highway 247. These areas have access to many of the same resources as the high resource areas but may have lower median home values, fewer educational opportunities, or other factors that lower their indexes for economic, environmental. and educational indicators. The moderate resource areas in Yucca Valley score similarly to the high resource areas for environment and education indicators but score lower than the high resource areas for economic indicators, suggesting the moderate resource areas have less economic mobility due to increased poverty, lower rates post-secondary school attainment, higher unemployment, and low proximity to jobs. Yucca Valley's moderate resource areas are predominantly single-family residential, though typically smaller lot sizes than south Yucca Valley. The moderate areas also include higher integration of commercial areas, especially along Highway 62.

The low resource areas are concentrated in central Yucca Valley, bounded to the south by Highway 62, the east by Highway 247 and north and west by Sunnyslope Drive to Shawnee Trail, Sunland Drive to Camino del Cielo Trail, Coyote Trail to Camino del Cielo Trail, Benecia Trail to Fairway Drive, and Pinon Drive to Rockaway Avenue. Low resource areas typically have limited access to education and employment opportunities and may have poor environmental quality. In Yucca Valley, the low resource areas score poorly for economic indicators, which demonstrates low economic mobility due to high rates of poverty and unemployment and low rates of post-secondary school attainment and proximity to jobs. Based on the TCAC methodology, Yucca Valley does not have areas of high segregation and poverty. In an areas of high segregation and poverty, at least 30 percent of the population is below the federal poverty level, and patterns of racial segregation exist. The Town also individually analyzed these factors and several other factors, described below, to assess patterns that may further constrain fair housing and identify actions to combat these.

The Town has conducted the following analysis of available data to assess local access to opportunities and indicators of fair housing issues, in addition to the designations provided by the TCAC/HCD Opportunity Areas map. Data for disability, poverty, and familial status was available at the census tract level, and data for rates of opportunity areas, median income, overpayment, jobs proximity, and diversity were available at the block group level. The Town has used the most localized level of data available for the analysis.

Patterns of Integration and Segregation

To assess patterns of segregation and integration, the Town analyzed four characteristics: diversity index, income, familial status, and disability as of 2019 (2018 for Diversity Index). This information is displayed in Figures HTR-3 through HTR-8.

While there are no racially or ethnically concentrated areas of poverty (R/ECAPs) in Yucca Valley, there is a census tract with a higher rate of poverty, with over 40 percent of the population experiencing poverty. That tract includes the westernmost area of Yucca Valley north of Highway 62 and west of Pinon Drive and Rockaway Avenue, designated as a moderate resource area. This census tract is primarily composed of land in unincorporated San Bernardino County with a small overlap with town boundaries, encompassing several small, remote towns that may contribute to the census tract's high rate of poverty. The closest R/ECAPs are in the City of Desert Hot Springs to the south and the cities of Highland, San Bernardino, Riverside, and Fontana, and Ontario to the west. To the north, the cities of Victorville and Adelanto also contain R/ECAPs. A R/ECAP is a designation developed by the Department of Housing and Urban Development (HUD) to identifyn areas in which 50 percent or more of the population identifies as non-white and 40 percent or more of households are earning an income below the federal poverty line. The R/ECAPs in the cities listed above coincide with areas with a predominant Hispanic population. Yucca Valley residents, however, are predominantly white, with more than 50 percent of the population identifying as white town-wide. As discussed in the San Bernardino County Regional AI, the population distribution in Yucca Valley, along with Big Bear Lake, Joshua Tree, Twentynine Palms, Yucaipa, and Needles shows an overrepresentation and concentration of white residents compared to other parts of the county. Shifts in patterns of racial and ethnic groups regionally between 2010 and 2018 have resulted in a more diverse but less integrated population in San Bernardino County, based on the Diversity Index, with 100 being perfect diversity and 0 being no diversity. regionally. Areas of high diversity (receiving diversity index value greater than or equal to 70) continue



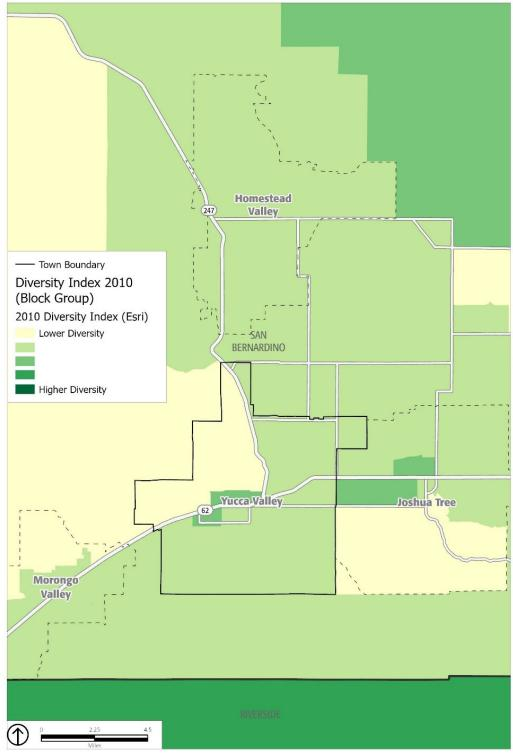
to be largely concentrated in the urbanized, San Bernardino Valley and the cities of Victorville, Adelanto, Hesperia, and Apple Valley, correlating with the distribution of R/ECAPs. These areas, while predominantly Hispanic, also feature higher concentrations of Black residents as compared to the High Desert. Census tracts designated as R/ECAPs in San Bernardino County are predominantly Hispanic with Black/African Americans often the second-most prevalent community. Within Yucca Valley, similar to other High Desert jurisdictions, the Black population comprises less than five percent of the town's total population as of 2018 (Table HTR-3). However, diversity has increased in Yucca Valley since 2010. As shown in Figure HTR-3, the areas of greatest diversity in 2010 were concentrated along the Highway 62 corridor west of Highway 247, designated as low and moderate resource. Areas in south and east Yucca Valley, designated as moderate and high resource areas, had moderate levels of diversity, while the low and moderate resource areas in north-west Yucca Valley had the lowest levels of diversity. The 2018 Diversity Index (Figure HTR-4) shows diversity increased, especially in the moderate and high resource areas in south and east Yucca Valley. Areas of low diversity in northwest Yucca Valley remained unchanged. To support the trend of increased diversity in Yucca Valley, the Town has included Programs H1-3 and H2-1 to encourage a variety of housing types, including ADUs, single-room occupancy (SROs), and higher density residential, for a range of incomes and household sizes to ensure there are housing opportunities to meet a variety of housing needs.

Racially concentrated areas of affluence (RCAA) persist due to decades of focused investment, appreciated value of real estate, and ability to build multi-generational wealth. Census tracts designated by HUD as RCAAs have a White population that comprise at least 80 percent of the total population and a median income greater than \$125,000 annually. Yucca Valley has a predominantly White population town-wide, with White residents accounting for at least 60 percent of the population in all of the census tracts that comprise the town. However, the Town does not contain any census tracts with a median income greater than \$125,000. As will be discussed in further detail, the two census tracts within Yucca Valley with highest median incomes (\$90,000 and \$118,000) fall within Yucca Valley's high resource area. While White residents represent the majority of the population in these census tracts, they also feature moderate levels of diversity (Figure HTR-4), with Hispanic residents accounting for approximately 20 percent of the population in each of the census tracts. Yucca Valley has two census tracts in which White residents exceed 80 percent of the population, located in northwest Yucca Valley north of Sunnyslope Drive. While exhibiting

low levels of diversity (Figures HTR-3 and HTR-4), these census tracts have median incomes of approximately \$45,000, earning slightly more than half of the HCD 2020 State Median Income (\$87,100). Within Yucca Valley, diversity does not appear to correlate with income, let alone create racially concentrated areas of poverty or affluence, likely due to the predominance of White residents across all income levels. Regionally, census tracts with median income greater than \$125,000 are primarily found in the urbanized San Bernardino Valley, specifically, the cities of Yucaipa, Redlands, Loma Linda, Highland, and Rancho Cucamonga. The census tracts correspond with high resource designated areas. While White residents did have a significant presence in most of these census tracts, White residents did not exceed 80 percent of the population of each census tract. Eastern Yucaipa had the highest concentration of White residents (74 percent) of census tracts with a median income exceeding \$125,000. Across San Bernardino County, White and Hispanic residents comprise the majority of the population in census tracts with median incomes exceeding \$125,000, indicating that other communities of color are not highly represented high resource areas.

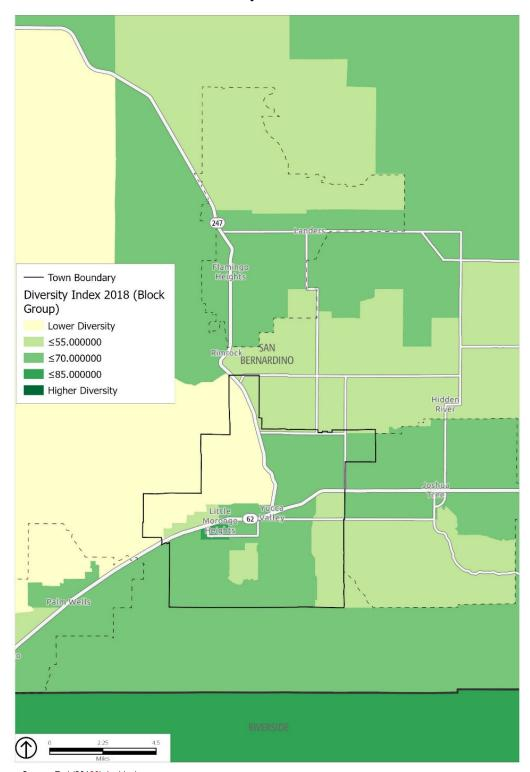


Figure HTR-3 Diversity Index 2010



Source: Esri (2010), by block group.

Figure HTR-4 Diversity Index 2018

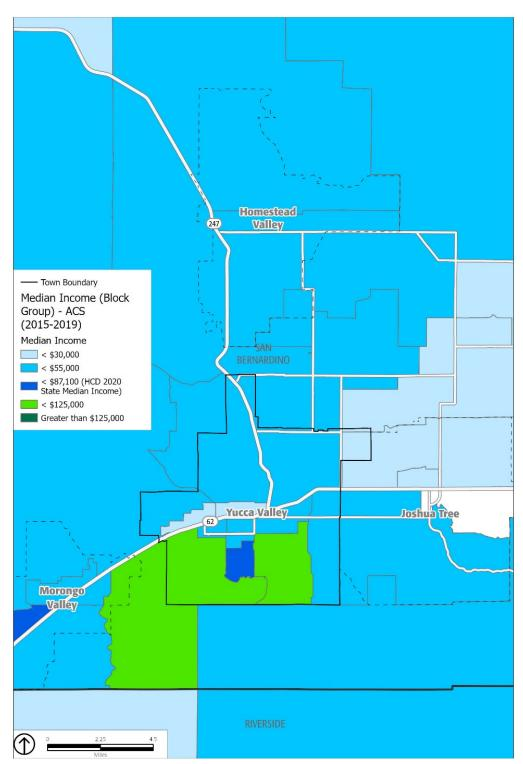


Source: Esri (201 $\underline{8}\theta$ ), by block group.



Between 2014 and 2019, the median income of Yucca Valley's population increased in most areas of the town, with the exception of the low resource area along the Highway 62 corridor and west of Highway 247. The median income in 2014 was overall less than the area median income (\$80,000) with a clear north-south division: north of Highway 62 had a median income less than \$40,000 and south of Highway 62 had a median income less than \$60,000. As shown in Figure HTR-5, the median income increased in most areas of Yucca Valley and particularly in the high resource areas south of Highway 62, where the median income rose to approximately \$118,000 in southwest Yucca Valley and \$90,000 in south central Yucca Valley, bounded by Sage Avenue to the west and Palomar Avenue and Joshua Lane to the east \$125,000. Few areas of the High Desert have experienced the same increase in median income seen in Yucca Valley. Residents of Twentynine Palms, Big Bear Lake, and communities in unincorporated San Bernardino County (such as Morongo Valley, Joshua Tree, and Landers) predominantly earn less than the HCUD 2020 State Median Income (\$87,100). Northwest San Bernardino County has also seen little increase in median income, with the exception of neighborhoods in Apple Valley, Hesperia, and Victorville west of Highway 15. San Bernardino County rural jurisdictions outside of the San Bernardino Valley may stay economically depressed due to a lack of access to local, high-paying jobs. The urbanized jurisdictions in San Bernardino County, including Yucaipa, Redlands, Loma Linda, Highland, and Rancho Cucamonga, contain very high median incomes (greater than \$125,000). While median incomes have increased in Yucca Valley, the number of residents experiencing poverty has also increased since 2014. In addition to west Yucca Valley, which has the highest rates of poverty as discussed above, all areas north of Highway 62 increased from 10 to 20 percent of the population experiencing poverty to 20 to 30 percent and 30 to 40 percent in the area of Yucca Valley east of Yucca Mesa Road. This suggests that while median incomes increased for some residents of Yucca Valley, the cost of living in Yucca Valley has become unaffordable for more households. This reflects the experiences reported by stakeholders that low-income residents and persons with disabilities have had increased risk of displacement and have been unable to find affordable housing options due to the increased desirability of the Yucca Valley area. The Town has included Programs H1-3, H2-1, H2-2, H3-1, H3-2, and H3-3 to encourage development of affordable housing for low- and extremely low-income individuals and address displacement risk to meet the needs of Yucca Valley residents

Figure HTR-5 Median Income



Source: ACS (2015-2019), by block group



As shown in Figure HTR-6, although most areas of Yucca Valley feature high levels of married families with children, female-headed households with children are concentrated in Yucca Valley's low resource areas along the Highway 62 corridor, the low resource area west of Highway 247 and the moderate resource area east of Highway 247. In these areas, 40 to 60 percent of children live in a female-headed household, which do not exceed 40 percent in all other areas of the town (designated as moderate and high resource). With nearly 80 percent of Yucca Valley's housing provided as singlefamily residential, Yucca Valley housing patterns support families with children. However, the concentration of female-headed households in low resource areas could indicate discriminatory practices or uneven distribution of housing types throughout Yucca Valley that would support female-headed households. As shown in Table H-27, female-headed households comprise 13.8 percent of Yucca Valley's households. Of households with children, femaleheaded households comprise almost 30 percent of households, according to ACS data. In Twentynine Palms, female-headed households similarly comprise nearly 30 percent of all households with children, which exceeds the countywide composition of femaleheaded households, which accounts for 21 percent of all households with children. Female-headed single-parent families tend to have a lower rate of home ownership and lower household incomes in comparison to other households and face additional difficulties securing housing. Affordable housing options available to femaleheaded households may be limited to the low-resource and moderate resource areas north of Highway 62, resulting in the concentration of female-headed households in these areas. Similar trends persist regionally in both the urbanized areas of southwest San Bernardino County and rural areas to the northwest, signaling that female-headed households have limited housing options in moderate and high resource areas of the county. To address this discrepancy in access, the Town will implement H2-1, H2-2, H3-1, H3-2, and H3-3 to ensure the development of affordable housing types, including in high resource areas.

- Town Boundary Familial Status (2015-2019)Homestead Percent of Children in (247) Valley Female Householder, No Spouse/Partner Present Households \_\_\_\_ ≤ 20% 20% - 40% 40% - 60% 60% - 80% > 80% BERNARDINO Yucca Valley Joshua Tree Morongo Valley RIVERSIDE

Figure HTR-6 Female-Headed Households 2019

Source: ACS (2015-2019), by census tract



Since 2014, the number of Yucca Valley's residents living with disabilities has increased; however, the increase has been concentrated in the low resource area areas north of Highway 62 and moderate resource area east of Highway 247. As shown in Figure HTR-7, in 2014 individuals with disabilities primarily resided in the moderate resource area in west Yucca Valley north of Highway 62 and the high resource area in west Yucca Valley south of Highway 62. (Each of these areas has between about 20 and 30 percent of the population living with a disability.) While the population with disabilities in these areas remained relatively stable, the representative population of persons with disabilities in the low resource area north of Highway 62 and moderate resource areas east of Highway 247 doubled from 2014 to 2019 (Figure HTR-8). Approximately 12 percent of the population in these areas lived with a disability in 2014; that rose to over 24 percent in 2019. The population of individuals with a disability remained relatively low in the urbanized areas of San Bernardino County between 2014 and 2019, but increased in the low resource areas in the northwest cities of Barstow, Victorville, Apple Valley, and surrounding communities, indicating these areas provided more housing opportunities for San Bernardino County residents with disabilities. Overall, Upland, the City of San Bernardino downtown, northeastern Victorville, the rural High Desert (including Yucca Valley), and much of the Coachella Valley have the highest concentrations of persons with disabilities. These areas largely do not coincide with R/ECAPs, except for downtown San Bernardino and the portion of Victorville that has a concentration of disabled persons. Individuals living with disabilities are particularly vulnerable from a fair housing perspective due to accessibility concerns or risk of discriminatory actions. Further, individuals with disabilities can have specific considerations for housing, such as affordability for fixed incomes, accessibility features, and access to transit and other resources, that further limit options when considering available housing types. Disability is the most common alleged basis for discrimination in fair housing cases from Yucca Valley from 2013 to 2021, as reported by the Inland Fair Housing and Mediation Board (IFHMB) and HUD. Fair housing cases related to disability can arise from denied housing, reasonable accommodation requests, or accessibility accommodation requests. The IFHMB identified the most pressing need for persons with disabilities in Yucca Valley is affordable housing with accessibility features and access to public transit. The type and affordability of housing available in moderate and high resource areas in south Yucca Valley may preclude disabled individuals from living in these neighborhoods. For these reasons, this housing element encourages development of affordable housing appropriately designed for persons with disabilities, considering access to public transit, commercial uses, and essential services (Program H2-1).

Valley Town Boundary Population with a Disability (Tract) - ACS (2010-2014) Percent of Population with a Disability BERNARDINO < 10% 10% - 20% 20% - 30% 30% - 40% > 40% Yucca Valley Joshua Tree Morongo Valley RIVERSIDE

Figure HTR-7
Population with a Disability 2014

Source: ACS (2010-2014), by census tract



Momestead Valley --- Town Boundary Percent Population with a Disability (Tract) - ACS (2015-2019) Percent of Population with a Disability BERNARDINO **10%** 10% - 20% 20% - 30% 30% - 40% > 40% Yucca Valley Joshua Tree Morongo Valley RIVERSIDE

Figure HTR-8 Population with a Disability 2019

Source: ACS (2015-2019), by census tract

In February 2021, the California Office for Environmental Health Hazard Assessment (COEHHA) released the fourth version of CalEnviroScreen, a tool that uses environmental, health, and socioeconomic indicators to map and compare community's environmental scores. A community with a high score, is one with higher levels of pollution and other negative environmental indicators. Overall, Yucca Valley has relatively low levels of pollution, similar to other small, rural jurisdictions in the Morongo Basin. Yucca Valley has lowest pollution levels in the rural southeastern corner of the town and higher levels north of Highway 62. The highest levels of pollution exist in west Yucca Valley, correlating with Yucca Valley's highest rates of poverty. As discussed above, this census tract is primarily composed of land in unincorporated San Bernardino County with a small overlap with town boundaries, encompassing several small, remote towns that may contribute to higher CalEnviroscreen score. Environmental conditions in Yucca Valley and the Morongo Basin closely reflect more closely reflect the conditions in other desert towns surrounding Joshua Tree National Park, including Desert Hot Springs, Palm Springs, and Thousand Springs in Riverside County. Within San Bernardino County, rural areas such as Big Bear City and Big Bear Lake also have relatively low levels of pollution afforded by the proximity to the San Bernardino National Forest and rural lifestyle. San Bernardino County's urban core, including the City of San Bernardino, Colton, Bloomington, and Ontario received high scores on CalEnviroscreen, indicating poor environmental conditions coinciding with areas designated as low resource or high segregation and poverty, resulting in environmental justice concerns for these residents with disproportionate access to affordable housing and a healthy living environment. While Yucca Valley enjoys low impacts from environmental conditions, the Town will address any barriers to fair housing that resulting from environmental conditions. The Town has assessed compatibility concerns and effects of hazardous materials in the Safety Element of the General Plan. Policies and programs to address environmental health and access to healthy communities are identified within that element.

#### Access to Opportunity

There are six schools Yucca Valley residents attend, four of which are within Yucca Valley town boundaries. All four schools within the town boundaries are south of Highway 62, primarily in the moderate resource areas (one elementary school, one middle school, and one high school). One elementary school is in the high resource area in southeastern Yucca Valley. All six schools are within the Morongo Basin Unified School District, which encompasses Yucca Valley, Twentynine Palms, and the surrounding unincorporated San



Bernardino County. In a State review of 2016 California Assessment of Student Performance and Progress (CAASPP) test scores listed on School-Ratings.com, the schools serving Yucca Valley residents do not score higher than within the 60th percentile. All Yucca Valley residents attend one middle school, which ranked in the 61st percentile, and one high school, which ranked in the 48th percentile, but attend different elementary schools. Yucca Valley's lowest performing school, an elementary school in the moderate resource area south of Highway 62, serves elementary school students in the low resource area along the Highway 62 corridor and high resource area in southwest Yucca Valley. According to CAASPP, 43 percent of the student population identify as Hispanic or Latino, which is the highest among all schools serving Yucca Valley residents and higher than other elementary schools by at least a third. All other elementary schools scored above the 50th percentile, with students residing in Yucca Valley's low and moderate resource areas north of Highway 62 attending the highest performing elementary school (62nd percentile). Morongo Basin Unified School District schools ranked moderately when compared to other schools within San Bernardino County. Across the county, cities with predominantly high resource areas had the highest ranked schools, such as the City of Chino Hills, which is predominantly high resource and had the highest performing schools in the county, while Victorville, Hesperia, and Barstow had the lowest performing schools. Under the California Accountability System, an annual assessment of student and school performance published by the California Department of Education, Morongo Basin Unified School District's students experiencing homelessness and socioeconomically disadvantaged students did not receive a performance score above medium. Specifically, homeless students showed high rates of chronic absence and very low performance scores in English and math test assessments. Socioeconomically disadvantaged students scored low compared to other students for college and career preparedness. This suggests that addressing security needs, including housing needs, would support students' ability to perform in school. This Housing Element commits a set of programs to increase housing opportunity for extremely-low income households, which includes housing opportunity for households experiencing homelessness. Programs that can offer housing stability to extremely low income households include encouraging development of ADUs (Program H1-3), reviewing regulations for supportive housing (Program H1-8), expanding opportunities for HCV, especially in the high-resource areas (Program H3-4), and pursuing partnerships with the County, nonprofits, and local developers to facilitate development of additional affordable housing (H2-2, H3-1, and H3-3).

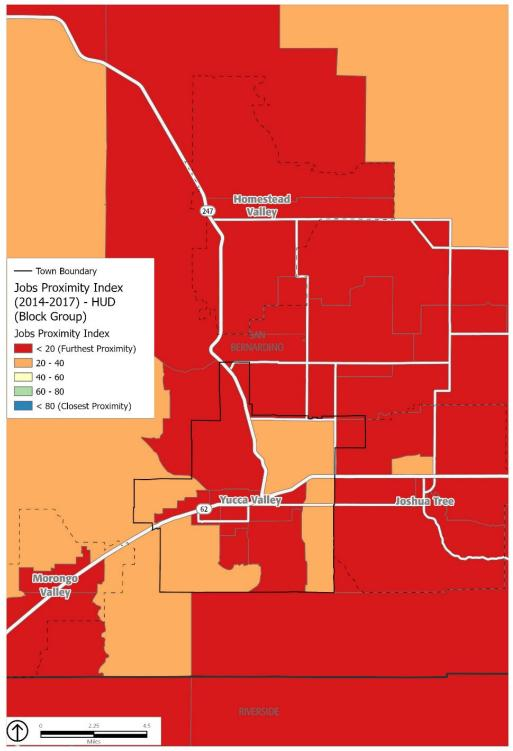
Yucca Valley is served by the Morongo Basin Transit Authority (MBTA), which provides bus transit within the Morongo Basin (Yucca Valley, Joshua Tree, Landers, and Twentynine Palms). The Yucca Valley Transit Center, located in south-central Yucca Valley, serves as the primary transportation hub, with two lines providing transit within Yucca Valley and three commuter lines. Within Yucca Valley, the North Yucca Valley line offers stops north of Highway 62, and the South Yucca Valley line offers stops south of Highway 62. Both transit lines stay within central Yucca Valley along the Highway 62 corridor and do not offer stops in northern or southern Yucca Valley, including the low resource area in north Yucca Valley, likely due to the inconsistency of paved roads outside of central Yucca Valley. This supports feedback from local stakeholders and service providers that low-income areas in the outer areas of Yucca Valley have less access to resources, particularly seniors and persons with disabilities. MBTA does offer Ready Ride, an origin-to-destination service for seniors and passengers with disabilities at a discounted rate. This service is available in Yucca Valley Monday through Friday from 7:30 am to 4:15 pm. The commuter lines offer transit between Yucca Valley and Twentynine Palms, Yucca Valley and Landers, and Yucca Valley and Palm Springs. Standard fare changes based on the route and origination: \$2.50 for intercity lines, \$1.25 for neighborhood shuttles, and \$7.00 for Yucca Valley to Palm Springs. MBTA offers daily and monthly bus passes and discounted fare for seniors and persons with disabilities. The MBTA does not offer direct transit to the San Bernardino Valley. A commuter relying on public transit and needing to reach San Bernardino Valley would need to travel through Palm Springs, taking three different bus lines and about six hours of travel time to reach downtown San Bernardino. San Bernardino County's public transit service, Omnitrans, does not offer stops in the Morongo Basin. Yucca Valley residents traveling to San Bernardino Valley cannot rely on public transit as means of transportation. Yucca Valley will meet with MBTA and Omnitrans to identify unmet transit demand, particularly determining if Yucca Valley residents would benefit from frequent, direct access to San Bernardino Valley (Program H5-3).

As shown in Figure HTR-10, all of Yucca Valley features poor access to job centers. Much of central and north Yucca Valley, including all low resource areas, received the lowest scores in HUD's job proximity index for 2014 to 2017, which calculates scores based on the number of jobs filled by workers with less than a bachelor's degree that fall within a typical commute distance for low-wage workers in the region for each block group. This suggests Yucca Valley offers fewer job opportunities or further commutes for low wage workers, particularly workers in Yucca Valley's low resource



areas. However, the low and moderate resource areas along the Highway 62 corridor offer the best opportunities locally to provide jobs for a variety of skill levels as the Highway 62 corridor serves as the Town's primary commercial corridor. The Old Town Yuca Valley Specific Plan, which saddles Highway 62, and the Commercial-Mixed Use zone support the integration of housing along the Highway 62 with convenient access to the local job center. Further, as previously discussed, Yucca Valley's public transit that provides service within Yucca Valley and neighboring jurisdictions that could provide job opportunities, such as Twenty-Nine Palms, only offers stops in central Yucca Valley. As shown in Table HTR-9, less than 10 percent of Yucca Valley residents have a commute longer than 60 minutes. The mean commute time for Yucca Valley residents in 2019 was 26.1 minutes, which is less than the national average (26.9 minutes) and the San Bernardino County average (31.6 minutes), indicating Yucca Valley's low job proximity may be a result of few job opportunities for low-wage residents. The TCAC map categorized Yucca Valley's low resource areas primarily due to less positive economic outcomes for households in the Highway 62 corridor and in north Yucca Valley west of Highway 247, based on low access to jobs and wages offered at available jobs, as well as low median household incomes and home values. Local service providers and stakeholders expanded on the low economic outcomes for low-income households, reporting that recent desirability of Yucca Valley has increased housing costs, but job prospects and wages have not kept pace, resulting in precarious housing situations for low-income households. To increase job opportunity and improve economic mobility, Yucca Valley commits to place-based revitalization strategies to strengthen job opportunities in central Yucca Valley, including will partnering with San Bernardino County to promote the CalWorks program to provide assistance for eligible, low-income families with children to meet basic needs and enter, or re-enter, the workforce (Program H5-3).

Figure HTR-10 Job Proximity Index 2017



Source: HUD (2014-2017), by block group.



About one-third of Yucca Valley's population is over the age of 65 (see Table HTR-2). To meet the needs of Yucca Valley's senior population, there are six age-restricted mobile home parks and one age-restricted master planned manufactured home community, typically affordable to lower and moderate income households, and seven residential care facilities for seniors in Yucca Valley with a combined capacity to serve 180 individuals. In 2014, the Yucca Valley Senior Apartments opened, offering affordable housing for seniors adjacent to Town Hall, the Senior Center, Community Center, Library, Hi-Desert Nature Museum, and public transit stops. Yucca Valley residents with disabilities have similar housing needs as seniors, often living on fixed incomes and requiring reliable access to services. Residents in the Town of Yucca Valley with developmental disabilities can seek assistance from Desert Arc, which provides day programs, housing referral services, classes, and training for life, employment, and social skills. The facilities and programs of Desert Arc serve the greater Coachella Valley and the Morongo Basin. Local services providers that serve Yucca Valley residents with disabilities have difficulty accessing housing due to a lack of housing available for extremely-low income residents and the requirements for securing housing, such as credit history, that often disqualify persons with disabilities. Expansion of assisted units and Housing Choice Vouchers (HCV) in Yucca Valley would provide persons with disabilities more housing opportunities. The Town has committed to expanding assisted units and HCV vouchers through Program H3-4. The Town will additionally explore opportunities for affordable housing appropriate for persons with disabilities in close proximity to essential services (public transit, commercial areas, and public facilities) through Programs H2-1 and H2-2. The Town requires new developments to comply with Title 24 of the California Building Code to ensure that all new construction meets accessible design standards, thus ensuring that all new housing is accessible for all residents regardless of disability. Furthermore, the Town ensures that existing housing that may not meet the same accessibility requirements can be adapted as needed through their reasonable accommodation process, discussed in the Governmental Constraints section of this Housing Element.

Disproportionate Housing Need and Displacement Risk

As shown in Table HTR-15, housing problems are experienced by the majority of extremely low- and very low-income households, such as lack of kitchen or plumbing, more than one person per room, or a cost burden greater than 30 percent of the AMI by income category. Cost burden (overpayment for housing-related costs) for households making less than \$35,000 – putting them in the very low-income category – impacts almost 41 percent of renting households and 45 percent of ownership households in

Yucca Valley. In particular, cost burden (overpayment for housingrelated costs) impacts Yucca Valley's low-resource areas along the Highway 62 corridor and in north Yucca Valley. For renter households in south Yucca Valley, cost burden has improved substantially from 2014 to 2019. In 2014, between 40 and 60 percent of renting households in southwest Yucca Valley experienced cost burden, and 60 to 80 percent of renting households in southeast Yucca Valley experienced cost burden (Figure HTR-11). In 2019, the number of cost burdened renters decreased to between 20 and 40 percent (Figure HTR-12). The percentage of cost burdened renting households did not change north of Highway 62 since 2014. Across San Bernardino County, cost burden for renting households has improved from 2014 to 2019 but remains a widespread issue. The concentration of cost burdened renting households increases to over 40 percent of households or over 60 percent of households in the county's in census tracts designated as R/ECAPs in San Bernardino, Highland, San Bernardino, Fontana, Ontario, Victorville and Adelanto. As R/ECAP-designated census tract have higher rates of poverty (at least 40 percent of households), cost burden can put households at greater risk of homelessness.



Valley Town Boundary Percent of Renter Households for whom Gross Rent (Contract Rent Plus Tenant-Paid Utilities) is 30.0 Percent or More of Household Income (2010-2014) - ACS Tract Level < 20% 20% - 40% 40% - 60% 60% - 80% > 80% Yucca Valley Joshua Tree Morongo Valley RIVERSIDE

Figure HTR-11 Renter Overpayment 2014

Source: ACS (2010-2014), by census tract.

Town Boundary Percent of Renter Households for whom Gross Rent (Contract Rent Plus Tenant-Paid Utilities) is 30.0 Percent or More of Household Income (2015-2019) - ACS Tract Level < 20% 20% - 40% 40% - 60% 60% - 80% > 80% Yucca Valley Joshua Tree Morongo Valley RIVERSIDE

Figure HTR-12 Renter Overpayment 2019

Source: ACS (2015-2019), by census tract.



Between 60 and 80 percent of renting households in north Yucca Valley's low resource areas and moderate resource area east of Highway 247 continue to experience cost burden. The Town will seek to address overpayment by creating below market rate housing, particularly housing affordable to very low- and extremely low-income households, and address the overall need for increased housing and affordability. The following programs work together to increase affordable housing opportunities through expanding HCVs, partnerships to create additional affordable housing units, and other means: Programs H1-3, H2-1, H2-2, H3-1, H3-3, H3-4 and H3-5.

Overcrowding is not a significant issue in Yucca Valley, with less than 1 percent of owner-occupied households living in an overcrowded living situation and less than 2 percent of renter-occupied households in an overcrowded living situation (Table HTR-18). Regionally, higher rates of overcrowding area are observed in areas characterized by higher amounts of multifamily housing, which tends to be more affordable, such as the dense, urban cities in San Bernardino Valley. Overcrowding typically occurs when available housing is too small to meet the needs of residents or when appropriately sized housing is unattainable due to cost or other factors. In this case, the lack of overcrowding in Yucca Valley may indicate that the current housing stock meets the needs of residents. Yucca Valley has few households of five persons or greater; households of this size only represent 6.8 percent of Yucca Valley households. Larger households may have needed to seek housing outside of Yucca Valley to find affordable, appropriately sized housing. The Town anticipates that H2-1 will serve to ensure adequate housing sites are provided and encourage a variety of housing types to meet the needs of diverse households and family structures.

Although Yucca Valley's housing stock is primarily between 30 and 50 years of age (HTR-22), the town is not characterized by major deficiencies regarding housing deterioration or livability issues. As shown in Table HTR-22, less than 14 percent of the town's housing units are over 50 years of age. The majority of Yucca Valley's housing stock is well maintained and in good condition, with only some instances of major rehabilitation needed for fire-damaged homes. As the housing stock ages, need for repair and rehabilitation may become more common, thus increasing the risk of displacement for occupants of those units. Therefore, the Town will continue to use its code enforcement program to bring substandard units into compliance with Town codes and improve overall housing conditions in Yucca Valley (Program H2-76). The Town will continue to seek funding to provide rehabilitation loans and grants for lowand moderate-income homeowners and rental property owners

who are in need of assistance to rehabilitate or repair their homes (Program H3-5). As reported by the San Bernardino County Regional Al, nearly 60 percent of community members indicated via online survey that "Redevelopment/rehabilitation/demolition of blighted properties" is a high priority need and nearly 50 percent of respondents indicated "Increased code enforcement efforts" as a high priority need in San Bernardino County, suggesting condition of housing countywide may be deteriorating or unsafe for inhabitants and require rehabilitation.

Yucca Valley's proximity to Joshua Tree National Park and desert landscapes has made it a desirable location for short-term vacation rentals. Yucca Valley's vacancy rate of 10.9 percent is higher than SCAG's regional average of 7.7 percent and is primarily attributed to seasonal vacancies, which account for over 50 percent of Yucca Valley's vacant homes. An increased interest in short-term rentals can lead to displacement of existing residents, particularly for renter households relying on affordable rent to secure housing, as shortterm rentals become more profitable for property owners. During consultations, stakeholders shared that the growing short-term rental market has increased displacement risk for renter households by decreasing the stock of long-term rentals that are available. The Town has a short-term rental ordinance that requires a short-term rental permit from the Town and limits rentals to one per parcel. To limit displacement risk and impacts to existing renting households, Yucca Valley will continue to monitor impacts of the growth of shortterm rentals on long-term housing options (Program H5-3).

Displacement as a result of housing instability without sufficient affordable housing options can lead to increased risk of homelessness. In Yucca Valley, there are 72 persons experiencing homelessness as of 2019 (HTR-29). In 2016, there were 1,545 extremely low-income households, indicating that 18.2 percent of all households were at increased risk of homelessness. While Yucca Valley is predominantly white and most extremely low-income households were white (1,020 households, or 65.8 percent of extremely low-income households), this only represents about 16.1 percent of Yucca Valley's white households. Approximately 26.1 percent of black households, 24.9 percent of Hispanic households, and 22.3 percent of Asian households fall within Yucca Valley's extremely low-income group. Of the 72 persons experiencing homelessness in Yucca Valley, 27 persons are unsheltered, about one third of the persons experiencing homelessness. Countywide, a majority of the persons experiencing homelessness are unsheltered (2390 individuals or 76 percent of persons experiencing homelessness), based on the 2020 San Bernardino County Point in Time count. This indicates a need for housing for persons



experiencing homelessness. The Town updated the Development Code to allow emergency shelters by right in the industrial zone in 2021 and commits to bring the development standards for emergency shelters into compliance with State law (Program H1-4).

#### Lending Discrimination

Data related to home loan applications is made available annually through the Consumer Financial Protection Bureau, through the Home Mortgage Disclosure Act. The Consumer Financial Protection provides mortgage data specific to census tracts as opposed to jurisdiction boundaries, so data for Yucca Valley exceeds town boundaries and encompasses areas of unincorporated San Bernardino County in the Morongo Basin. In 2020, white applicants accounted for 45 percent of all mortgage loan applications for home purchase and 52 percent of all originated loans in Yucca Valley and the surrounding area. Hispanic applicants (applicants indicating their race as "White" and ethnicity as "Hispanic or Latino") comprised 9 percent of loan applications and 10 percent of total applications originated. Asian and Black applicants each account for less than 3 percent of loan applications for home purchase, and American Indian and Native Hawaiian or Other Pacific Islander applicants each accounted for less than 1 percent of loan applications. This reflects the racial and ethnic composition of Yucca Valley and the surrounding area, which is predominantly white with a growing Hispanic population, as discussed. However, the low rate of Black, Asian, American Indian, and Native Hawaiian or Other Pacific Islander home purchase applications may indicate these groups have difficulty building capital necessary to pursue homeownership. In 2020, white applicants had the lowest denial rates across most loan types. White applicants primarily applied for conventional loans; of 354 total applications made by White applicants, 213 loans were originated (60 percent) and 32 denied (9 percent). The denial rate for white applicants only exceeded other races/ethnicities for United States Department of Agriculture loans, where white applicants' denial rate was 8 percent (4 applications) compared to zero percent for Hispanic applicants (10 out 10 applications originated) and Native Hawaiian or Other Pacific Islander applicants (1 out of 1 application originated). For all other loan types, the denial rate for Hispanic applicants is nearly double the white applicant denial rate, suggesting that Hispanic applicants have less success originating loans, which can deny access to high resource areas. Additionally, home ownership is a primary means of building equity and intergenerational wealth. White households have easier access to home ownership through approved loan applications and can benefit from the economic mobility home ownership provides, while

Hispanic households have limited access to economic mobility through home ownership.

#### Land Use

Yucca Valley does not have a history of redlining; redlining was not a practice within San Bernardino County as it was in Los Angeles County. However, land use and zoning can impact ability to access high resource areas within the town. The town primarily concentrates zoning types that allow high density (therefore, affordable housing) within central Yucca Valley, corresponding with areas the low and moderate resource areas along Highway 62. Zones permitting low density stretch are located in north and south Yucca Valley. Southern Yucca Valley (south of Highway 62) is typified by large lots supporting single family housing with some zones (such as the RM zoning districts) permitting multifamily and is designated as high resource areas. Conversely, northern Yucca Valley, also typified by single family zoning, is designated as low and moderate resource areas. While single family zoning does not necessarily correspond with high resource areas, it limits the ability to provide high density (i.e., affordable) housing in the high resource areas south of Highway 62. However, as will be discussed further in the Sites Inventory Analysis, central Yucca Valley offers convenient access to essential resources, grocery stores, schools, and transit, all of which are not as accessible in the high resource areas in southern Yucca Valley. Therefore, Yucca Valley intends to prioritize placebased revitalization strategies to address existing fair housing issues and discrepancies in access to opportunities. While the Town has included programs to expand affordable housing opportunities into high resource areas (Program H2-1, Program H3-4, and Program H1-3), place-based strategies to revitalize central Yucca Valley will provide additional affordable housing opportunities in close concert to key essential services and commercial areas (H3-1 and H3-3).

#### Enforcement and Outreach Capacity

Yucca Valley enforces and complies with fair housing laws and regulation through a twofold process: review of Town policies and code for compliance with State law, and referring fair housing complaints to appropriate agencies. Yucca Valley refers fair housing complaints to the Inland Fair Housing and Mediation Board (IFHMB). The IFHMB serves as an intermediary to assist individuals in resolving issues related to housing discrimination, homeownership sustainability, rental complaints, and disputes in court through the provision of resource recommendations, education, and mediation. In addition, the IFHMB provides fair housing education, landlord/tenant counseling, and homebuyer HUD counseling, which



includes first-time homebuyer education and mortgage default counseling. Services are available in English and Spanish and provided free of charge to clients. The Town disseminates information about fair housing laws, resident rights, and remedies for fair housing complaints. The Town will continue to ensure that fair housing literature is available at Town Hall, other public facilities, religious institutions, and on the Town's website (Program H5-1, H5-2, and H5-3).

In addition, the Town demonstrates compliance or intention to comply with fair housing law through the following:

- The Town demonstrates compliance with Density Bonus Law (Gov. Code, §65915.) through its density bonus ordinance, which currently allows for an increase of at least 20 percent over the maximum allowable residential density. Assembly Bills 2753, 2372, 1763, 1227, and 2345 were passed in 2018, 2019, and 2020 and revised density bonus law to provide additional benefits for qualifying projects. As the Town's zoning requirements have not been updated to be consistent with recent State law, the Town will implement Program H3-2 proposes to update Development Code Chapter 9.47 to comply with ABs 2753, 2372, 1227, 1763, and 2345.
- The Town intends to comply with No-Net-Loss (Gov. Code §65863) through identifying a surplus of sites available to meet the Town's RHNA allocation. In total, the Town's surplus unit capacity is 387, composed of 84 lower income units, 198 moderate income units, and 105 above moderate income units.
- The Town intends to comply with the Housing Accountability Act (Gov. Code, § 65589.5) through updating the Development Code to allow emergency shelters by right in the industrial zone (Program H1-4).
- The Town will comply with SB 35 (Gov. Code §65913.4) by establishing a written policy or procedure, as well as other guidance as appropriate, to streamline the approval process and standards for eligible projects by 2022 (Program H3-6).
- The Town will comply with SB 330 (Gov. Code § 65589.5), relying on regulations set forth in the law for processing preliminary application for housing development projects, conducting no more than five hearings for housing projects that comply with objective general plan and development standards, and making a decision on a residential project

within 90 days after certification of an environmental impact report or 60 days after adoption of a mitigated negative declaration or an environment report for an affordable housing project.

Between the period of 2016 to 2020, IFHMB received 32 complaints from Yucca Valley residents. The primary alleged basis of discrimination for fair housing complaints was disability, which includes cases of denied housing, reasonable accommodation, and accessibility modifications. IFHMB offers free mediation services as a lower-cost alternative to filing a court case. Unresolved cases are forwarded to the California Department of Fair Employment & Housing and HUD's Region IX Office of Fair Housing and Equal Opportunity. As part of the Fair Housing Assistance Program, the California Department of Fair Employment & Housing dual-files fair housing cases with HUD's Region IX Office of Fair Housing and Equal Opportunity (FHEO); HUD FHEO reported that just three cases were filed by residents of Yucca Valley between January 1, 2013, and March 23, 2021. Among these cases, two were based on disability and one case was based on disability and retaliation. All three cases resulted in a no-cause determination. None of these fair housing agencies provided specific location information for cases; either because they do not track the geographic origin of complaints or due to confidentiality concerns. Therefore, the Town was unable to conduct a spatial analysis of fair housing cases to identify any patterns or concentrations of fair housing issues in the town.

#### Site Inventory Analysis

The Town examined the opportunity area map prepared by HCD and TCAC (Figures HTR-1 and HTR-2). The opportunity area map identifies areas in every region of the state whose characteristics have been shown by research to support positive economic, educational, and health outcomes for low-income families—particularly long-term outcomes for children.

Using the statewide opportunity area map and indicators of segregation, displacement risk, and access to opportunity as overlays to the Town's sites inventory (Figures HTR-1713 through HTR-2516), the Town was able to identify if the sites identified in the inventory to accommodate the lower-income Regional Housing Needs Allocation (RHNA) disproportionately concentrate these units or increase patterns of segregationaffirmatively furthers fair housing. Figures HTR-17 through HTR-25 and accompanying charts included in this sites inventory analysis present the number of projected units by income category and overall site acreage that fall into each of the following indicators to assess how the sites



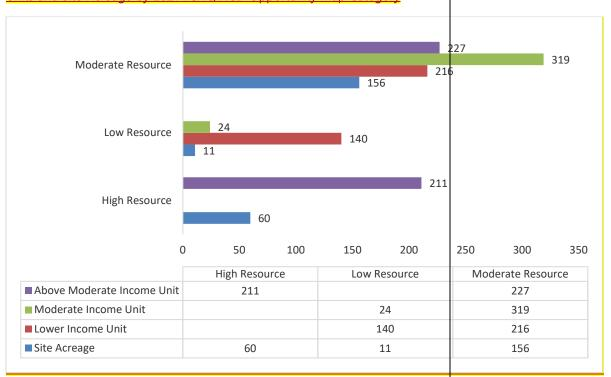
inventory will affirmatively further fair housing: opportunity areas, low-to-moderate income population, female-headed households, population with a disability, job proximity, environmental conditions, overcrowding, and overpayment for renters.

#### Potential Effects on Patterns of Integration and Segregation

Figure 17 shows the distribution of resource categorization throughout the Town, as defined by TCAC/HCD in 2020. (Note, Figure 17 relies on the 2021 TCAC/HCD map which, as discussed, does not determine a resource designation for the census tract covering much of north Yucca Valley west of Highway 247; however, none of the identified sites fall in that census tract so utilizing the 2021 TCAC/HCD map does not impact the site inventory analysis). The town's available sites are primarily in central Yucca Valley along the Highway 62 corridor, which spans high, moderate, and low resource areas. As depicted in Chart 1 (Units and Town Acreage by TCAC Resource Area Category), the majority of units identified for all incomes will be located in areas designated as moderate resource, with 51 percent of above moderate-income units, 93 percent of moderate-income units, and 60 percent of lower-income units planned in areas designated as moderate resource. Within Yucca Valley, the differentiation between low, moderate, and high resource designations is primarily due to differing access to economic attainment, which is measured by poverty rates, employment rates, level of adult education, median home value, and job proximity. As discussed, the majority of census tracts that fall within Yucca Valley score similarly for the other two domains of the opportunity map (environment and education), suggesting economic attainment is the most important factor to improve access to opportunity for low and moderate resource areas. Existing neighborhoods in moderate resource areas along the Highway 62 corridor feature a median income that does not exceed \$87,100 (HCD 2020 Statewide median income) with up to 20-30 percent of the population experiencing poverty. Therefore, integrating above moderate-, moderate-, and lower-income units in moderate resource areas will disrupt Yucca Valley's current stratification of income levels by promoting mixed-income communities (see Figure 18 and Chart 2). The inclusion of lower income units in moderate resource areas will facilitate housing mobility opportunities for these households. Similarly, incorporating moderate-income units and lower-income units promotes mixed-income communities in the low resource area bounded to the south by Highway 62, the east by Highway 247 and north and west by Sunnyslope Drive to Shawnee Trail, Sunland Drive to Camino del Cielo Trail, Coyote Trail to Camino del Cielo Trail, Benecia Trail to Fairway Drive, and Pinon Drive to Rockaway Avenue. This area has an existing median income not

exceeding \$55,000 and between 20 to 30 percent of the population experiencing poverty. As discussed, households making less than \$35,000 – putting them in the very low-income category and likely concentrated in the low resource area in central Yucca Valley – impacts almost 41 percent of renting households and 45 percent of ownership households in Yucca Valley, making these households particularly susceptible to displacement risk. The construction of lower-income units in low resource areas will aid in reducing displacement risk for lower income households by increasing the supply of affordable housing, thereby reducing the impact of scarcity on rental prices. The Town remains committed to strategies to introduce affordable housing opportunities in high resource areas, especially as there are no sites anticipated for lower income units in high resource areas. In 2022, the Town removed specific plan requirements for the C-MU zone, thereby removing a governmental constraint to permitting a variety of housing types in the C-MU zone, including C-MU zoned properties in high resource areas. Additionally, the Town has included Program H1-3 to promote ADU development in high resource areas and Program H2-1 to implement strategies to support high density residential development in high resource areas.

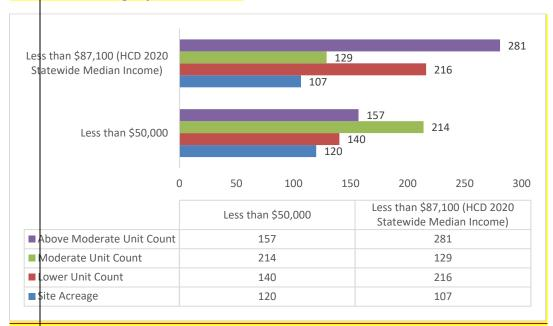
<u>Chart HTR-1</u>
<u>Units and Site Acreage by 2021 TCAC/HCD Opportunity Map Category</u>



Source: TCAC/HCD 2021; Town of Yucca Valley 2022

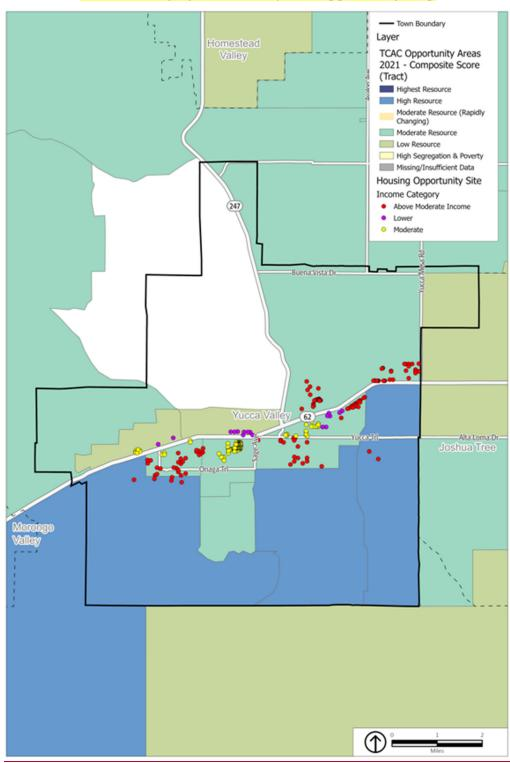


### Chart HTR-2 Units and Site Acreage by Median Income



Source: ACS (2015-2019), by block group; Town of Yucca Valley 2022

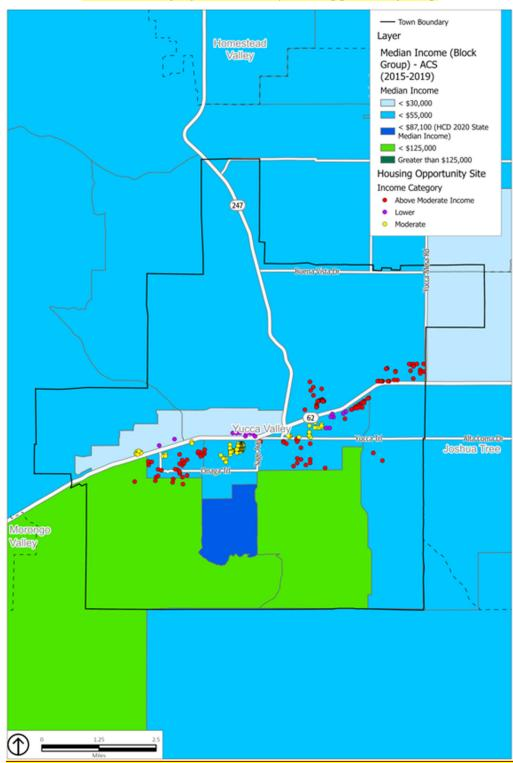
Figure HTR-17
Site Inventory by 2021 TCAC/HCD Opportunity Map



Source: TCAC/HCD 2021; Town of Yucca Valley 2022



Figure HTR-18
Site Inventory by 2021 TCAC/HCD Opportunity Map

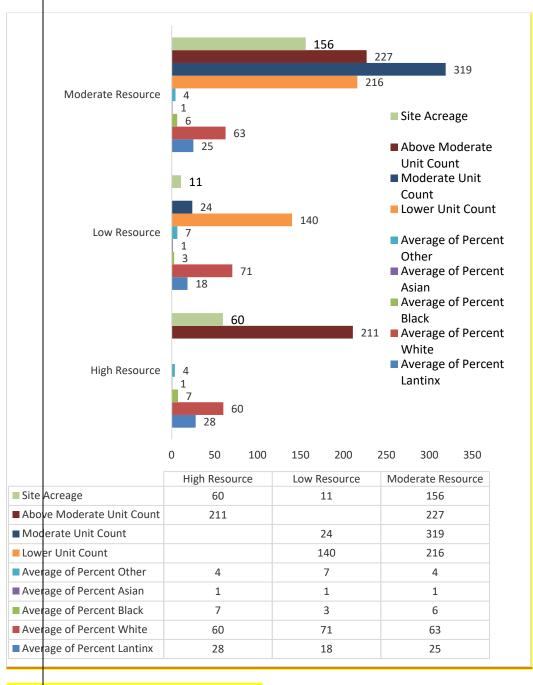


Source: ACS (2015-2019), by block group; Town of Yucca Valley 2022.

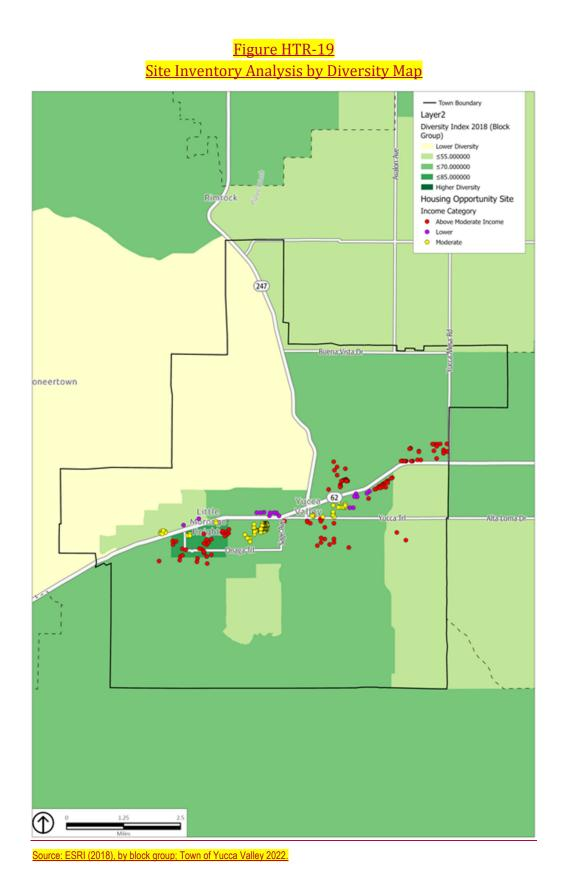
As identified in the assessment of fair housing, White (non-Hispanic) persons make up the majority of Yucca Valley's population. Chart HTR-3 demonstrates that across the 2021 TCAC/HCD Opportunity Map resource categories, the White population represents an overwhelming majority of the racial/ethnic population distribution, with Hispanic persons comprising the next largest proportion of the population. Chart HTR-3 shows the distribution of site acreage, unit count by income level, and percent of existing population for White, Hispanic, Asian, Black, and Other racial/ethnic groups in each resource category where sites are identified. As of 2018, areas designated as high resource have an existing population with the highest proportion of Hispanic residents (28 percent), highest proportion of Black residents (7 percent) and the lowest percent of White residents (60 percent). Conversely, areas designated as low resource have the highest concentration of White residents (71 percent) and the lowest proportion of Hispanic residents (18 percent) and Black residents (3 percent). As discussed, a White majority population has persisted in Yucca Valley since indigenous tribes were displaced in the 19th century, largely due to Yucca Valley's relatively slow growth depressed by a lack of resources, such as water and job opportunities. Yucca Valley has seen an increase in diversity since 2010 (Figures HTR-3 and HTR-4), particularly in moderate and high resource areas. With this in mind, the sites inventory supports a continued trend of growing diversity through increasing housing supply for all income levels (Figure HTR-19). In the low resource area bounded to the south by Highway 62, the east by Highway 247 and north and west by Sunnyslope Drive to Shawnee Trail, Sunland Drive to Camino del Cielo Trail, Coyote Trail to Camino del Cielo Trail, Benecia Trail to Fairway Drive, and Pinon Drive to Rockaway Avenue, where there is the highest proportion of White population, introducing additional low- and moderateincome units will allow lower-income non-White households to secure housing. Increasing housing supply in moderate and high resource areas along the Highway 62 corridor will provide housing mobility opportunities for residents of all socio-economic groups with close proximity to commercial areas, public transit, and potential job opportunities.



Chart HTR-3
Percent Racial/Ethnic Population, Unit Count, and Site Acreage by 2021 TCAC/
HCD Opportunity Map Category



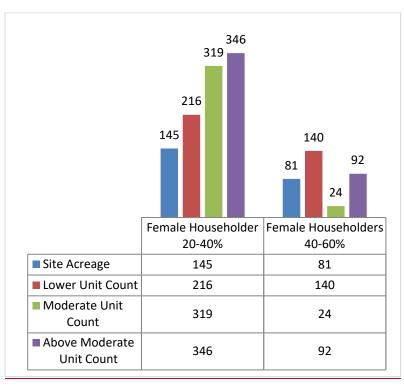
Source: ESRI (2018), by block group; Town of Yucca Valley 2022.





When looking at existing concentration of female headed households with children, Highway 62 creates a north-south divide, with higher concentration of female headed households (up to 43 percent) residing in neighborhoods north of Highway 62. This includes the both the moderate resource area along the Highway 62 corridor and the totality of the Yucca Valley's low resource area bounded to the south by Highway 62, the east by Highway 247 and north and west by Sunnyslope Drive to Shawnee Trail, Sunland Drive to Camino del Cielo Trail, Coyote Trail to Camino del Cielo Trail Benecia Trail to Fairway Drive, and Pinon Drive to Rockaway Avenue. Census tracts with a 43 percent concentration of female headed households with children correspond with a median income of \$30,594 (considered very low-income) and a poverty rate of nearly 28 percent, demonstrating a high risk for displacement for singleincome earner households. As established in the assessment of fair housing, increasing housing supply affordable to lower income households is a primary strategy to provide housing stability for female headed households with children. Importantly, the sites inventory primarily identifies lower income units in areas with the highest concentration of female headed households to address the displacement risk in low and moderate resource areas north of Highway 62 (see Chart HTR-4 and Figure HTR-20). While providing units for above moderate-income and moderate-income, lower income units account for 54 percent of the housing units anticipated on sites north of Highway 62. Lower income units may represent the majority of units anticipated north of Highway 62, but the majority of the total lower income units (60 percent) are identified in moderate resource areas located south of Highway 62. This effectively assists in reducing the concentration of female headed households north of Highway 62 while encouraging mixed-income communities and improves access to areas with higher opportunity. Similarly, while most moderate- and above moderate-income units have been identified in areas with a lower rate of female headed households, additional opportunities have been identified in areas of concentration.

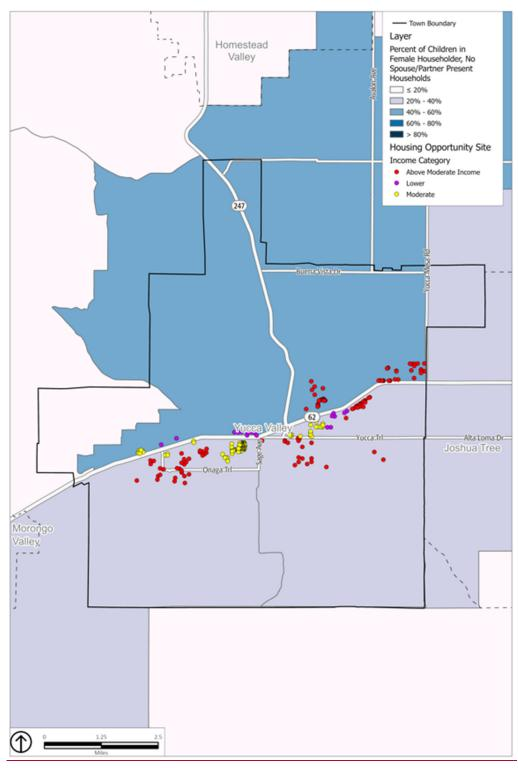
<u>Chart HTR-4</u>
<u>Unit Count and Site Acreage by Percent Female Headed Households</u>



Source: ACS (2015-2019), by tract; Town of Yucca Valley 2022.



Figure HTR-20
Site Inventory Analysis by Percent Female Headed Households with Children

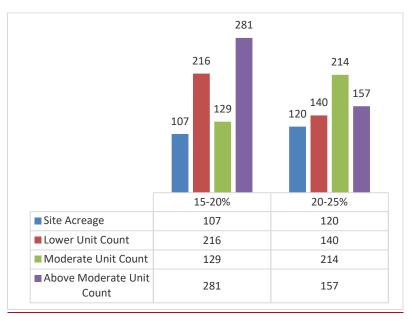


Source: ACS (2015-2019), by tract; Town of Yucca Valley 2022.

Chart HTR-5 reports that more site acreage falls within census tracts that have a higher proportion of the existing population with a disability (up to 24 percent). As shown in Figure 21, no one area of Yucca Valley has a concentration of residents with a disability. Southeastern Yucca Valley (bounded by Highway 62 to the north and Sage Avenue to the east) has a smaller population of persons with a disability; of a total census population of 7,470, an estimated 1,235 persons live with a disability (approximately 16 percent), In each of the census tracts where sites are identified, seniors only account for approximately 18 percent of the population with disabilities, indicating that the majority of the existing population living with a disability in Yucca Valley are adults less than 75 years. Of particular importance to persons with disabilities, the identified sites for all income levels are located within or in close proximity to the Highway 62 corridor, where residents have the most convenient access to services. While the High Desert as a whole has limited access to resources when compared to San Bernardino Valley, within Yucca Valley, the Highway 62 corridor has the most reliable access to resources and services important to persons with disabilities. The Highway 62 corridor, including areas designated as low, moderate, and high resource, has mixed commercial and residential, allowing residents with disabilities closer access to essential services such as jobs, health and social care facilities, and schools. For instance, Reach Out Morongo Basin (senior center) and the Yucca Valley library are less than a half mile from one another, equating to an approximately 10-minute walk. From Desert Arc (services for persons with disabilities, including adult day care), a person with disabilities can reach the Yucca Valley library in less than 15 minutes using one public transit line. Yucca Valley's grocery stores (including those with pharmacies) are all located along the Highway 62 corridor, and three are in the low resource area in north-central Yucca Valley (north of Highway 62 and west of Highway 247) proximate to sites designated for development affordable to lower income households. Compared to the rest of the town, the Highway 62 corridor has consistent paved roads, sidewalk, and more frequent public transit; northcentral Yucca Valley is served by MBTA's North Yucca Valley transit line, and south-central Yucca Valley is served by the South Yucca Valley transit line. By increasing the supply of affordable housing in low and moderate resource areas that coincide with existing resources for persons with disabilities, the identified sites support Yucca Valley's residents with disabilities.



<u>Chart HTR-5</u>
<u>Unit Count and Site Acreage by Population with Disability</u>



Source: ACS (2015-2019), by tract; Town of Yucca Valley 2022

Site Inventory Analysis by Population with a Disability Homestead Valley Percent Population with a Disability (Tract) - ACS (2015-2019) Percent of Population with a Disability < 10% 10% - 20% 20% - 30% 30% - 40% Housing Opportunity Site Income Category Above Moderate Income Lower Moderate Joshua Tree Morongo Valley

Figure HTR-21

Source: ACS (2015-2019), by tract; Town of Yucca Valley 2022



#### Potential Effects on Access to Opportunity

The 2021 TCAC/HCD methodology compares the characteristics of census tracts to support positive educational, economic, and longterm health on a regional basis; the census tracts that comprise Yucca Valley fall within the Inland Empire Region, which includes Imperial County, Riverside County, and San Bernardino County. As a rural jurisdiction situated in the High Desert of San Bernardino County, Yucca Valley features limited access to public transit, economic attainment, and educational attainment when compared to the urbanized areas of the Inland Empire, including the San Bernardino Valley. As identified by stakeholders that serve the rural High Desert during Housing Element outreach, factors including "commuting and transportation," "lack of access to public transportation," and "lack of jobs" keep the High Desert from being an area of opportunity. The Town's small population (approximately 22,082 residents in 2020, as shown in Table HTR-1) does not provide the critical mass to necessitate a variety of options; for example, the Town only has four schools within the town boundaries, including one high school and middle school. The rural nature of the Town does allow for healthier environmental conditions, and residents in all areas of the Town benefit from low levels of pollution, which severely impacts the long-term health of San Bernardino Valley residents.

Despite a relatively small population, Yucca Valley has a significant demand for housing at all income levels, including affordable housing. While Yucca Valley receives poor scores for factors such as job proximity and economic attainment when compared to the region, within Yucca Valley, access to opportunity improves along the Highway 62 corridor, which serves as the commercial corridor, is accessed by frequent transportation, and includes essential services for persons with disabilities, seniors, and other special needs groups. As discussed, the majority of census tracts that fall within Yucca Valley score similarly for the other two domains of the opportunity map, environment and education (see Figures HTR-23 and HTR-24), suggesting economic attainment is the most important factor to improve access to opportunity for low and moderate resource areas. As Highway 62 corridor offers the best opportunity within Yucca Valley to increase job opportunities and economic mobility, the Town intends to improve access to opportunity by identifying sites for lower-, moderate-, and above moderate-income households in central Yucca Valley surrounding Highway 62.

In addition to providing housing proximate to Highway 62 corridor, the Town commits to expanding access to opportunity through implementing Programs H1-3 and H3-7, which includes the following efforts:

<u>Transit: Meet with Morongo Basin Transit Authority and Omnitrans to identify unmet transit demand, particularly between the Morongo Basin and San Bernardino Valley.</u>

Job Opportunities: Partner with the County to promote CalWorks program.

<u>Anti-displacement:</u> Develop a targeted program connecting lower-income households with affordable homeownership and rental opportunities.

Community Engagement/Influence: Recruit residents from low resource neighborhoods in central and northwest Yucca Valley to serve on boards, committees, task forces and other local government decision-making bodies during the Town's next local election cycle. Distribute a survey assess what barriers exist to attending local Town and community meetings.

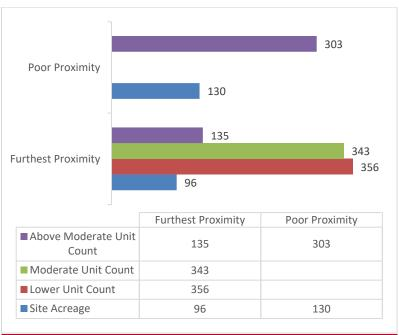
Housing Stability for Socio-economically Disadvantaged Students: Apply for resources to create housing opportunities for extremely low income (ELI) households. Coordinate with affordable and special needs housing providers to track ELI housing units produced and maintain affordability of existing housing.

As shown in Figure HTR-22 and Chart HTR-6, the sites identified to meet the Town's RHNA are located in block groups considered to have low access to job opportunities. No sites fall within block groups having better access to job centers than "Poor Proximity," with an overwhelming majority of units (834 total units) including all of the lower-income units fall within block groups with "Furthest Proximity" to job centers. When compared to regional job centers, particularly the employment opportunities in Ontario, San Bernardino, and Riverside, central Yucca Valley does not represent a strong employment center. However, when considering where to locate future housing for all income levels, and particularly lowerincome units, central Yucca Valley offers the most convenient access to jobs available within the Town. The northern and southern reaches of Yucca Valley are primarily residential, offering limited commercial uses with job opportunities. Ability to commute from southern or northern Yucca Valley to commercial areas along the Highway 62 is further limited by the lack of public transit in southern and northern Yucca Valley, likely due to the inconsistency of paved roads outside of central Yucca Valley. A described in the assessment



of fair housing, existing public transit primarily serves central Yucca Valley with regularity and reliable frequency, including service lines that provide access to neighboring cities that could provide job opportunities to residents, such as Twenty-Nine Palms.

Chart HTR-6 Unit Count and Site Acreage by Job Proximity



Source: HUD (2014-2017), by block group. Town of Yucca Valley 2022.

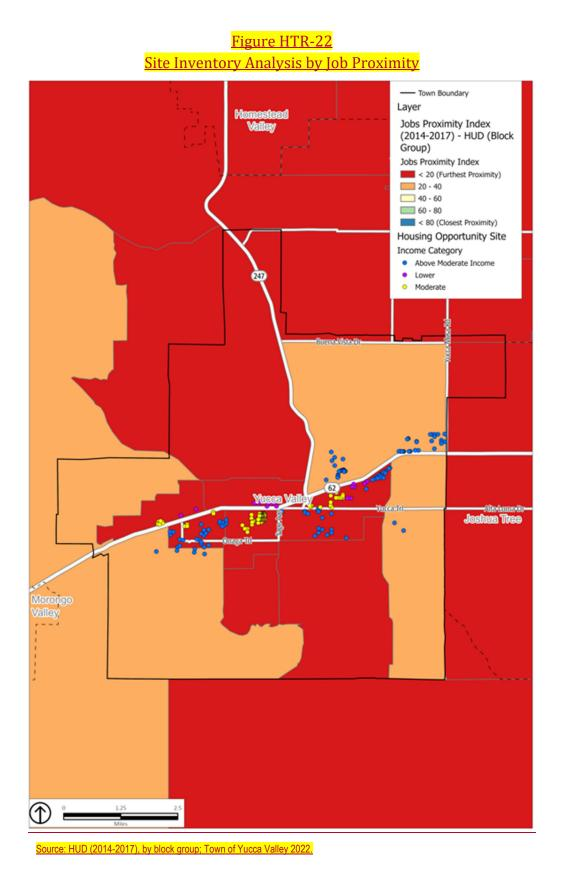
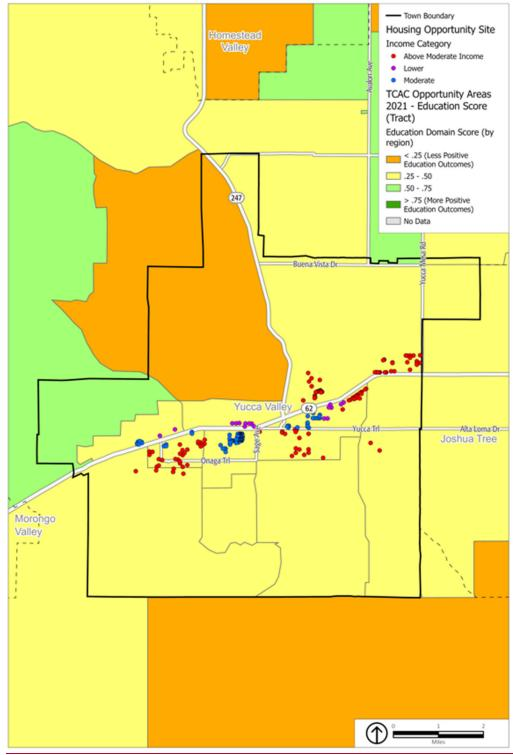




Figure HTR-23

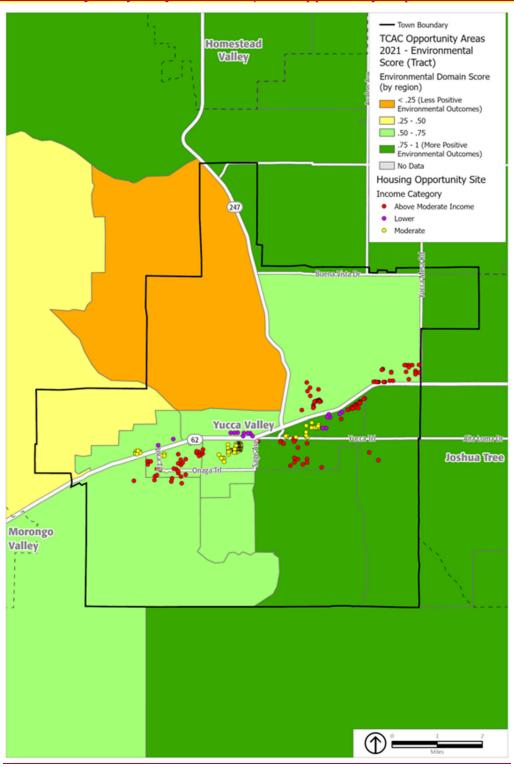
Site Inventory Analysis by 2021 TCAC/HCD Opportunity Map – Education

— Town Boundary
Housing Opportunity Site



Source: TCAC/HCD 2021; Town of Yucca Valley 2022

Figure HTR-24 Site Inventory Analysis by 2021 TCAC/HCD Opportunity Map – Environment



Source: TCAC/HCD 2021; Town of Yucca Valley 2022



#### Potential Effects on Disproportionate Housing

While overcrowding is not a significant issue in Yucca Valley, with less than 1 percent of owner-occupied households living in an overcrowded living situation and less than 2 percent of renteroccupied households in an overcrowded living situation (Table HTR-18), overpayment impacts both renting and homeowning households in Yucca Valley. When reviewing Figure HTR-25, Highway 62 again services as a north-south divide, with the low and moderate resource areas north of Highway 62 shows a higher concentration of renting households experiencing overpayment. The Town is actively combating this issue by identifying sites for affordable housing north Highway 62, where between 60 to 70 percent of renters experience overpayment (Chart HTR-7). This area represents a smaller site acreage (only 81 acres) than the site acreage identified in area with 30 to 40 percent of renting households experience overpayment. Importantly, 55 percent of the units planned in the area experiencing highest rates of overpayment, approximately 55 percent will be units affordable to lower income households (140 total units). Further, the 24 moderate units and 92 above moderate units anticipated on sites in this area will ease pressure on limited affordable housing stock by increasing the supply of total housing units. Increasing housing supply affordable to lower income households in low resource areas along Highway 62 is a primary anti-displacement risk strategy the Town will employ to ensure housing stability in low resource areas. As identified in the assessment of fair housing, improving housing stability through increasing housing supply for lower income households can have the additional benefits of improving student performance socioeconomically disadvantaged students and increasing diversity within Yucca Valley, particularly in low-resource areas that have a predominantly White population.

While units affordable to lower income households represent the majority of units anticipated for sites located in areas with overpayment rate between 60 to 70 percent, the incorporation of both moderate and above moderate units in these areas prevents a concentration of lower income units. As discussed with respect to income, Yucca Valley's exhibits concentrations of households based on income that largely reinforce the 2021 TCAC/HCD Opportunity Map. Introducing moderate-income units in low resource areas and above moderate- and lower-income units in moderate resource areas disrupts existing patterns to create mixed-income communities along the Highway 62 corridor. The majority of housing units for all income levels, including lower income units, are identified in areas where between 30 to 40 percent of renting households experience overpayment. These areas are designated as

moderate and high resource on the 2021 TCAC/HCD Map and therefore support the Town's housing mobility strategy to provide lower income households access to moderate and high resource areas, in addition to increasing housing supply for lower income households susceptible to displacement risk.

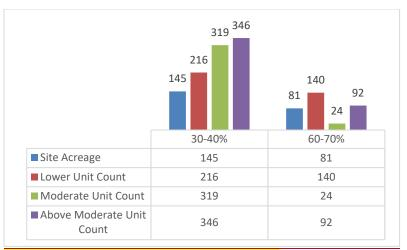
Within the low resource areas\_delineated by north of Highway 62 and east of Highway 247, there is a mix of lower-income and moderate-income inventory sites. In the low-resource area north of Highway 62, bounded to the south by Highway 62, the east by Highway 247 and north and west by Sunnyslope Drive to Shawnee Trail, Sunland Drive to Camino del Cielo Trail, Coyote Trail to Camino del Cielo Trail, Benecia Trail to Fairway Drive, and Pinon Drive to Rockaway Avenue, the available sites are zoned commercial-mixed use (lower income), Old Town Specific Plan districts (lower income), and multifamily residential (moderate income) allowing for integration of mixed incomes in the low resource area, addressing fair housing issues of income segregation. As discussed above, the categorization of low resource for areas in Yucca Valley is primarily due to economic factors, including median income and housing prices. This suggests that integration of development affordable to various incomes would improve the low-resource categorization in this area. In particular, the development of affordable housing in the low resource area along Highway 62 will address risk of displacement and homelessness for current residents by providing additional housing opportunities. Expanding affordable housing opportunities will alleviate the pressure for lower income families to seek housing options above there means, thereby decreasing the concentration of cost burdened rental families along Highway 62. In the high resource areas in southwest and southeastdelineated by Highway 62 to Kickapoo Trail, Navajo Trail to Acoma Trail, San Andreas Road to Sage Avenue, Onaga Trail to Balsa Avenue, Arcadia Trail to Avalon Avenue, and Highway 62 to the town boundaries Yucca Valley, while more above-moderate sites are located here, the RHNA sites are not limited to those suitable for development affordable to higher-income households. For instance, the high resource area in southwest Yucca Valley bounded by Acoma Trail to the east, Highway 62 to the north, and the town boundaries to the west and south, y includes sites zoned for multifamily residential that are suitable for providing housing affordable to lower income households. Through expanding affordable housing opportunities in Yucca Valley's high resource areas, the Town is addressing existing fair housing issues of segregation by income.



Where the outer reaches of Yucca Valley are primarily residential, central Yucca Valley has mixed commercial and residential, allowing residents of these areas closer access to essential services such as jobs, health and social care facilities, and schools, which can help lower overall cost of living and prevent lower-income residents from struggling to access essential services. Yucca Valley's grocery stores are all located along the Highway 62 corridor, and three are in the low resource area in north-central Yucca Valley (north of highway 62 and west of highway 247) in close proximity to sites designated for development affordable to lower income households. Compared to the rest of the town, central Yucca Valley has consistent paved roads and more frequent public transit; north-central Yucca Valley is served by MBTA's North Yucca Valley transit line, and south-central Yucca Valley is served by the South Yucca Valley transit line. Additionally, most of Yucca Valley's schools are within two miles of Highway 62 and accessible to development at all affordability levels. Locating affordable housing in central Yucca Valley along the Highway 62 corridor, delineated to the south by Highway 62, the east by Highway 247 and north and west by Sunnyslope Drive to Shawnee Trail, Sunland Drive to Camino del Cielo Trail, Coyote Trail to Camino del Cielo Trail, Benecia Trail to Fairway Drive, and Pinon Drive to Rockaway Avenue, is a key opportunity to improve access to opportunity for Yucca Valley's lower income households.

Yucca Valley has committed to programs to limit displacement risk to existing residents, particularly low-income residents most susceptible to displacement, resulting from new development. Because the sites identified offer a mixture of affordability in low, moderate, and high resource areas, low income residents will continue to have housing options. Yucca Valley will additionally expand opportunities for housing affordable housing through Programs H1-3, H2-1, H2-2, H3-1, H3-3, H3-4 and H3-5 that will curtail the risk of displacement for existing residents.

<u>Chart HTR-7</u>
<u>Unit Count and Site Acreage by Renter Overpayment</u>



Source: ACS (2015-2019), by census tract; Town of Yucca Valley 2022.



--- Town Boundary Layer2 Homestead Valley Percent of Renter Households for whom Gross Rent (Contract Rent Plus Tenant-Paid Utilities) is 30.0 Percent or More of Household Income (2015-2019) - ACS Tract Level < 20% 20% - 40% 40% - 60% 60% - 80% > 80% Housing Opportunity Site Income Category Above Moderate Income Lower Moderate Joshua Tree Morongo Valley

Figure HTR-25
Site Inventory Analysis by Renters Overpaying for Housing

Source: ACS (2015-2019), by census tract; Town of Yucca Valley 2022.

#### **Contributing Factors**

Through an evaluation of the Regional AI, input from Town staff, and this assessment of fair housing issues, the Town identified factors that contribute to fair housing issues in Yucca Valley, as shown in Table HTR-31.

While there are several strategies identified to address the fair housing issues, the most pressing barriers are the limited economic mobility and displacement risk, that may prevent lower-income households from securing safe and stable housing. Therefore, the Town has identified the factors that contribute to these issues as priorities in combatting fair housing issues. Facilitating place-based revitalization and anti-displacement risk strategies are the priority actions the Town will take to address existing issues of economic mobility and displacement risk in Yucca Valley.

The programs identified to support place-based revitalization and anti-displacement with the primary goal of increasing housing stability for lower income households in central Yucca Valley, include the following:

- Program H1-5: Continue to provide technical assistance to facilitate lot consolidation in the Old Town Specific Plan area and seek opportunities to streamline the approval process by meeting with developers annually to identify barriers to housing development.
  - Old Town Specific Plan falls in the Highway 62 corridor and this program supports increasing housing supply in the Highway 62 corridor.
- Program H1-8: The Town will review its Development Code to ensure compliance with AB 2162 related to allowing supportive housing. The Development Code will be reviewed to assess whether supportive housing is allowed without discretionary review in all zoning districts that allow multifamily housing or mixed-use development, including nonresidential zoning districts, as applicable.
  - Supportive housing is an important source of housing for persons vulnerable to displacement or that may have entered into homelessness. Removing barriers to develop supportive housing reduces displacement risk for vulnerable populations.



- Program H2-1: Concentrate higher density residential with a variety of unit sizes in proximity to public transit, public facilities, and commercial uses. This will create an accessible and convenient living environment for seniors, persons with disabilities, and lower income families.
  - The Highway 62 corridor offers connection to existing public transit, public facilities (including schools and the Yucca Valley library), and essential commercial uses. Prioritizing housing near public transit, public facilities, and commercial uses supports increasing housing supply in the Highway 62 corridor.
- Program H2-2: Encourage developers of affordable or agerestricted housing to confer with local public transportation providers to ensure adequate service to the project area as feasible.
  - The Highway 62 corridor offer connection to existing public transit, providing frequent and reliable services both within Yucca Valley and to nearby jurisdictions that offer services to lower income households and seniors, including Twenty-Nine Palms.
- Program H2-7: Continue to enforce Town Codes on property development and maintenance. Use the Code Enforcement program as the primary tool for the Town to identify and confirm dwelling units that are unsafe to occupy and initiate appropriate action to bring substandard housing units into compliance for the improvement of overall housing conditions in Yucca Valley.
  - Maintaining and/or improving housing conditions, particularly for lower income households, is important anti-displacement measure to protect lower income households from living in, or end up displaced from, substandard housing.
- Program H3-1: Continue to seek additional financial resources, including Low Income Housing Tax Credits, for the construction of deed-restricted affordable housing projects. In addition, assist qualified developers, nonprofit organizations, and agencies in the preparation of applications for county, State, and federal housing grants and loans for the construction of lower- and moderate-income housing in Yucca Valley, prioritizing opportunities in the Highway 62 corridor to facilitate place-based revitalization.

- This program supports increasing supply lower income housing units in Highway 62 corridor, including units that will remain affordable through deed restrictions.
- Program H3-3: Maintain membership in the San Bernardino County Urban County Consortium and attend regular meetings to participate in the County's efforts to obtain federal funding for affordable housing and community development, prioritizing opportunities in the Highway 62 corridor.
  - Utilizes regional housing efforts to increase housing supply in the Highway 62 corridor.
- Program H3-5: Continue to distribute San Bernardino County lower- and moderate-income rental housing, homebuyer assistance program information, and materials for developers that detail the programs available to lower and moderate income households and developers at Town Hall and on the Town's website. In addition, meet with developers annually to promote these options for affordable housing development.
  - Accessing homeownership and rental opportunities is an important strategy to mitigate displacement risk and maintain housing stability.
- Program H3-7: Ensure that the needs of extremely low-income households, including homeless youth, are specifically considered in local housing programs. The Town will coordinate with affordable and special needs housing providers to track the number of extremely low-income units produced and preserved to maintain the affordability of existing housing affordable to extremely low-income households.
  - As extremely low income households are often the most at-risk of displacement and entering homelessness, increasing stable housing opportunities for extremely low income households is an important strategy to offer housing stability for these households.
- Program H4-1: Assist, as needed, in the preservation of 165 subsidized units.
  - Preserving exiting subsidized units prevents the displacement of households should the units convert to market rate.



- Program H5-3: The fair housing program includes a number of program commitments, including specific actions that support place-based revitalization and anti-displacement efforts. The quantifiable results of the program actions include:
  - Appointing at least 3 residents from low resource neighborhoods to local boards, committees, task forces, and/or government decision making bodies.
  - Meeting with school districts within one year of Housing Element adoption to determine what, if any, outside factors impede student performance that can be alleviated, such as stable housing opportunities, childcare opportunities for working parents, and more. If such a need for such a program or specific issues are identified, the Town will pursue solutions.
  - Increase the number of qualifying households that can access homeownership opportunities utilizing the San Bernardino County homebuyer assistance program by 5 households and the number of qualifying households that can access rental opportunities by 15 households.
  - Assist 16 lower income households access rental opportunities with subsidized housing assistance,
  - Within one year of adoption, partner with San Bernardino County to promote CalWorks program to provide assistance for eligible low income families with children to meet basic needs and enter or re-enter the workforce
  - Reviewing the Development Code to alleviate constraints on small business establishment so interested residents located in rural areas are able to secure home occupation permits.
  - Engage the County to establish opportunities to provide at least annual events where Town and County staff go to communities (such as the neighborhoods in low resource areas along Highway 62 and in northern Yucca Valley) to connect residents with resources and training.

Table HTR-31 Factors That Contribute to Fair Housing Issues

AFH Identified Fair Housing Issues	Contributing Factor	Meaningful Action
		Program H1-3 to encourage housing types that address needs of small, lower-income households (ADUs and SROs) in neighborhoods designated as high resource in south Yucca Valley
	Availability of rentals that accept Housing Choice Vouchers	Program H1-8 to review the Development Code to ensure compliance with AB 2162 related to allowing supportive housing. The Development Code will be reviewed to assess whether supportive housing is allowed without discretionary review in all zoning districts that allow multifamily housing or mixed-use development, including nonresidential zoning districts, as applicable
Concentration of low-income households	Concentration of more affordable housing (multifamily, mobile home park) in low-resource area along Highway 62 corridor  Neighborhoods in south Yucca Valley with large lots bordering/within the foothills are more desirable, therefore more costly, than in central and north Yucca Valley	Program H2-1 to encourage higher density residential in neighborhoods to designated as high resource_areas in south Yucca Valley  Program H2-2 to encourage development of affordable housing close to transit and other essential services  Program H3-4 to expand Section 8 housing assistance through meeting with property owners in neighborhoods designated as high resource in south Yucca Valley  Program H5-3 to develop a targeted program connecting lower-income households with affordable homeownership and rental opportunities. Recruit residents from low resource neighborhoods in central and northwest Yucca Valley to serve on boards, committees, task forces and other local government decision-making bodies during the Town's next local election cycle. Distribute a survey assess what barriers exist to attending local Town and community meetings



Table HTR-31
Factors That Contribute to Fair Housing Issues

AFH Identified Fair Housing Issues	Contributing Factor	Meaningful Action
Displacement of lower income residents and overpayment for housing by renters	Increase in short-term rentals throughout Yucca Valley Unaffordable cost of living, including housing costs, leading to cost-burdened residents Lack of partnerships with affordable housing developers Concentrated poverty in low resource areas	Program H1-3 to encourage housing types that address needs of small, lower-income households (ADUs and SROs) in neighborhoods designated as high resource in south Yucca Valley  Program H2-1 to encourage affordable, higher density residential into high resource areas in neighborhoods designated as high resource in south Yucca Valley  Programs H3-1 and H3-3 to seek funding sources for affordable housing development both in neighborhoods in high resource areas in south Yucca Valley and in moderate and low resource areas in central and northwest Yucca Valley, addressing issues of income segregation through expanding affordable housing opportunities.  Program H5-3 to monitor the impacts of the growth of short-term rentals on long-term housing options. Recruit residents from low resource neighborhoods in central and northwest Yucca Valley to serve on boards, committees, task forces and other local government decision-making bodies during the Town's next local election cycle. Distribute a survey assess what barriers exist to attending local Town and community meetings  Program H5-3 to develop a targeted program connecting lower-income households with affordable homeownership and rental opportunities  Program H3-7 to apply for resources to create housing opportunities for extremely low income (ELI) households. Coordinate with affordable and special needs housing providers to track ELI housing units produced and maintain affordability of existing housing

Table HTR-31
Factors That Contribute to Fair Housing Issues

AFH Identified Fair Housing Issues	Contributing Factor	Meaningful Action						
		Program H2-1 to encourage higher density residential in neighborhoods  designated as high resource- in south Yucca Valley to encourage higher  density residential into high resource areas						
		Program H2-2 to encourage development of affordable housing close to transit and other essential services-						
Concentration of	Concentration of more affordable housing (multifamily, mobile home park) in low-resource area along Highway 62 corridor	Program H3-4 to expand Section 8 housing assistance through meeting with property owners in neighborhoods designated as high resource in south Yucca Valley						
female-headed households	Neighborhoods in south Yucca Valley with large lots bordering/within the foothills are more desirable, therefore more costly, than in central and north Yucca	Program H3-6 to continue to distribute information about San Bernardino County programs for low income households, including low income housing and homebuyer assistance programs						
	Valley	Program H5-3 to develop a targeted program connecting lower-income households with affordable homeownership and rental opportunities						
		Program H3-7 to apply for resources to create housing opportunities for extremely low income (ELI) households. Coordinate with affordable and special needs housing providers to track ELI housing units produced and maintain affordability of existing housing						
	Limited variety of housing types to meet a range of incomes	Program H1-3 to encourage housing types that address needs of small, lower-income households (ADUs and SROs) in neighborhoods designated as high resource in south Yucca Valley						
Concentration of persons with disabilities	Availability of rentals that accept Housing Choice Vouchers	Program H2-1 to encourage higher density residential neighborhoods designated as high resource in south Yucca Valley						
	Cost of rehabilitation or repair	into high resource areas  Program H2-2 to encourage development of affordable housing close to transit and other essential services						



Table HTR-31

Factors That Contribute to Fair Housing Issues

AFH Identified Fair Housing Issues	Contributing Factor	Meaningful Action
		Program H3-6 to continue to distribute information about San Bernardino County programs for low income households, including low income housing and homebuyer assistance programs  Program H1-7 to amend the Development Code to permit residential care facilities serving seven or more people with a Site Plan and Design Review Permit in all zones that permit residential uses of the same type
Access to public transit	Lack of paved roads outside of central Yucca Valley  No direct transit between the Morongo Basin and San  Bernardino Valley	Program H2-2 to encourage development of affordable housing close to transit and other essential services  Program H5-3 to Meet with Morongo Basin Transit Authority and Omnitrans to identify unmet transit demand, particularly between the Morongo Basin and San Bernardino Valley.
Less positive economic outcomes for households in the Highway 62 corridor and in north Yucca Valley west of Highway 247	Limited access to jobs for persons without post-secondary school education attainment  Wages for employment opportunities for persons without post-secondary school education attainment have not kept pace with rising housing costs  Lower median incomes in low-resource areas in the Highway 62 corridor and in north Yucca Valley west of Highway 247  Lower home values in low-resource areas in the Highway 62 corridor and in north Yucca Valley west of Highway 247	Program H2-2 to encourage development of affordable housing close to transit and other essential services  Program H5-3 to partner with the County to promote CalWorks program.  Develop a targeted program connecting lower-income households with affordable homeownership and rental opportunities. Recruit residents from low resource neighborhoods in central and northwest Yucca Valley to serve on boards, committees, task forces and other local government decision-making bodies during the Town's next local election cycle. Distribute a survey assess what barriers exist to attending local Town and community meetings

Table HTR-31 Factors That Contribute to Fair Housing Issues

AFH Identified Fair Housing Issues	Contributing Factor	Meaningful Action
Access to proficient schools and student performance for students experiencing homelessness and socio-economically disadvantaged students	Availability of high-ranked elementary schools to serve the low-resource area along Highway 62 corridor  Concentration of more affordable housing (multifamily, mobile home park) in low-resource area along Highway 62 corridor  Limited variety of housing types to meet a range of incomes  Availability of rentals that accept Housing Choice Vouchers	Program H1-8 to review regulations for supportive housing to comply with State law and encourage development  Program H2-1 to encourage higher density residential neighborhoods designated as high resource in south Yucca Valley to encourage higher density residential into high resource areas  Program H2-2 to encourage development of affordable housing close to transit and other essential services  Program H3-4 to expand Section 8 housing assistance Program H3-4 to expand Section 8 housing assistance through meeting with property owners in neighborhoods designated as high resource in south Yucca Valley  Program H3-7 to apply for resources to create housing opportunities for extremely low income (ELI) households. Coordinate with affordable and special needs housing providers to track ELI housing units produced and maintain affordability of existing housing



This page intentionally left blank.

### 3 **CONSTRAINTS AND RESOURCES**

#### Nongovernmental Constraints 3.1

Nongovernmental constraints on the development of housing include market and environmental factors. Market factors such as financing, land prices, and construction costs can result in high costs that are passed on to the buyer or renter. Environmental constraints on housing include hazards and limits to infrastructure that could make development infeasible. These are constraints that the Town of Yucca Valley cannot control.

### Availability of Financing

Interest rates are determined by national policies and economic conditions. Since 2000, the 2008 housing market recession and the COVID-19 pandemic have caused volatility and unpredictability in the lending and financial market. This affected the financial feasibility of building new homes, producing affordable housing, and securing a mortgage. Just in the last two years, interest rates for loans have decreased from over 4 percent to nearly 2 percent. Most home loans require a down payment of at least 3 percent and households with income-debt ratios above 43 percent are typically not eligible for a mortgage.

Although interest rates on mortgages are low, lending requirements are more stringent than in the early 2000s, when stated-income loans were available. For loans insured under the Federal Housing Administration, down payment requirements are a minimum of 3.5 percent, and mortgage insurance rates are required for the life of the loan if the down payment is less than 10 percent. For conventional loans, a down payment as low as 3 percent can be permitted, but most lenders offer loans for down payments ranging from 5 to 20 percent. Either way, the property requirements, debtto-income ratio and credit requirements, and available capital for a down payment affect a household's ability to purchase. This constraint reaches nationwide and is not unique to the Town of Yucca Valley.



### Land Prices

The cost of housing development includes the price of purchasing a lot. The zoning for the site (development potential), access to the site, existing improvements, location in town, and views also affect the cost of raw land. In Yucca Valley, land costs range from \$16,000 to \$900,000 for residential lots, depending on location and size of lots, with an average cost per acre of \$57,717. Vacant lots smaller than three acres typically cost less than \$100,000. Lots larger than three acres typically cost between \$120,000 and \$500,000 based on location and the ability to subdivide the property. Large lots in the San Bernardino Mountain foothills with views of the town tend to be more expensive than homes elsewhere in town.

### **Construction Costs**

The cost of construction primarily depends on the cost of materials and labor, which are influenced by market demand. The cost of construction will also vary based on the type of unit and quality of amenities included. The cost of labor is based on a number of factors, including housing demand, the number of contractors in the area, and the unionization of workers. The cost of labor is typically two to three times the cost of materials. In 2020, construction costs in Yucca Valley were estimated to be \$131 per square foot for a single-family home and \$123 per square foot for an apartment building.

Prefabricated, factory-built housing types offer significant decreases in material and labor costs. Manufactured homes and mobile homes are popular and affordable alternatives to traditional single-family detached housing in Yucca Valley.

### **Environmental Constraints**

The California Environmental Quality Act requires that new development proposals are reviewed for potential impacts to the environment. The presence of biological resources, geologic or seismic hazards, and other environmental issues can affect the location of development or type of conditions imposed on certain projects to mitigate environmental impacts.

### Wildfires

Wildfires are a regular part of the ecosystem in large sections of California, and they have occurred occasionally near Yucca Valley. Several parts of Yucca Valley lie either within or adjacent to fire hazard zsones that vary in severity. Some of these areas have natural ecosystems that allow them to adaept or recover from wildfires. Some residential neighborhoods and sites listed in the Sites Inventory are vulnerable to fire risks in Yucca Valley. The Safety Element requires mitigation measures to protect and minimize fire risk to existing homes and sites identified in the Sites Inventory. Those policies are listed below:

- Policy S 4-8: Require proposed development in Very High Fire Hazard Severity Zones to be located where fire and emergency services are available or will be constructed as part of the proposed development activities.
- Policy S 4-9: Require that conceptual landscaping plans for development in Very Fire Hazard Severity Zones identified by CAL FIRE and mapped in the Safety Element be reviewed by the Planning Department and Fire Protection District prior to the issuance of development permits. The conceptual landscaping plan of the proposed development shall, at a minimum, include:
  - Site plan, planting plan, planting palette, and irrigation plan to reduce the risk of fire hazards with consideration to site conditions, including slope, structures, and adjacencies.
  - Defensible space maintenance plan.
  - Provision of multiple points of ingress and egress to improve evacuation and emergency response access and adequate water infrastructure for water supply and fire flow, and fire equipment access.
- Policy S 4-10: Require all new development projects with land classified as Very High Fire Hazard Severity Zones (VHFHSZs; Section 51177) or within areas defined as a wildland-urban interface, to prepare a long-term comprehensive fuel reduction and management program, including provisions for multiple points of ingress and egress to improve evacuation and emergency response access and adequate water infrastructure for water supply and fire flow, and fire equipment access.



 Policy S 4-13: Require project-specific fire-prevention plans and fuel modification around homes and subdivisions in areas of VHFHSZs.

These policies will enhance public safety without significantly augmenting the cost of development. Therefore, fire hazards pose a mitigatable constraint to housing in Yucca Valley.

### Earthquakes

Like many communities in Southern California, Yucca Valley is in an area of seismic activity. Several faults traverse the town. Development around these faults is subject to the Alquist-Priolo Act, which can require setbacks from faults when necessitated by the findings of geotechnical studies. This could also potentially necessitate additional retrofits or more limited building capacity on available parcels.

#### Flood Hazards

Flooding is an environmental concern in Yucca Valley and other desert communities, where brief but intense seasonal storms can cause flash flooding. Development in the Federal Emergency Management Agency's 100-year flood zone is subject to flood insurance requirements. The highest density zones are primarily in the urban core of the community where the most improvements to the drainage system have been implemented.

The Town collects development impact fees to develop the drainage infrastructure necessary to accommodate new growth while protecting the public from flooding hazards. The impact fees vary depending on the type of development and may pose a constraint to development.

Some residential neighborhoods and sites listed in the Sites Inventory are vulnerable to flooding in Yucca Valley. The Safety and Conservation and Open Space Elements of the General Plan provide goals and policy guidance to address local environmental issues, including protection from flooding risks. These elements are being updated concurrently with the Housing Element, and the policies listed below will minimize flooding impacts on residential development and sites in the Sites Inventory in Yucca Valley:

 Policy S 3-6: Discourage development within the 100-year floodplain. Where not feasible or existing development is within the 100-year flood zone, require development to be consistent with FEMA floodplain regulations to minimize risks associated with flood hazards.

 Policy S 3-10: Locate new development and/or critical facilities and infrastructure outside of flood hazard zones, to the extent feasible. The Town of Yucca Valley shall apply a minimum level of acceptable risk and disapprove projects that cannot incorporate adequate flood mitigation to the satisfaction of the Building Official or other responsible agency.

These policies will enhance public safety without significantly augmenting the cost of development. Therefore, flooding risks pose a mitigatable constraint to housing in Yucca Valley.-

### Infrastructure Constraints

The capacity of infrastructure can constrain development potential. In the past, residential development occurred without paving roads or providing sidewalks. Infrastructure in Yucca Valley can vary by neighborhood because on- and off-site improvement requirements have changed over time. Today, development plans are coordinated with the Planning Department, Public Works Department, Hi-Desert Water District (HDWD), and Morongo Basin Transit Authority.

Some infrastructure improvements, like roads, water, and septic/sewer systems, influence the location and density of land uses. The Housing Element must identify adequate sites that will be available for residential development during the planning period. The identified sites must have appropriate supporting services and facilities, such as roads, water, and sewer, during the planning period of this Housing Element.

### Water

Similar to other desert communities, the Town of Yucca Valley has a limited potable water supply. HDWD provides potable water services to over 24,000 people through more than 10,000 connections in Yucca Valley and a portion of the unincorporated area of San Bernardino County. HDWD water sources include groundwater from two basins, the Ames Valley Basin and the Warren Valley Basin. The Ames Valley Basin yields about 700 acre-feet of water per year, and the Warren Valley Basin provides the majority of the HDWD's water supply, about 2,500 acre-feet per year.

HDWD has limited water rights to extract water from the Warren Valley Basin and is responsible for purchasing supplemental water to offset the amount it extracts in order to prevent an overdraft. In addition, HDWD has installed recharge facilities to increase domestic supplies. The Morongo pipeline was built and financed in part by HDWD to import Mojave Water Agency water. HDWD



expects to buy supplemental water from the Mojave Water Agency, when available, to recharge the Warren Valley Basin. HDWD reports no known issues with water service and sufficient water capacity for current town residents and any anticipated growth of the area. In addition, HDWD reports no known issues with the quality or quantity of water from private wells not served by the HDWD. HDWD's practices do not pose a constraint to new housing development during the planning period.

### Septic and Sewer

For many years, residents in Yucca Valley were served by septic systems. As a result, 287 million gallons of untreated wastewater would infiltrate a nearby aquifer each year. In 2011, the Regional Water Quality Control Board passed a resolution prohibiting discharge from septic systems in parts of Yucca Valley to protect the groundwater from further contamination. HDWD developed a plan to construct a centralized sewer system with over 75 miles of pipes to transport wastewater to a new wastewater treatment and reclamation facility, constructed to meet State standards and keep local water safe and reliable. Project construction is divided into three phases, prioritizing construction of the water reclamation facility and connections to residential uses, with project completion in January 2022. Construction of the water reclamation facility was completed in early 2020, and it began operation soon after. All of the sites identified to meet the RHNA are within this first phase of sewer system development and are now served by HDWD wastewater infrastructure. With sewer service now available for residential uses in the town, there is greater potential for new singlefamily attached and multifamily housing types during the planning period. Residential properties are charged sewer maintenance fees annually as part of property taxes in proportion to the amount of wastewater generated by the property type. HDWD monitors wastewater and groundwater quality in compliance with the State and reports no known issues with wastewater service as well as sufficient capacity for current town residents and any anticipated growth of the area.

#### Electric and Internet Service

Future housing development is anticipated in an area currently served (or immediately adjacent to areas served) by electricity and internet service, and utility providers have the planning and capacity to serve future growth in the area. There are some undeveloped areas without services, which is typical in the High Desert region, and while satellite internet is available, it is not generally fast or effective.

### Summary of Service Capacity

Based on information provided by the HDWD, the water and sewer provider has the water and wastewater infrastructure needed to meet future demands. The continued collection of connection fees and sewer maintenance fees and current plans for infrastructure expansions will ensure that growth does not outpace HDWD's ability to serve it prior to 2029. Therefore, infrastructure does not present a constraint for future development of affordable housing prior to 2029.

There is also electricity and internet service available for sufficient sites to address the Town's RHNA.

#### 3.2 **Governmental Constraints**

Various government controls influence housing development in the town to protect public health, safety, and welfare. These controls can decrease the feasibility and affordability of building housing. Potential governmental constraints include land use regulations, building codes, on- and off-site improvements, permitting procedures, and application and development impact fees. State law requires the housing element to analyze potential constraints to the production, maintenance, and improvement of housing, including for persons of all income levels and persons with disabilities.

### Land Use Regulations

Development in Yucca Valley is guided by the goals and policies of the General Plan and specific use and development standards in the Development Code. The General Plan establishes land use designations and density and intensity ranges throughout town. The adopted General Plan Land Use Element includes 12 residential land use designations, a mixed-use category that allows residential and commercial development, four commercial-use designations, one industrial-use designation, and the Old Town Specific Plan that allows a range of housing types. Rather than constraining development, the Old Town Specific Plan was designed as a development tool to encourage and facilitate new investment in vacant and underutilized parcels in the community core. The Specific Plan allows commercial, light industrial, and high density residential uses in a horizontal or vertical mixed-use environment. The Specific Plan allows up to 1,116 units at densities up to 40 units per acre. Table HTR-32 shows the General Plan land use categories that allow for residential uses and their characteristics.



Table HTR-32 General Plan Land Use Categories Permitting Residential Uses

General Plan Land Use Designation	Corresponding Zoning District(s)	Density Allowed in General Plan (Units per Acre)	Typical Housing Types			
Hillside Residential (HR)	R-HR	1 du/20 ac	Single-family residences			
Rural Living (RL-10 or RL-5)	R-L-10, R-L-5	1 du/10 ac, 1 du/5 ac	Single-family residences			
Rural Residential (RR-2.5, RR-1, RR-0.5)	R-L-2.5, R-L-1	1 du/2.5 ac, 1 du/ac, 2 du/ac	Single-family detached residences			
Low Density Residential (LDR)	R-S-2, RS-3.5, RS- 5	2.1 – 5.0 du/ac	Single-family detached and attached residences			
Medium Density Residential (MDR)	R-M-4, R-M-8,	5.1 – 8.0 du/ac	Single-family detached and attached residences			
Medium High Density Residential (MHDR)	R-M-10, R-M-14	8.1 – 14.0 du/ac	Single-family detached, attached, and multifamily residences including townhomes, apartments, stacked flats, and courtyard and patio homes			
Mixed Use – Town Center (MU)	C-MU	25 du/ac	High density residential land uses			
Mixed Use – Civic Center (MU)	C-MU	25 du/ac	High density residential land uses			
Commercial (C)	C-G, C-N		Special needs housing types such as single-room occupancy units, child day care, residential care, and emergency shelters			

Source: Town of Yucca Valley, Code of Ordinances, Title 9 Development Code, April 2021; General Plan, 2014.

Residential Uses and Development Standards

The Town regulates the type, location, density, and scale of residential development, primarily through the Development Code. Zoning regulations seek to protect and promote the health, safety, and general welfare of residents and to implement the policies of the General Plan. The Zoning Ordinance also preserves the character and integrity of existing neighborhoods. The Town maintains the current Development Code with zoning and development standards on the County-Town website. Table HTR-33 shows how various residential uses are permitted in Yucca Valley.



This page intentionally left blank.

Table HTR-33
Residential Uses Permitted by Zone

Use	R-HR	R-L-1	R-L-2.5	R-L-5	R-L-10	R-M-4	R-M-8	R-M-10	R-M-14	R-S-2	R-S-3.5	R-S-5	C-C	C-G	C-O	C-MU	C-N	1	отіс	отми	OTCR
Single-family	Р	Р	Р	Р	Р	Р	Р	Р	Р	Р	Р	Р	Х	Х	Х	Х	Х	Х	Х	Х	Х
Townhome	Х	Х	Х	Х	Х	Х	Х	Х	Х	Х	х	Х	Х	Х	Х	X	X	X	Р	Р	Р
Multifamily (1–3 units)	Х	Х	Х	Х	Х	Р	Р	Р	Р	Х	Х	Х	Х	Х	Х	X	Х	Х	Р	Р	Р
Multifamily (4 or more units)	Х	Х	Х	Х	Х	SPR	SPR	SPR	SPR	Х	х	Х	Х	Х	Х	X	X	X	Р	Р	Р
Manufactured homes	Р	Р	Р	P	Р	Р	Р	Р	Р	Р	Р	Р	Х	Х	X	Х	Х	Х	Х	Х	Χ
Mobile homes	Р	Р	P	P	Р	Р	Р	Р	Р	Р	Р	Р	Х	Х	Х	X	X	X	Х	Х	X
Mobile home parks	CUP	Х	Х	Х	Х	Х	Х	Х	Х	Χ											
Accessory dwelling	Р	Р	Р	Р	Р	Р	Р	Р	Р	Р	Р	Р	Х	Х	X	X	X	X	Х	Х	X
Mixed-use development	Х	Х	Х	Х	Х	Х	Х	Х	Х	Х	Х	Х	Х	S	X	S <u>PR</u>	Х	Х	P <sup>4</sup>	Р	Р
Planned residential development	PD	Х	Х	Х	X	X	X	Х	Х	X											
Single-room-occupancy units	Х	Х	Х	Х	Х	Х	Х	Х	Х	Х	Х	Х	Х	CUP	Х	CUP	CUP	CUP	Х	Х	Χ
Child day care (small family)	Р	Р	Р	Р	Р	Р	Р	Р	Р	Р	Р	Р	Х	CUP	X	SPR	SUP	X	X	Х	Х
Child day care (large family)	SUP	Х	CUP	Х	CUP	CUP	Х	Х	Х	Χ											
Child day care center	CUP	Х	CUP	X	CUP	CUP	X	Х	Х	X											
Residential care facilities (social care facility) (≤ 6 beds)	Р	Р	Р	Р	Р	Р	Р	Р	Р	Р	Р	Р	х	CUP	Х	CUP	CUP	Х	х	Х	Р
Residential care facilities (social care facility) (≥ 7 beds)	CUP	Х	CUP	X	CUP	CUP	Х	х	X	Р											
Emergency shelter	Х	Х	Х	Х	Х	Х	Х	Х	Х	Х	Х	Х	х	Х	Х	Х	Х	SUP	х	х	Х
Transitional housing	P <sup>1</sup>	X <sup>1</sup>	CUP <sup>1</sup>	X <sup>1</sup>	CUP <sup>1</sup>	CUP <sup>1</sup>	X <sup>1</sup>	P <sup>1</sup>	P <sup>1</sup>	P <sup>1</sup>											
Supportive housing	P <sup>2</sup>	X <sup>2</sup>	CUP <sup>2</sup>	X <sup>2</sup>	CUP <sup>2</sup>	CUP <sup>2</sup>	X <sup>2</sup>	P <sup>2</sup>	P <sup>2</sup>	P <sup>2</sup>											
Caretaker housing	Х	Х	Х	Х	Х	Х	Х	Х	Х	Х	Х	Х	Х	Х	Х	Х	Х	Х	Х	Х	Х
Boarding house	Х	Х	Х	Х	Х	Х	Х	Х	Х	Х	Х	Х	Х	Х	Х	Х	х	Х	Х	Х	Х
Interim housing – labor camps (farmworker housing)	х	Х	х	х	Х	х	х	х	Х	х	Х	х	х	Х	х	Х	Х	X	Х	Х	Х
Low barrier navigation center <sup>3</sup>	Х	Х	Х	Х	Х	Х	Х	Х	Х	Х	Х	Х	Х	Х	Х	Х	Х	Х	Х	Х	Х

Zoning Districts:

R-HR: Residential-Hillside Reserve

R-S-2: Residential, Single Family (2du/ac)

R-L-1: Rural Living (1 ac)
R-M-4: Residential, Multifamily (4 du/ac)
R-M-8: Residential, Multifamily (8 du/ac)

R-M-8: Residential, Multifamily (8 du/ac)
R-S-3.5: Residential, Single Family (3.5 du/ac)

R-L-5: Rural Living (5 ac)

R-M-10: Residential, Multifamily (10 du/ac)

R-S-5: Residential, Single Family (5 du/ac)

R-L-10: Rural Living (10 ac)

R-M-14: Residential, Multifamily (14 du/ac)

Permit required:

P: Permitted CUP: Conditional Use Permit SUP: Special Use Permit

PD: Planned Development Permit SPR: Site Plan and Design Review S: Specific Plan

X: Not Allowed

<sup>1</sup> Per § 9.48.020 (C) Transitional Housing that is provided in single-family dwellings, multifamily dwellings, mult

Per § 9.48.020 (D) Supportive Housing that is provided in single-family dwellings, multifamily dwellings, multifam

<sup>3</sup> Low Barrier Navigation Center is currently not a recognized use by the Title 9 Development Code

<sup>4</sup> Permitted for mixed-use development with residential over retail/office. Requires a Conditional Use Permit if the mixed-use development proposes uses distributed horizontally on a site.



Source: Town of Yucca Valley Code of Ordinances, Title 9 Development Code, April 2021.

This page intentionally left blank.

A comprehensive General Plan update was completed in 2014, making several land use changes to increase single-family attached and multifamily residential development opportunities. The adopted General Plan also established Medium High Density Residential and Corridor Residential Overlay designations, which have not yet been codified in the Development Code. The land use designations in the General Plan update are listed in Table HTR-32.

In addition to the General Plan land uses in Table HTR-32, the Town has an overlay designation to provide flexibility in land use designations. The Corridor Residential Overlay district allows residential infill projects in three transitional areas between commercial, mixed use, and the Old Town Specific Plan. This designation allows the Town to permit uses that differ from or are in addition to the underlying General Plan land use.

The overlay provides options to build infill housing at up to 25 dwelling units per acre between commercial nodes. In these areas with concentrated commercial and retail development, infill housing in this overlay zone allows for easy access to nearby services, employment opportunities, and transit. The overlay allows for integration of new residential housing opportunities into the existing urban form, promoting walkability and generating visual interest along the commercial corridor. This flexibility enhances development options under various market conditions, allowing infill residential development without the need for a General Plan amendment. However, a Specific Plan may be required in these areas, at the discretion of Planning Commission. Program H2-6 will abolish this discretionary review by amending the Zoning Code to include a Specific Plan Review (SPR) process for ministerial review of projects proposed in the overlay zone. The Planning Director will be the reviewing authority for SPRs. The process will include objective review for consistency with local, State and federal codes, which will ultimately reduce permit processing time during building permit plan check. The ministerial SPR process will not be subject to discretionary review, hearings, public workshops or public notification requirements.

The Development Code provides more specific residential development standards that determine building height, setbacks, parking, etc. Development standards tailored to each zoning district and specific uses are permitted to protect the health, safety, and welfare of the public. Development standards improve the quality and livability of housing development in Yucca Valley.



Table HTR-34 summarizes the Town's general development standards by zone, which are also made available on the Town's website. An analysis of the development standards and whether they present a constraint to the development of housing is found below, with analyses of density, building height, yard requirements, and parking space requirements.

Table HTR-33: Existing Development Standards

Standard <sup>8</sup>	R-HR	R-L-1	R-L-2.5	R-L-5	R-L-10	R-S-2	R-S-3.5	R-S-5	<u>R-M-8</u>	R-M-10	R-M-14	C-C	C-G	C-0	C-MU	C-N	1
Density	1	1	1	1	1	0–2	0-3.5	0–5	<u>0–10</u>	0–10	0–14	Х	Х	Х	0-40	Х	Х
Minimum Lot Size <sup>1,5</sup>	20 ac	1 ac	2.5 ac	5 ac	10 ac	18,000 sf	7,200 sf	6,000 sf	<u>18,000 sf</u>	18,000 sf	18,000 sf	1 ac	5 ac	1 ac	1 ac	1 ac	5 ac
Lot Width	150′	150′	150′	150′	150′	60' / 150' <sup>7</sup>	60' / 150' <sup>7</sup>	60' / 150' <sup>7</sup>	<u>100'</u>	100′	100′	120′	120′	120′	120′	120′	60′
Lot Depth	150′	150′	150′	150′	150′	100' / 150' <sup>7</sup>	100' / 150' <sup>7</sup>	100' / 150' <sup>7</sup>	<u>150'</u>	150′	150′	120′	120′	120′	120′	120′	100′
Front Setback	75′	25'	25'	25′	25'	25'	25'	25'	<u>20'</u>	20'	20'	15'	15'	15'	15'	25'	15
Characteristic Callege I (Astro-Cal		25'	25'	25'	25'	25'	25'	25'	<u>25'</u>	25'	25'						
Street Side Setback (Arterial, Collector, Local)	75'	25'	25'	25'	25'	25'	25'	25'	<u>25'</u>	25'	25'	15′	15'	15'	15'	25'	15
		15'	15'	15'	15′	15′	15′	15'	<u>15'</u>	15'	15'						
Interior Side Setback	75′	15'	15'	15'	15'	5' and 10'	5' and 10'	5' and 10'	<u>10<sup>2</sup></u>	10 <sup>2</sup>	10 <sup>2</sup>	10 <sup>3</sup>	03	10 <sup>3</sup> ′	03	10 <sup>3</sup>	03
Rear Setback	75'	15'	15'	15'	15'	15'	15'	15'	<u>10<sup>2</sup></u>	10 <sup>2</sup>	10 <sup>2</sup>	10 <sup>4</sup>	04	104	04	104	03
Lot Coverage	20%	25%	25%	25%	25%	40%	40%	40%	<u>60%</u>	60%	60%	60%	60%	60%	60%	40%	70%
Height	35'							40′	·	40′	40'	40′	40′	35'	75′		
Parking	Single-family requires 2 covered spaces (garage or carport)					1.5 spaces for 1 bedroom unit; 2 spaces for 2+ bedroom units. <sup>6</sup> Parking regulations required by use type pursuant to § 9.3 (Parking and Loading Regulations)					31.030						



This page intentionally left blank.

Table HTR-35 shows the Old Town Specific Plan land use categories that allow for residential uses and their characteristics. The Old Town Specific Plan has unique development standards, shown in Table HTR-36, that provide greater flexibility for residential development. The Specific Plan accommodates up to 1,116 units in either a vertical mixed use or standalone residential environment. The Old Town Commercial/Residential designation allows housing at densities up to 24 units per acre on 57 acres. The Old Town Highway/Commercial designation allows densities up to 30 units per acre on 57 acres. The highest densities in Yucca Valley are in the Old Town Mixed Use designation, where densities up to 40 units per acre are allowed on 29 acres. This Specific Plan represents the greatest potential for new townhomes, condominiums, and apartments in Yucca Valley.

Table HTR-35 Specific Plan Land Use Categories Permitting Residential Use

Specific Plan Land Use Category	Zoning District(s)	Density Allowed in Specific Plan (Units per Acre)	Typical Housing Types
Old Town Industrial/ Commercial (OTIC)	OTIC	30 du/ac	Live-work residential
Old Town Mixed Use (OTMU)	ОТМИ	40 du/ac	High density residential
Old Town Commercial/ Residential (OTCR)	OTCR	24 du/ac0	Medium – high density residential

Source: Town of Yucca Valley, Old Town Specific Plan, 2007.

Table HTR-36 Old Town Specific Plan Standards

Standard Type	Standard
Lot Area	None
Street Frontage	50′
Front Setback	None
Side Setback	None
Rear Setback	10'
Lot Coverage	None
Height	3 stories or 45'

Source: Town of Yucca Valley, Old Town Specific Plan, 2007.



### Density

The maximum density permitted, defined by number of units per acre, varies by zone. The maximum density in residential districts ranges from one unit per parcel in the R-HR and R-L-1 zones to up to 14 units per acre in the R-M-14 zone. Maximum density permitted in the Old Town Specific Plan ranges from 24 to 40 units per acre. The C-MU zone allows residential density of up to 40 units per acre in a mixed-use development with a Specific Plan. In January 2022, the Town adopted Ordinance No. 297 to reduce these permitting standards to just require a Site Plan and Design Review permit in the C-MU zone and to clarify that up to 40 units per acre is allowed in C-MU with Site Plan and Design Review. This ordinance also clarified that residential development may occur within the C-MU zone without the requirement for simultaneous commercial development. Therefore, oone hundred percent residential projects are not allowed in the C-MU zone. Density increases in some zones occurred as part of the comprehensive General Plan Update in 2014. Higher densities are permitted in the R-M-10 and R-M-14 zoning districts and the Old Town Specific Plan districts, and commercial mixed-use (C-MU) zoning districts permit even higher density development (up to 40 du/ac), which supports the availability of land suitable for development of housing for very low-, low-, and moderate-income households.

Construction of multifamily housing at the densities permitted in multiple zones is suitable to provide housing for very low, low, and moderate income households, while additional incentives that reduce the cost of producing housing (density bonuses, reduce parking, financial subsidies, etc.) are necessary to provide multifamily housing affordable to extremely low income households and large families within the very low and low income brackets. It is unlikely that an increase in the permitted multifamily density would significantly reduce housing production costs so that additional incentives are not needed. The allowable densities for the R-M-10, R-M-14, OTIC, OTMU, OTCR, and C-MU zones in Yucca Valley are sufficient to provide land suitable for the development of affordable housing.

There is a range of built densities which vary by zoning district. The town is not accustomed to typical built densities or development, such as subdivisions or apartment complexes, due to their varied, unique built environment. Residential land is not in high demand, as evidenced by the few units developed since the previous planning period. While the most common type of development is low-density residential housing, sites may be developed from far below the maximum density allowance up to 80 percent or more of the available density. While the General Plan land use designations

prescribe minimum density requirements, the Town has not enforced these limits due to the large inventory of vacant land and the Town's noninterference approach to development. Even without these governmental constraints, housing development has remained relatively stagnant since the previous planning period.

The Town has received very few development proposals since 2008, when the last tract map was approved. Projects proposed during the 5th cycle Housing Element were primarily triplex units, which were all developed at the maximum density allowed in the residential zone. The Town has not received any requests or proposals for residential projects at below identified densities for sites in the existing Housing Element sites inventory.

### Height

The maximum height is 35 feet in the R-HR, R-L-10, R-L-2.5, R-L-1, R-S-2, R-S-3.5, and R-S-5 zones, which would accommodate construction of a three-story building. The R-M-10 and R-M-14 zones have a maximum height of 40 feet and a density of up to 14 dwelling units per acre. The 35- and 40-foot limits are adequate for construction of a variety of residential types, including multifamily units that more frequently provide affordable housing.

### Yard and Lot Size Requirements

The minimum lot size (in square feet) requirement decreased for residential single-family zones as part of the 2014 General Plan Update—R-S-2 decreased from 20,000 to 18,000, R-S-3.5 decreased from 10,000 to 7,200, and R-S-5 decreased from 7,200 to 6,000. This decrease in minimum lot size allows sites to be developed that were previously too small. The minimum lot size (in square feet) for multifamily residential zones increased from 10,000 to 18,000 for both multifamily zoning districts (R-M-10 and R-M-14), presenting a constraint to developing high-density housing because it excludes sites that are less than 18,000 square feet. Yucca Valley allows exceptions to the minimum lot size requirement through an approved variance or a planned development.

The residential hillside reserve (R-HR) requires significant setbacks (75 feet for the front, sides, and rear); however, these lots are at least 20 acres. The rural living zones (R-L-1, R-L-2.5, R-L-5, and R-L-10) and the residential single-family zones (R-S-2, R-S-3.5, and R-S-5) have required setbacks of 25 feet from the front and 15 feet from the rear. The side street setback depends on the type of frontage street, requiring 25 feet from an arterial road, 25 feet from a collector, and 15 feet from a local road. The interior side street is 15 feet for rural living zones.



The residential single-family zones are allowed more flexibility—one side may be 5 feet and the other side may be 10 feet. The required setbacks for the residential multifamily are 20 feet for the front and follow the same requirements for street side setbacks as the rural living and residential single-family zones. The interior side and rear setbacks increase by 10 feet per story. Assuming an interior lot, the residential single-family zones allow for 45 percent utilization of the lot. Assuming a two-story multifamily building, the multifamily zone permits a similar utilization (46 percent). The C-MU zone permits the most flexibility. The required front setback is only 15 feet, and the rear and interior side setbacks are only required when adjacent to a zone that is not commercial or industrial. Housing dense enough to develop affordable housing can be built. Therefore, the Town's existing yard requirements do not present a constraint to developing affordable housing.

### Parking Requirements

For single-family homes, the town's dominant type of residential development, two covered parking spaces are required with either a garage or carport. Multifamily housing calls for varied parking requirements based on the number of bedrooms in each unit: 1.5 parking spaces for units containing one bedroom, and two parking spaces for unit containing two or more bedrooms, with at least one covered space per unit. The multifamily housing ratio of required spaces based on the number of bedrooms supports affordable housing development because it more accurately reflects parking utilization and can accommodate larger households residing in units with two or more bedrooms.

Parking in commercial zones, including the C-MU zoning district, is regulated by use type. Multifamily housing in the C-MU zone would have the same parking requirements as described above. Other residential uses allow more flexibility in parking standards: senior housing requires one covered parking space per unit with a carport or garage, and mobile home parking allows tandem parking to achieve two spaces per unit and a relatively low guest parking ratio (one parking space per eight units).

Accessory dwelling units (ADUs) within one mile of transit or a State or locally designated historic district, where on-street parking permits are required but not offered to the ADU occupant, or within one block of ride-share vehicles, are exempt from parking requirements. ADUs not meeting these requirements are required to have one off-street parking space in front of the ADU within the rear setback area and/or with tandem parking, unless parking is infeasible due to site constraints. The parking space and driveway, if applicable, must be connected to an adjacent paved, maintained

road, if applicable, and improved with a concrete pad or all-weather surface. If a garage or covered carport is demolished during ADU construction, replacement parking spaces must be provided on the same lot.

### Site Plan and Design Review

Single-family and multi-family units typically are subject to ministerial review and are not subject to specific design requirements. However, multi-family development proposing four or more units in the R-M-4, R--M-8, R-M-10, and R-M-14 districts are required to undergo discretionary design review in which a developer must submit a design review application to the Town. In addition, projects undergoing major expansion or changing the existing use are subject to site plan and design review. Typically, the Town Planning Commission must review proposed projects that meet this criterion for compliance with the design review guidelines, pursuant to Chapter 9.68 of the Development Code. Noticing is not required for this review. Decisions of the Planning Commission may be appealed to the Town Council. When conducting Site Plan and Design Review, the Planning Commission must make the following required findings:

- The location, size, design, density and intensity of the proposed development is consistent with the general plan, the purpose of the land use district in which the site is located, and the development policies and standards of the town.
- The location, size, design and architectural design features of the proposed structures and improvements are compatible with the site's natural landform, surrounding sites, structures and streetscapes.
- The proposed <u>development produces compatible</u> transitions in the scale, bulk, coverage, density and character of the development between adjacent land uses.
- The building site and architectural design is accomplished in an energy efficient manner.
- The materials, textures and details of the proposed construction, to the extent feasible, are compatible with the adjacent and neighboring structures.
- The development proposal does not unnecessarily block views from other buildings or from public ways, or visually dominate its surroundings with respect to mass and scale to an extent unnecessary and inappropriate to the use.



- The amount, location, and design of open space and landscaping conforms to the requirements of this development code, enhances the visual appeal and is compatible with the design and functions of the structure(s), site and surrounding area.
- The quality in architectural design is maintained in order to enhance the visual environment of the town and to protect the economic value of existing structures.
- There are existing public facilities, services, and utilities available at the appropriate levels and/or that new or expanded facilities, services and utilities shall be required to be installed at the appropriate time to serve the project as they are needed.
- Access to the site and circulation on and off site is required to be safe and convenient for pedestrians, bicyclists, equestrians and motorists.
- Traffic generated from the proposed project has been sufficiently addressed and mitigated and will not adversely impact the capacity and physical character of surrounding streets.
- <u>Traffic improvements and/or mitigation measures have</u> been applied or required in a manner adequate to maintain a level of service C or better on arterial roads, where applicable, and are consistent with the circulation element of the town general plan.
- There will not be significant harmful effects upon environmental quality and natural resources including endangered, threatened, rare species, their habitat, including, but not limited to, plants, fish, insects, animals, birds or reptiles.
- There are no other relevant or anticipated negative impacts of the proposed use that cannot be mitigated and reduced to a level of non-significance in conformance with CEQA, the California Eenvironmental Qquality Aact.
- The impacts which could result from the proposed development, and the proposed location, size, design and operating characteristics of the proposed development, and the conditions under which it would be operated or maintained will not be detrimental to the public health, safety and welfare of the community or be materially

- injurious to properties or improvements in the vicinity or be contrary to the adopted general plan.
- The proposed development will comply with each of the applicable provisions of this code, and applicable town policies; except approved variances.

The Planning Commission may impose conditions of approval that will ensure compliance with the Development Code. Variances may also be granted to exempt applicants from strict adherence to the Development Code.

While a public hearing is required, there are no noticing requirements for Site Plan and Design Review. The process, including environmental documentation required for the California Environmental Quality Act, typically takes three months within receiving a complete application. Because design review is not an entitlement for use, the Commission does not typically deny a project for which design review is required. The Town reports that they have received three applications that require Site Plan and Design Review in the past 10 years, all of which were approved. Two of the projects solely<del>just</del> subdivided vacant parcels and did not propose development. The third project was a Town-sponsored affordable senior housing project approved in 2011. Program H2-6 commits the Town to monitoring the status of Site Plan and Design Review applications in the C-MU, R-M-4, R-M-8, R-M-10, and R-M-14 districts for potential constraints to proposed housing developments due to the design review process. If constraints are identified during review, then the Town will take additional steps to remove those barriers to housing creation.

### Flexibility in Development Standards

The Town offers various mechanisms to provide relief from development standards typically required of all residential projects, including allowing residential uses in commercial districts and in Planned Developments (PD) and providing density bonuses for residential developments that include affordable and other types of housing per State law. A project could apply for a variance for additional relief from standards, which is approved by the Planning Commission. See the Permitting Procedures section below for further information on the Town's approach to development approval.



### Planned Development

The planned development process is used to provide greater flexibility in the design of developments than is otherwise possible using the zoning regulations. The PD process ensures compliance with the General Plan while allowing a combination of compatible land uses as a part of a planned development. PDs can be residential, commercial, industrial, or mixed-use developments such as commercial/residential.

A detailed site plan or development plan shall be submitted with all planned development proposals. Planned development requests for mixed use projects or projects with more than 500 dwelling units may be submitted in two stages: the preliminary stage and the final stage. The Development Review Committee (DRC) reviews all applications for preliminary or final planned development plans. Following DRC review, the Planning Commission and Town Council are the review authorities for a PD permit, but a denial from the Planning Commission terminates the application before Town Council review. Approval of the permit is based on the required findings listed in Chapter 9.67.030. There were no PD Plan applications submitted during the previous housing element cycle.

### Reduced Parking Requirements

The Town provides for reduced parking requirements when the development proposes mixed occupancies for all new development or mixed-use development with a residential component, or through a variance or the PD process. The parking regulations in Section 9.33.020 of the Development Code allow multiuse projects with uses with different peak hours to reduce parking standards by up to 20 percent. Similarly, if proposing a mixed development project that consists of retail, office, and theater or hotel, or other similar combination of uses, the total parking requirement can be reduced by 20 percent.

If the requested parking deviation exceeds the 20 percent threshold or if a project is not a multiuse or mixed-use project, an applicant may request a variance, which requires approval by the Planning Commission. A variance to the parking requirements is granted when special circumstances exist on the subject property that prevent strict application of the Development Code, and the variance does not impact the welfare of occupants and/or surrounding owners. As another option, PDs allow for greater flexibility in design of development than is otherwise possible though strict application of Development Code standards, including parking requirements. PDs can reduce parking requirements in the PD Plan more than those allowed in the Development Code. RPD Plans require approval from the Town Council.

### **Density Bonus**

The Town complies with State density bonus law (Government Code Section 65915 et seg.) The Town's current density bonus ordinance allows for an increase of at least 20 percent over the maximum allowable residential density.

The Town considers awarding a density bonus when an applicant for a housing development seeks and agrees to construct a housing development (excluding any units permitted by the density bonus) that will contain at least one of the following:

- 10 percent of the total units of a housing development for lower income households.
- 5 percent of the total units of a housing development for very low income households.
- 10 percent of the total dwelling units in a common interest development for moderate income households, provided that all units in the housing development are offered to the public for purchase.
- A senior citizen housing development.

Assembly Bills 2753, 2372, 1763, 1227, and 2345 were passed in 2018, 2019, and 2020 and revised density bonus law to provide additional benefits for qualifying projects. The laws grant developers an 80 percent density bonus for projects that are completely affordable and up to a 50 percent increase in project densities for many other projects, depending on the proportion of units designated as affordable. The law also requires other benefits to be provided to affordable and senior projects, allowing the projects to be denser, taller, and/or have reduced parking requirements. In addition, the laws expand the definition of projects eligible for density bonuses to include student housing. The Town's zoning requirements have not been updated to be consistent with recent State law. Therefore, Program H3-2 proposes to update Development Code Chapter 9.47 to comply with ABs 2753, 2372, 1227, 1763, and 2345.

### Specific Plans

The specific plan process is an additional tool to facilitate housing development. A specific plan implements the general plan by creating a bridge between general plan policies and individual development proposals and includes zoning regulations. Ideally, a specific plan directs all facets of future development, including the distribution of land use, location of infrastructure, and financing mechanisms for providing the infrastructure. The Old Town Specific



Plan is the one large specific plan in the town. The land that encompasses the Old Town Specific Plan area has additional capacity for up to 1,116 units at densities up to 40 units per acre (see the Sites Inventory for detail on available sites).

The Town requires dedication and maintenance of open space as part of new residential development, including specific plans. New developments are required to provide parkland at a ratio determined by the Town Council and Planning Commission, although developers can often pay in-lieu fees rather than provide open space. In addition to the open space dedication requirement, the Town may also require that a portion of the land be dedicated for schools or other public uses.

Although the open space dedication or fee requirement and public use dedication represent a development cost, the Town mitigates the financial impact of this cost by permitting creative approaches to the use of land, through variation in the position of buildings and the appropriate mixing of land uses, activities, and housing types. The net effect is that the open space and public land dedication requirements do not significantly reduce the achievable gross density permitted by the Town.

### Zoning for a Variety of Housing Types

Jurisdictions are required to identify adequate sites to accommodate new homes of all types through appropriate zoning and development standards, including accessory dwelling units, single room occupancy units, mobile homes, residential care facilities (such as group homes), emergency shelters, and transitional housing. Table HTR-33 summarizes housing types permitted within the Town's zoning districts that allow residential development, and the following discussion examines the Town's compliance with the requirement to allow for various housing types.

### Single-Family Units in Multifamily Zones

The Town allows single-family dwellings in the multifamily zoning districts (R-M-4, R-M-8, R-M-10 and R-M-14 zones), and the Town does not have minimum density parameters that require projects to be built to the minimum density. This does not preclude the development of higher-density single-family units that may be affordable to moderate or lower income households.

### Accessory Dwelling Unit Requirements

The Development Code permits accessory dwelling units in residential districts as an opportunity for additional housing. Accessory dwelling units are permitted as an accessory use in residential zones on a shared parcel with a single-family detached

dwelling unit. State legislation requires jurisdictions to allow accessory dwelling units that meet certain standards by right in any zone that allows single-family or multifamily uses. Junior accessory dwelling units, that is, smaller units located entirely within an existing single-family primary unit, are also allowed under State law.

Accessory dwelling units are currently permitted, as shown in Table HTR-33. The Development Code does not permit more than one accessory dwelling unit per parcel, and the attached unit cannot exceed 30 percent of the primary dwelling's living area or 60 percent of the primary dwelling's living area for a detached unit. In addition, there must be at least one off-street parking space for the accessory dwelling unit. These restrictions, in addition to other development restrictions, are not in compliance with current State law, which has changed since the Town's ordinance was last updated in 2018. For this reason, Program H1-3 proposes to amend the Development Code to allow the development of accessory dwelling units in compliance with State law.

### Single Room Occupancy

Single room occupancy (SRO) units are permitted in the I, C-G, C-MU, and C-N zones through a conditional use permit. SROs can provide additional housing opportunities for special needs groups such as extremely low income individuals, persons with disabilities, and the elderly. The Town's Development Standards specify that SRO units have a minimum floor area of 150 square feet up to a maximum floor area of 350 square feet. Kitchens and bathrooms may be shared in accordance with the Development Code or may be provided within each unit. The maximum occupancy is two persons per unit. Additionally, each unit is required to contain a closet, and the facility must provide shared laundry facilities as well as a cleaning supply room on each floor. A management plan addressing the safety, management, and operation of the facility is required with submittal of a SRO development application.

### Factory Built Housing and Mobile Homes

Mobile homes are a common alternative to traditional single-family housing in the community. The Development Code permits manufactured and mobile homes by right in all residential zones with the following design controls to ensure that the homes can withstand local weather conditions: the units must be placed on a foundation, cannot be more than 10 years old at the time of being placed on that foundation, and need to have at least a 12-inch eave overhang. Mobile home parks are conditionally permitted in all residential zones and, as in all California communities, are subject to State permitting requirements.



### Residential Housing in Commercial and Mixed-Use Zones

The Development Code permits multifamily residential uses in the C-MU zone with Site Plan and Design Review and the C-G zones with an approved Specific Plan. Development that proposes one hundred percent residential development in the C-MU zone is allowed. This provides a significant amount of additional land available for housing at densities up to 40 units per acre. In January 2022, the Town adopted an ordinance to revise permitting requirements for mixed-use development, including fully residential proposals, in the C-MU zone from a Specific Plan requirement to just-Site Plan and Design Review. This reduced the cost and amount of time to develop residential housing in the C-MU zone and removed the requirement for Town Council approval. Program H2-6 requires that the Town monitor Site Plan and Design Review requirements for mixed-use development proposals in the C-MU zone over time to identify constraints to project approval.

### Special Needs Housing

In addition to conventional housing, jurisdictions must also provide housing for special needs populations. These facilities include residential care facilities, transitional and supportive housing, emergency shelters, group care facilities, and agricultural employee housing. Specific zoning ordinance provisions for these uses are detailed in Table HTR-33, and a discussion of each housing type follows.

### Agricultural Employee Housing

State law asserts that employee housing for six persons or less shall be allowed in the same way residential structures are allowed in zones allowing residential uses, and that employee housing for up to 12 units or 36 beds shall be deemed an agricultural use and must be subject to the same regulations as any other agricultural use in the same zone. "No conditional use permit, zoning variance, or other zoning clearance shall be required of this employee housing that is not required of any other agricultural activity in the same zone" (Employee Housing Act, California Health and Safety Code Sections 17021. 5 and 17021.6).

The Development Code categories "farm labor camps" under interim housing, which is defined as "Shared living quarters, generally without separate kitchen and bathroom facilities for each room or unit, intended to meet short term shelter and/or other immediate needs. Interim housing includes [...] labor camps." However, the Development Code does not explicitly permit interim housing, including labor camps, in any residential zone. Therefore, agricultural employee housing (housing for six or fewer persons) is not considered a single-unit residential use nor is it permitted by

right in the districts that permit single-unit residential uses. Program H1-10 is proposed to allow housing in full compliance with the Employee Housing Act.

#### Residential Care Facilities

According to the Community Care Facilities Act in the California Health and Safety Code, residential care facilities serving six or fewer persons (including foster care) must be permitted by right similar to other residential uses. Such facilities cannot be subject to more stringent development standards, fees, or other standards than other residential uses in the same district. Residential care facilities serving seven or more individuals are subject to approval of a conditional use permit.

The R-HR, R-L-1, R-L-2.5, R-L-5, R-L-10, R-M-4, R-M-8, R-M-10, R-M-14, R-S-2, R-S-3.5, and R-S-5 zones allow residential care facilities serving six or fewer residents by right. In addition, the C-MU, C-G, and C-N zones allow residential care facilities serving six or fewer residents with a conditional use permit. The General Plan Update expanded where facilities serving more than six residents are permitted conditionally in the county. Residential care facilities serving seven or more residents are conditionally permitted in the R-HR, R-L-1, R-L-2.5, R-L-5, R-L-10, R-M-4, R-M-8, R-M-10, R-M-14, R-S-2, R-S-3.5, R-S-5, C-MU, C-G, and C-N zoning districts. As part of Program H1-7, to address new State fair housing requirements, the Town will amend the Development Code to allow residential care facilities serving seven or more persons as a residential use subject only to the restrictions that apply to other residential dwellings of the same type in the same zone.

#### **Emergency Shelters**

An emergency shelter is a facility that provides shelter not exceeding a 6-month duration within a 12-month period to homeless persons or others in need of shelter. Such accommodations may include lodging, meals, laundry facilities, bathing, and/or other basic nonmedical support services. Senate Bill 2 (Cedillo, 2007) requires jurisdictions to allow emergency shelters in at least one zone or on one site without discretionary review.

The zoning ordinance allows permanent year-round emergency shelters with a special use permit in the 'I' zoning district. In compliance with State law, the Development Code subjects emergency shelters to development standards as they apply to residential and commercial development and the following additional standards:



- 1. The maximum number of beds or persons to be served nightly is 50, and cannot exceed one per one hundred twenty five (125) square feet of floor area.
- 2. Off street parking must be provided at a rate of one space for every 4 beds and one parking space for each employee on shift.
- 3. Exterior and interior waiting and client intake areas must be provided on site to accommodate waiting clients and to prevent queuing into any public rights of way. An exterior waiting area must be physically separated and visually screened from the public right of way.
- 4. An onsite manager must be present at all times, 24 hours per day, seven days per week. The onsite manager cannot be an individual or individuals who utilize the homeless beds or services and must maintain their own residence off site.
- 5. No emergency shelter may be within 300 feet of another shelter. A minimum distance of 300 feet shall be maintained from another emergency shelter. The distance of separation shall be measured in a straight line between the property lines of each use without regard to intervening structures or objects.
- The maximum length of stay for any one individual may not exceed 180 days within a rolling year.
- 7. Stays at the emergency shelter facility shall be limited to between the hours of 5:00 P.M. and 8:00 A.M.
- 8. Lighting shall be provided for all entrances, parking lots, pathways and public areas.
- 9. Security systems shall be installed prior to issuance of a certificate of occupancy. Security systems shall include an alarm system to detect unrecorded or unauthorized entry or exiting of a facility, and a camera surveillance system which shall be installed in locations to the satisfaction of the chief of police.
- 10. The shelter operator shall regularly patrol the area surrounding the shelter site during hours that the shelter is in operation to ensure that homeless persons who have been denied access are not congregating in the neighborhood.

- 11. Each shelter shall be operated by a responsible agency or organization, with experience in managing and/or providing social services.
- 12. Staff and services shall be provided to assist residents to obtain permanent shelter and provide referral information and/or services for health or mental health services, educational opportunities, job training/employment and life skills training.
- 13. There shall be at least one on site supervisor per 25 persons during the hours of operation.
- 14. Operators shall maintain a log of occupants which may be reviewed by the town at any time to assure compliance with these regulations and standards.
- 15. The outdoor areas and yards of shelters and surrounding areas shall be kept clean and free of debris and litter, and storage of personal effects shall not be allowed.

State law requires that parking standards not require more parking for emergency shelters than other similar residential or commercial uses within the same zone. Parking standards in the Industrial (I) zone, which allows emergency shelters, vary by each residential and commercial use type. The Town's requirement of one space for every 4 beds and one parking space for each employee on shift is a lower requirement than other similar uses allowed in the I district – e.g. hospitals and hotels/motels. Therefore, the Town is in compliance with State law for emergency shelter parking requirements.

The following additional standards are required in the Development Code and are not compliant with State law:

- 1. Nonoperational and unregistered vehicles shall not be kept on site. Towing shall be the responsibility of the shelter operator.
- 2. Alcohol and narcotics use and consumption are prohibited within the facility and on the property.
- 3. An operations plan shall be submitted for review and approval by the director and the chief of police prior to operation of the emergency shelter. The plan shall include minimum provisions related to on site security and safety, staff training, loitering control, client eligibility, counseling services and indoor and outdoor management of the facility.



Emergency shelters are allowed by right with a special use permit on over 897 acres zoned for industrial uses. There are 126 vacant parcels zoned (partially or fully) for industrial uses that total 643 acres. The parcel sizes in the I zone vary from 0.1 acres to 74 acres, and services and employment centers are in and near this zoning district, making them suitable locations for emergency shelters. Program H1-4 will require the Town to amend the Development Code to allow emergency shelters in the I zone by right and review revise the operational standards for emergency shelters and update if needed—to comply with State law prior to housing element adoption.

#### Transitional and Supportive Housing

Health and Safety Code Section 50675.2 defines transitional housing as rental housing for stays of at least six months but where the units are recirculated to another program recipient after a set period. It may be designated for a homeless individual or family transitioning to permanent housing. This housing can take many structural forms, such as group housing and multifamily units, and may include supportive services to allow individuals to gain necessary life skills in support of independent living.

Supportive housing is permanent rental housing linked to a range of support services designed to enable residents to maintain stable housing and lead fuller lives. Typically, supportive housing is targeted to a certain population, as defined in Health and Safety Code Section 53260—i.e., low income person with mental disabilities, AIDS, substance abuse, or chronic health conditions or persons whose disabilities originated before the age of 18. The types of support services that can be provided include medical and mental health care, vocational and employment services, substance abuse treatment, child care, and independent living skills training. To encourage the development of more supportive housing and address increasing levels of homelessness statewide, the State Assembly passed AB 2162 in 2018, which limits the discretionary review for supportive housing projects. AB 2162 requires jurisdictions to permit the development of supportive housing by right in areas zoned for either multifamily or mixed-use development. By requiring ministerial approval in these circumstances, the development of certain supportive housing would also fall under the California Environmental Quality Act (CEQA) exemption for ministerial approval. For this reason, Program H1-8 proposes to review and, if needed, amend the Development Code to comply with AB 2162.

To comply with State law, in 2014 the Town expanded where transitional and supportive housing were permitted. As a part of the Development Code update, the Town revised Section 9.48.20 and considers transitional and supportive housing as a residential use, subject to only the restrictions that apply to other residential uses of the same type in the same zoning district. The Morongo Basin Unity Home in Yucca Valley offers transitional housing to victims of domestic violence and their families.

Most supportive housing is built and managed by nonprofit housing developers in partnership with nonprofit service providers. However, local governments must play a proactive role in ensuring support and providing necessary approvals. Supportive housing could include furnished single-room occupancy apartments; a multifamily development where tenants with disabilities live alongside other families with low incomes; a small, more service-intensive building; or scattered-site apartments. There are no supportive housing developments in Yucca Valley, but the Town works collaboratively with San Bernardino County as part of the San Bernardino County Homeless Partnership to provide to provide a more focused approach to issues of homelessness in the county.

#### Regulations Affecting Housing Supply

Voluntary regulations imposed by the Town can also increase the cost of developing housing, particularly affordable rental housing. The Town has few supplemental regulations, but the following section examines potential barriers to adequate housing caused by local regulations. The Town does not have inclusionary housing regulations or any growth management regulations.

#### Short-Term Vacation Rental Regulations

The Town updated its short-term vacation rental (STVR) regulations in 2017. These regulations can be found in Chapter 9.54 of the Development Code. STVRs are permitted in the R-HR, R-L-1, R-L-2.5, R-L-5, R-L-10, R-S-2, R-S-3.5, R-S-5, and R-M-4, R-M-8, R-M-10, and R-M-14 zones and are prohibited in all other zones. These STVRs are permitted in single-family homes and duplexes, and only one STVR unit may be established on any parcel, regardless of parcel size. The property owner is required to obtain a STVR permit from the Town. For tax purposes, properties identified as STVRs must be licensed, and the property owner must apply for a transient occupancy tax (TOT) certification. This certificate requires that the property owner collect and remit TOT payments to the Town monthly in compliance with the Town's TOT ordinance. The updates to the STVR regulations are recent and balance housing needs of long-term residents with the mission of providing accommodations to visitors while



minimizing the negative secondary effects on surrounding residential properties. The Town will continue to monitor the impacts of STVRs on long-term housing options.

Constraints for Persons with Disabilities

#### Zoning and Land Use

State and federal housing laws encourage an inclusive living environment, where persons from all walks of life have the opportunity to find housing suited to their needs. As discussed earlier, the Development Code allows residential care facilities serving six or fewer residents by right in all zones that allow single-family residences, and conditionally permits facilities serving more than seven persons in all residential zones and the C-MU, C-G, and C-N zones. The Town does not have any additional siting requirements for residential care facilities serving up to six people. Conditional use permit procedures for residential care facilities serving seven or more people require only a review that the proposed development meets minimum zoning and development standards. Program H1-7 will amend the Development Code to allow residential care facilities serving seven or more persons as a residential use subject to a Site Plan and Design Review.

The Town also has a codified reasonable accommodation process and accepts requests for reasonable accommodations from any person with a disability, their representative, or a developer or provider of housing for individuals with a disability. Refer to the Reasonable Accommodation section, below, for more information on that process.

Based on the Town's review of its regulatory practices and permit processes, neither zoning nor building code requirements nor the Town's permit processes were determined to constitute an impediment to reasonable accommodations for persons with disabilities.

Additionally, in 2014 the Town revised its definition of family to "Any group of individuals living together based on personal relationships. Family does not include larger institutional group living situations such as dormitories, fraternities, sororities, monasteries, nunneries, nor does it include such commercial group living arrangements as boarding houses, lodging houses and farm labor camps." The updated definition does not limit the size of a household unit, removing the perception of exclusivity for households greater than five persons. However, the definition should not distinguish between related and unrelated persons and therefore may serve as a constraint to persons with disabilities. Therefore, Program H5-4 will

require the Town to update the definition of family to remove potential barriers to subpopulations with special needs.

#### **Building Codes and Development Standards**

The Town enforces Title 24 of the California Code of Regulations, which regulates the access and adaptability of buildings to accommodate persons with disabilities. As stated above, the Town permits existing and new homes to be retrofitted or fitted for features that provide for accessibility and independent living for persons with disabilities.

#### Permitting Procedures

The Town does not require special building codes or additional levels of review to build, improve, or convert housing for persons with disabilities. Requests for modifications to ensure housing access, such as ramps up to 30 inches in height, do not require a building permit and are processed over the counter.

The Town uses a standard entitlement process to ensure that facilities are sited and operated in a manner compatible with surrounding land uses. The Development Code does not specify a unique set of performance standards for residential care facilities serving up to six people. However, for a residential care facility serving seven or more people, the facility must comply with additional standards listed in Development Code Section 9.08.090, which include 50-foot building setbacks in single-family land use districts, common outdoor recreational amenities, siting on or adjacent to a paved street, building heights compatible with surrounding development, neighborhood-compatible architectural design and building scale, access drives and parking aisles distanced from nearby residential uses (to the maximum extent feasible), and parking facilities divided into smaller areas if there are more than 10 parking spaces.

A project could apply for a variance for additional relief from the Development Code's requirements, which is approved by the Planning Commission, to achieve objectives of the Federal Fair Housing Act, the Americans with Disabilities Act, and the California Fair Employment and Housing Act by providing fair access to housing.

#### Reasonable Accommodation

Effective on January 1, 2002, Senate Bill 520 amended housing element law and Government Code Section 65008 to require localities to analyze the constraints on housing for persons with disabilities and offer reasonable accommodation. A reasonable accommodation refers to actions that a jurisdiction takes to modify



land use and zoning regulations affecting housing for people with disabilities. A reasonable modification is typically a structural change made to existing premises so that a disabled person can fully utilize the premises. The Town of Yucca Valley understands the importance of reducing barriers to adequate housing for disabled persons and adopted a reasonable accommodation ordinance in 2013. Regulations to enforce reasonable accommodation procedures were also included in old Program H5-3 of the previous Housing Element.

The Development Code allows applicants to request a specific exception or modification to the regulation, policy, or procedure for the benefit of one or more individuals with a disability. Reasonable accommodations can be requested via application. The application is reviewed by the Community Development Director using the following required findings that the requested accommodation:

- Is by or on the behalf of persons with a disability.
- Is necessary to provide equal access to housing. This would include factors such as enhanced quality of life for those with a disability, denial of equal access without the accommodation, to make residential care facilities similar in nature and economically viable, and to ensure adequate residential care facilities to meet the community need.
- Will not impose undue financial or administrative burden on the Town.
- Will not fundamentally alter the Town's zoning. This would include fundamental changes to the neighborhood character, substantial increases in traffic or insufficient parking, substantial undermining of the General Plan or Old Town Specific Plan, or creation of an institutionalized environment for residential care facilities.
- Will not result in a direct threat to the health or safety of others or the substantial physical damage of property.

Based on the Town's review of its regulatory practices and permit processes, neither zoning nor building code requirements, other development regulations, nor the Town's permits processes were determined to constitute an impediment to reasonable accommodations for persons with disabilitiesThe reasonable accommodation procedure does not pose any constraints. Pursuant to Sections 9.74.050 and 9.74.060, the Town does not require a fee to process a request for reasonable accommodation, and notice of availability of reasonable accommodation is required and

prominently displayed. As part of Program H5-2, the Town will review the reasonable accommodation procedure findings in Section 9.74 of the Development Code for constraints and conflicts with State law. If constraints or inconsistencies with State law are identified, the Town will amend the Development Code to remove all identified constraints and to comply with State law.

The Town's adopted building codes (including the California Building Code, adopted in 2019) require that new residential construction comply with the federal Americans with Disabilities Act (ADA). Yucca Valley has the authority to enforce State accessibility laws and regulations (California Code of Regulations Title 24) when evaluating construction applications. ADA provisions include requirements for a minimum percentage of units in new development to be fully accessible to the physically disabled.

The Town of Yucca Valley does not impose any special requirements or prohibitions on the development of housing for disabled persons beyond the requirements of ADA. The Town's reasonable accommodation ordinance allows access ramps to be constructed within the front, side, or rear yard setback of any residential structure. There is no concentration restriction for residential care homes. State and federal law does not permit the Town to regulate group homes of six or fewer residents. Group homes of seven or more residents are currently permitted with approval of a Conditional Use Permit in all residential zones. Program H1-7 proposes to allow group homes of seven or more residents by right, as discussed in the Residential Care Facilities section, above.

### **Building Codes and Energy Conservation**

The Town of Yucca Valley building codes are encompassed in the locally adopted Building and Construction Code (Title 8). The Town has adopted the 2019 California Building Code. These regulations ensure that projects are constructed to minimum safety standards and that adequate water supply and sewage disposal standards are met. In the adoption of the 2019 California Building Code, the Town Council found the methods, designs, and technologies required by these codes failed to sufficiently address Yucca Valley's local climatic, geologic, and topographic conditions that pose health and safety concerns. It subsequently made the following local amendments upon adoption to address concerns related to the Santa Ana winds and other weather conditions; seismic hazards, diverse topography, and unstable slopes; limited water supply; and limited access routes:



#### • Portland Cement Plaster:

- 1. Reduce allowable shear wall value to 90#/foot.
- Limit ratio "h/d" to 13. Required minimum nailing will be limited to 11-inch (gage) x 1 ½ inch (length) galvanized nails with lath furred to ¼ inches. Staples and self-furring lath will not be permitted.
- Gypsum Sheeting and Wallboard (1/2 or 5/8 in. thickness):
  - 1. Reduce the maximum shear value to 30#/foot (for both blocked and unblocked shear walls), with nailing at seven inches maximum spacing.
  - Limit the ratio "h/d" to 1.3. Wall frame assemblies of Portland cement plaster or gypsum wallboard will not be permitted to carry shear loads at the ground floor of a multi-story building.

#### • Plywood:

- 1. Reduce the allowable values for plywood shear walls to 75 percent of the shear values.
- 2. Require nominal 3-inch-thick boundary and panel edge members for all shear walls with shear values exceeding 300# per foot.
- 3. Require minimum ½ inches edge distance for nailing at the 3X boundary and panel edge members of these shear walls.
- 4. Limit the shear wall "h/d" ratio to 2:1.

#### • Hold-Down Connectors:

- 1. All bolt holes shall be 1/16 inches (maximum) oversized at the connection of hold-downs to posts (Make a note on plans for the inspector to verify).
- Specify that hold-down connection bolts and nuts shall be torqued ½ turn beyond finger tight or as required by the manufacturer. The inspector shall verify by random inspection prior to covering walls.
- 3. The allowable load on the manufactured hold-downs should be 75 percent of the value listed in the research report.

### Open/Soft Story Design:

- 1. Column deflection shall be limited to 0.00SH, where "H" is the story height.
- 2. Use "K-2.1" as the buckling factor for cantilevered columns for the design of columns.

#### Plan Requirements:

- 1. Lateral force resisting system of the structure shall be clearly shown on the plans and calculations.
- 2. Sufficient elevations and detail references for all shear-walls, frames, etc. shall be provided on the plans to clearly show all applicable conditions.
- Minimum Slab Provisions: The minimum thickness of concrete floor slabs shall be not less than 4 inches and shall have minimum 6x6x10x10 welded wire mesh reinforcement.
- Roof Covering Requirements: The roof covering on any structure regulated by this Code shall be Class "A" as classified in Section 1505.2. Exception: Repairs of and additions to existing structures which requires the replacement or addition of 25% or less of the total roof area may be made using material matching the existing roof.
- Grading Designation: Grading in excess of 2500 cubic yards shall be performed in accordance with the approved grading plan prepared by a civil engineer and shall be designated "engineered grading." Grading involving less than 2500 cubic yards shall be designated "regular grading" unless the Town Engineer determines that special conditions or unusual hazards exist, in which case grading shall conform to the requirements for engineered grading.
- Erosion Control: Erosion control shall be indicated on all grading plans and implemented based upon the best management practices in the most recent editions of Erosion and Sediment Control Field Manual, Fourth Edition, California Regional Water Quality Control Board, San Francisco Bay Region, 2002; Stormwater Best Management Practices Handbook - Construction, California Stormwater Quality Association, January 2015; and Construction Site Best Management Practices (BMP) Manual, State of California, Department of Transportation.



- Soils and Foundation: The Town Engineer may require an engineering geology or geotechnical engineering report, or both, where in his opinion such reports are essential for the evaluation of the safety of the site. The engineering geology or geotechnical engineering report, or both shall contain a finding regarding the safety of the building site for the proposed structure against hazard from landslide, settlement, or slippage and a finding regarding the effect that the proposed building or grading construction will have on the geologic stability of property outside the building site. Any engineering geology report shall be prepared by a certified engineering geologist licensed by the State of California. Any geotechnical engineering report shall be prepared by a civil engineer qualified to perform this work, such as a geotechnical engineer experienced in soils mechanics. When both an engineering geology and geotechnical engineering report are required for the evaluation of the safety of the site, the two reports shall be coordinated before submission to the Town Engineer.
- Electrical Code: The Administrative Provisions governing the California Electrical Code, 2019 Edition, Annex H including violation and penalty provisions shall be as set forth in Section 14 of this Chapter.
- Plumbing Code: The Administrative provisions of the California Plumbing Code, 2019 Edition, contained in part one of that Code except Sections 101.1, 101.2 101.3 and 101.4 are hereby deleted.
- California Reference Standards Code Adopted by Reference: Except as hereinafter provided, the California Reference Standards Code, 2019 Edition, published by the International Code Council is hereby adopted by reference as the California Reference Standards Code of the Town of Yucca Valley. A copy of the California Reference Standards Code, 2019 Edition, shall be maintained in the office of the Town Clerk of the Town of Yucca Valley and shall be made available for public inspection while this Code is in force.

These amendments are minimal and do not impact housing development feasibility. The adopted bBuilding codes ensures structural soundness, which is especially important due to the heightened seismic activity in Yucca Valley, and provides preventative fire safety measures, which are particular concern due to the extreme temperatures and strong winds.

Enforcement of building codes for new structures or alterations to existing structures is the responsibility of the Chief Building Official. Code enforcement is complaint-based. Enforcement of codes in other situations is carried out with the immediate emphasis on any health and safety concerns by Code Enforcement staff. Voluntary compliance is sought first, with court action against a landlord or owner as a last resort. Displacement of residents is avoided if at all possible. If a code enforcement case is filed, additional fees are required at the time of permit application.

California has always been a leader in energy conservation, and statewide regulations specifically target the reduction of energy use and greenhouse gas emissions. The State Legislature adopted the Global Warming Solutions Act of 2006 (AB 32), which created the first comprehensive, State regulatory program to reduce GHG emissions to 80 percent below 1990 levels by 2050. The California Green Building Code was developed in 2010 to require energysaving measures in building design and construction. Promoting energy conservation has become a consistent theme in California's building and community planning regulations.

Pursuant to AB 32, the California Air Resources Board (CARB) is responsible for developing the Climate Change Scoping Plan. The Scoping Plan describes strategies California will implement to reduce the state's emissions in order to achieve the emission reduction targets required by statute. CARB approved the first Scoping Plan in 2008, adopted the first update in 2014, and a second update in 2017. In its Scoping Plan, CARB acknowledges that local governments must play an essential role in achieving California's long-term GHG reduction goals because cities and counties have broad authority over many factors that will affect GHG emissions within the transportation, housing, industrial, forestry, water, agriculture, electricity, and natural gas emission sectors. GHG reduction strategies are an effective way for local governments to support the State in its GHG reduction efforts. The Scoping Plan also includes CARB-recommended GHG reductions for each emissions sector of the state's GHG inventory. CARB encourages local governments to adopt reduction targets for municipal operations emissions and community-wide emissions that parallel the State's climate protection efforts. In the 2017 Scoping Plan, CARB provided guidance for cities and counties to achieve a "no net increase" in GHG emissions, resulting in no contribution to GHG impacts, as an appropriate overall objective for new development. The Scoping Plan also provides guidance on thresholds for lead agencies preparing GHG reduction strategies, while recognizing that nonzero GHG significance thresholds may be necessary.



Senate Bill 375 builds from AB 32 and aims to reduce GHG emissions by linking transportation funding to land use planning. It requires metropolitan planning organizations to create a sustainable communities strategy (SCS) for reducing urban sprawl in their regional transportation plans. Each SCS demonstrates strategies the region will use to achieve the GHG emissions reduction targets set by CARB for 2020 and 2035. The 2020 Regional Transportation Plan/Sustainable Communities Strategy (RTP/SCS) was adopted by SCAG on September 3, 2020. This RTP/SCS provides the regional plan for transportation investments integrated with projected land use as well as funding constraints the region can reasonably expect to see through 2045.

The Town of Yucca Valley understands that energy efficiency can greatly reduce the impact of residential development and provide long-term cost savings for residents. On a regulatory level, the Town enforces the State Energy Conservation Standards in the California Code of Regulations Title 24 (which includes the California Green Building Standards Code). The standards require ceiling, wall, and concrete slab insulation; vapor barriers; weather-stripping on doors and windows; closeable doors on fireplaces; no continuously burning gas pilot lights; insulated heating and cooling ducts; water heater insulation blankets; swimming pool covers and timers; certified energy-efficient appliances; etc. All new construction in Yucca Valley must comply with Title 24. Updates to the standards are issued every three years. The most recent update took effect November 19, 2019.

#### On- and Off-Site Improvements

On- and off-site improvements ensure proper vehicular and pedestrian access and utility service delivery. Typical off-site improvements for a residential subdivision in Yucca Valley include 30-foot half-width street dedication, 40-foot pavement width, and 6-inch curb and gutter where determined necessary, and a 6-foot sidewalk adjacent to the curb. Many roads in Yucca Valley are currently unpaved, making these improvements a necessary requirement.

If a residential project is subject to a discretionary review, the Town may condition the construction of other reasonable on- and off-site improvements to serve a residential project. The Town requires the on-site construction of curb, gutter, sidewalk, and parkway improvements for residential subdivisions and apartment projects. These improvements are for streets abutting and internal to the project. Section 9.30.040 of the Development Code lists required street and infrastructure improvements for these projects:

- Less than one acre, residential: Paved access to nearest paved road, paved General Plan roads shown on the Circulation Plan within or abutting the subdivision, paved internal roadways other than General Plan roads (for parcels within 500 feet of nearest paved road), curbs and gutters, sidewalks, and streetlights. Sidewalks are required both sides of the road, except sidewalks are only required on one side of the roadway for local residential and industrial roads, not including roads shown on the General Plan Circulation Plan, where the resultant parcels after subdivision are one acre or larger.
- One or more acres, residential: Paved General Plan roads shown on the circulation plan within or abutting the subdivision, and curbs, gutters, sidewalks, and streetlights on General Plan roads.

The only other off-site improvement that may be required is a traffic signal, resulting from environmental review and mitigation. These types of improvements are common for all incorporated areas in San Bernardino County. Therefore, these on- and off-site improvement standards would not make it less financially feasible to build housing in one jurisdiction over another.

The network of publicly owned facilities—such as roads, streets, water, drainage, and sewer facilities—form the internal framework of communities. The timing and pattern of installing these capital improvements, most notably a sewer system in Yucca Valley, influences where growth occurs. State law requires that capital facilities be available to future housing sites, which is why land resources to meet Yucca Valley's RHNA are all in the earliest phase of sewer system development.

### Permitting Procedures

Developmental review is a primary tool to ensure that new residential projects are compatible with surrounding land uses, that constraints have been addressed, that environmental impacts have been mitigated, and that the projects contribute to improving local quality of life. The time it takes to obtain permits from the Town can affect overall project cost and therefore impact the cost of housing and the success of development in the community.

Yucca Valley's permitting process is designed to ensure high quality development that is compatible with adjacent uses. The time administrative processes take can increase the cost of constructing new housing or rehabilitating existing units. Yucca Valley



encourages concurrent processing of multiple applications to streamline the permitting process.

Applicants are encouraged to meet with Town staff to discuss a project prior to submitting an application. This process provides the applicant with an opportunity to make changes that will ultimately save time and money by having a complete application from the start. Determination of permit classification is made prior to the application being submitted; after submittal, a completeness determination is made within a 30-day period.

Single-family residential infill uses are permitted by right in residential zones. For a typical single-family development, duplexes, and triplexes, the permitting process would require approval of a building permit which generally takes 10 business days to review and approve following a completeness determination. The reviewing body for a ministerial plan check is the Community Development Department. If there are Western Joshua Trees (WJT) on the site, a take permit must be issued by the Town for singlefamily units and accessory structures. The Town does not have authority for take permits for duplexes or triplexes. The WJT take permit adds approximately 60 business days to the process, Planning Commission action is required because the WJT a Stateprotected species. Other protected native plans are found in Yucca Valley, and the Tow's Native Plant Permit is typically issued in approximately 30 calendar days. This is consistent with permit timelines and approval requirements in other jurisdictions and does not pose a constraint to development.

Multifamily projects of four or more units are subject to a Site Plan and Design Review, which is simply a Planning Commission review of the design of the project and not a discretionary review of the use. The Planning Commission must find that project is generally consistent with findings established for Site Plan and Design Review in Section 9.68.080 (see Site Plan and Design Review). A Site Plan and Design Review, including environmental documentation required for the California Environmental Quality Act, is typically complete within three months of receiving the complete application. Conditional Use Permits and Tract Maps are processed in a similar time frame because they are reviewed by the Planning Commission instead of both the Planning Commission and Town Council. General Plan amendments and zone changes are typically processed in four to six months because of the additional requirement for Town Council approval. Yucca Valley has relatively streamlined processing procedures that save applicants time and therefore money.

The Town received few residential development applications during the previous planning period, with the most recent subdivision approved in 2008. Despite the lack of applications, the Town has not received complaints or requests for modifications to the permitting process, indicating that the application process is transparent and definitive. In 2021, a commercial project was granted planning approval and entitlement within a few weeks after a complete application was received. The permitting timeline varies by the type of development proposed and the project site, but the Town reports that the permitting process moves quickly. Typical turnaround time after receiving planning entitlements until requesting a building permit is driven by market and funding availability. Building permits are typically requested within a year after receiving planning approval.

### Application and Development Impact Fees

A variety of fees are charged by the Town to cover the cost of processing development permits and providing local services. These fees are necessary to ensure quality project review and to cover costs associated with the impacts of new housing. These costs are generally passed down to the homeowner and renter; therefore, high fees can reduce the affordability of housing. Application fees have not been updated in the Town since 2004. The Town maintains the current fee schedule on the Town website to ensure full transparency with the public. Table HTR-37 provides a breakdown of the planning application deposits by application type.



Table HTR-37
Application Deposits

Application Type	Fee
Planning	
Site Plan Review (up to 5 ac)	\$2,910
Site Plan Review (over 5 ac)	\$3,295
Conditional Use Permit (up to 5 ac)	\$2,985 (deposit)
Conditional Use Permit (over 5 ac)	\$3,335 (deposit)
Planned Development (up to 10 ac)	\$1,395
Planned Development (10 to 20 ac)	\$1,685
Planned Development (over 20 ac)	\$2,010
General Plan Amendment	\$3,145
Zone Change	\$3,145
Environmental Assessment	\$925 (deposit)
Tentative Tract Map	\$3,110 +\$40/lot (base fee)
Building	
Plan Check	\$437
Building Permit	\$1,367
Pre-site Inspection	\$43
Other Agencies	
School	\$3.36/square feet
Fire	\$369
Water District (Fire Flow Test)	\$200
Whole House Sprinkler	\$3,200
Hi Desert Water Phase 1 assessment	\$18,160
Sewer Hook-Up	\$3,000
Hi Desert Water Phase 2 assessment	\$32,000
Sewer Hook-Up	\$4,000
Solar 2020 CA Mandated	\$17,500
Water Meter	\$11,500
Water Meter	5400
Edison	\$5,000
Gas	\$1,900

Source: Town of Yucca Valley, July 2004.

By billing on a time-and-materials basis, the Town of Yucca Valley ensures that applicants are not over- or undercharged. A deposit is required. Most applications are processed within the deposit amount because of the efficiencies of the Town's permitting procedures and staff.

In 2011 the Town Council adopted Resolution 11-46, which established the current development impact fees. The fees were designed to offset some of the costs associated with new storm drains, streets, parks, and other public facilities and services needed to accommodate new development. However, to encourage and facilitate housing production, the Town has not implemented the ordinance to the levels intended. The Development Impact Fee is codified at a maximum rate of \$6,352 per unit for multifamily projects, and as of May 2021, only \$3,600 is charged.

School impact fees are assessed based on square footage and the district in which the home is located. Yucca Valley falls within the Morongo Basin Unified School District. Morongo Basin's school fees were last updated in 2015 and require \$3.36 per square foot for new residential construction and residential additions greater than 500 square feet. For a 1,000-square-foot single-family home, the school impact fees would equal \$3,360. For a 1,020-square-foot multifamily home, school impact fees would be \$3,427.

Development impact fees have not been updated in Yucca Valley since they were established in 2011. The Town's fees are low and are not a constraint to housing development. A breakdown of the development fees is provided in Table HTR-38.

Table HTR-38 Residential Development Fees

Fees	Single-Family <sup>2</sup>	Multifamily³ Per Unit
Planning Fees <sup>1</sup>	\$2,568	\$2,568
Building Fees	\$1,350	\$3,023
Other Agency Fees	\$3,360	\$10,282
Totals:	\$7,278	\$15,873

Source: Town of Yucca Valley, July 2011.

Includes development impact fees.

<sup>&</sup>lt;sup>2</sup> Assumes 1,000-square-foot home constructed on a parcel created prior to October 27, 2007. Assumes existing water meter, gas, sewer, and electricity hook-ups.

Assumes 1,020 square feet per unit in a triplex. Assumes existing water meter, gas, sewer, and electricity hook-ups.



Table HTR-39
Proportion of Ratio of Planning Fees to Estimated Total in Overall
Development Cost for a Typical Residential Development

Development Cost for a Typical Unit	Single Family <sup>1</sup>	Multi- Family <sup>2</sup>
Total estimated fees per unit	\$7,278	\$15,873
Typical estimated total cost of development per unit <sup>3</sup>	\$197,651	\$188,622
Estimated proportion of fee cost to overall development cost per unit	3.71%	8.55%

Source: Town of Yucca Valley, July 2012.

- 1 Cost is for a 1,000-square-foot home constructed on a parcel created prior to October 27, 2007. Assumes existing water meter, gas, electricity, and sewer hook-ups.
- <sup>2</sup> Cost is for 1,020 square feet per unit in a triplex. Assumes existing water meter, gas, electricity, and sewer hook-ups.
- In addition to hard costs of construction, cost for vacant residential land is included in these numbers and is assumed to be \$57,717 per acre based on land sales data from Redfin in April 2021. Given the wide variety in sizes of vacant land available for purchase, one acre is used to estimate land costs. The average construction cost per single-family unit is \$131,000 and per multifamily unit is \$112,000.

## LAND INVENTORY

#### 4.1 Vacant Land

The Town of Yucca Valley is tasked with identifying residential sites with the potential to be developed during the 2021–2029 planning period. In accordance with State law, the sites must have the capacity to accommodate a range of housing types to meet the RHNA. The Town of Yucca Valley has a RHNA of 75049 units divided into income categories as shown in Table HTR-40.

Table HTR-40

Regional Housing Needs Assessment

Income Category	Units	Percentage of Population
Very Low Income	15 <u>5</u> 4	20. <u>7</u> <del>6</del> %
Low Income	11 <u>7</u> 6	15. <u>6</u> 5%
Moderate Income	145	19. <u>3</u> 4%
Above Moderate	33 <u>3</u> 4	44. <u>4</u> 6%
Total	7 <u>50</u> 4 <del>9</del>	100.0%

Source: SCAG. 2021.

The income categories reflect development types and do not equate to deed restriction or other affordability covenants. Traditionally, new units affordable to very low income and low income households are apartments, mobile homes, and accessory dwelling units. Moderate income households are typically well served by apartments, condominiums, townhomes, and small single-family detached homes. Although Yucca Valley's existing single-family detached housing stock is affordable to lower and moderate income households, the land inventory is designed to identify new development potential, which tends to be more expensive than older homes.

The land inventory must identify the capacity of each property. This land inventory assumes that single-family uses under 10 units per acre are affordable to above moderate income households. Singlefamily attached and multifamily uses between 10 and 19 units per acre are considered affordable to moderate income households. Higher density housing types at 20 units per acre and above are generally considered affordable to lower income households. However, higher density housing types at 20 units per acre and above on small lots (lots less than 0.5 acres in size) are considered affordable to moderate income households.



All of the sites in the inventory are vacant infill sites in the core of the community centered around SR-62. Developing vacant infill sites is advantageous because there are adjacent utility connections, roads, and no expenses to remove existing structures or remediate contamination from a prior use. Most of the town and all of the sites in the inventory are served by the Hi-Desert Water District, including the newly constructed wastewater treatment facility. These vacant infill sites are developable during the 2021–2029 planning period. Environmental constraints affect some of the parcels, but all parcels included are developable with the units included for that parcel in the Sites Inventory. A summary of the total development potential shown in the land inventory is provided in Table HTR-41. A detailed table of all of the sites is provided in the Sites Inventory. Maps of the sites are shown in Figures HTR-13 through -16.

Table HTR-41
Land Inventory Development Potential Summary

Zoning	Acres	Maximu m Density	Lower Income Units	Moderat e Income Units	Above Moderat e Income Units	Total Units
R-L-1	84.7	1			74	74
R-L-2.5	0.9	2.5			2	2
R-M-8	9.9	8			68	68
R-S-2	8.0	2			14	14
R-S-5	19.0	5			80	80
R-S-5 Senior	49.8	5			200	200
R-M-10	21.4	10		<del>222</del> 216		<del>222</del> 216
C-MU	30.5	40	<u>326</u> 435	111	-	<del>546</del> 437
OTCR	0.6	24	-	11		11
ОТІС	0.9	30	<u>9</u> 21	-	-	<u>9</u> 21
отми	0.8	40	21	5		26
Total	N/A	N/A	<u>356</u> 477	34 <u>3</u> 9	438	1, <u>137</u> 2 64
RHNA	N/A	N/A	27 <u>2</u> 0	145	33 <u>3</u> 4	7 <u>50</u> 4 <del>9</del>
Surplus Capacity	N/A	N/A	<del>20</del> <u>84</u> 7	<del>2</del> 19804	10 <u>5</u> 4	<del>515</del> 38 <u>7</u>

Source: PlaceWorks, 2021.

Based on the analysis of developable sites, the Town concluded that it could accommodated up to 1,137264 additional housing units on vacant residential properties, assuming 80 percent of the maximum allowable density on residential-only and Old Town Specific Plan lots. For sites with mixed-use zoning, 50 percent of the maximum realistic allowable density (which is 80 percent of the maximum allowable density) was analyzed for residential development. The mixed-use areas don't have a requirement for how much of a project needs to be residential versus commercial, but projects must contain both. The land use inventory and the Town's estimate of residential development potential are based on the following assumptions:

- Undeveloped properties will develop at approximately 80 percent of maximum density.
- Only properties with sufficient infrastructure (water and sewer) available are considered for affordable housing development.
- Accessory dwelling units, while permissible in residential zones, are not considered in the potential unit estimates for the vacant land inventory because the Town has not permitted a large number of ADUs to date, so ADUs have not been included to address the RHNA. However, any ADUs permitted will be counted toward the RHNA during the RHNA projection period.

The Town does not have recent development examples available to confirm the assumptions above are accurate. Therefore, the Town has reviewed development standards in the Town Code to confirm the parcels in the Sites Inventory could be developed at the realistic capacity resulting from the assumptions listed above.

The development standards vary by zone but generally regulate building height, lot coverage, setbacks, and density. The setback limits vary between 0 feet and 25 feet by zone and lot frontage type, but they are consistent with setback limits established in other jurisdictions and do not pose a constraint to development of 80 percent of a parcel. The height maximums established in the Development Code are greater than typical maximums established in similar jurisdictions, increasing the feasibility of developmentand do not pose a constraint to development of 80 percent of a parcel. The realistic development capacity for each zone in the Sites Inventory is assessed for consistency with the development assumptions as follows:



- R-L-1 and R-L-2.5: These districts allow 25 percent lot coverage, buildings up to 35 feet tall, and setbacks varying from 15 to 25 feet by lot frontage type. All sites with this zoning are designated for above-moderate income housing. For sites that assume more than one unit in realistic capacity, all of the parcels are at least 10,000 square feet in size and could accommodate two or more units with these development standards.
- R-S-2, R-S-5, and R-S-5-Senior: These districts allow 40 percent lot coverage, buildings up to 35 feet tall, and setbacks varying from five to 25 feet by lot frontage type. All sites with this zoning are designated for above-moderate income housing. For sites that have more than one unit identified in these zones, all of the parcels are large enough to accommodate the assumed capacity with these development standards.
- R-M-8 and R-M-10: These districts allow 60 percent lot coverage, buildings up to 40 feet tall, and setbacks varying from 10 to 25 feet by lot frontage type. The sites with this zoning are designated for either moderate income or above-moderate income housing. For all the sites in the Sites Inventory within these zones, the development capacity assumptions are more conservative than the Town's lot coverage, height, and setback standards, so realistic capacity assumptions of six and eight units per acre, respectively, is physically feasible.
- C-MU: This district allows 60 percent lot coverage, buildings up to 40 feet tall, and setbacks varying from 0 to 15 feet by lot frontage type. The sites with this zoning are designated for either lower-income or moderate-income housing. For all the sites in the Sites Inventory within these zones, the development capacity assumptions are more conservative than the Town's lot coverage, height, and setback standards, so a realistic capacity assumption of 16 units per acre (when only half of the realistic capacity is developed with residential uses) is physically feasible in a zone allowing up to 40 units per acre.
- OTCR/OTIC/OTMU: This district has no limit for lot coverage and allows buildings up to 45 feet tall and setbacks varying from 0 to 10 feet by lot frontage type. The sites with this zoning are designated for either lower-income or moderate-income housing. Densities range from 24 to 40 units per acre based on the zone. For all the parcels in the

Sites Inventory within these zones, the development capacity assumptions are more conservative than the Old Town Specific Plan's lot coverage, height, and setback standards, so realistic capacity assumptions ranging from 19 units per acre to 32 units per acre is physically feasible in zones allowing up to 24 units per acre or 40 units per acre.

In addition, the Town adopted Ordinance No. 297 in January 2022 to clarify that residential development can occur within the C-MU Zone without the requirement for simultaneous commercial development, allowing for 100% residential without a commercial requirement. Therefore, development in the C-MU zone with nonresidential uses is clearly allowed.

There are 12 properties in the vacant land inventory that are constrained by environmental conditions: ten sites are impacted by fire hazards and seven sites are impacted by flooding risk. The parcels with fire hazards are located within the town's interior near Highway 62, the town's main thoroughfare. Wildfire risk is a universal issue in the northwestern side of the town, and these sites are surrounded by existing residential development for various income categories. Similarly, the 100-year flood zone runs east-west through the center of Yucca Valley and affects a few sites in the Sites Inventory and existing residential development for various income categories throughout the town. Realistic development capacity on sites that are partially within a flood zone has been reduced to only develop on the portion of the site outside the flood zone. Overall, the town is located in a desert climate where flash floods are relatively common and unavoidable, so some threat of flooding issues cannot be entirely avoided in the town. The mitigation measures to address these wildfire and flood risks are listed in the Environmental Constraints section of this housing element and provide a cost-effective strategy to ensure safe, resilient housing development on these sites.

### **Attached and Multifamily Opportunities**

The C-MU zoning district allows residential development up to 40 units per acre and is a resource for attached and multifamily housing types. Residential uses are permitted with Site Plan and Design Reviewa Specific Plan\_in mixed-use development with residential over retail/office or with uses distributed horizontally on a site. -One hundred percent residential projects are not-allowed in the C-MU zone. The General Plan Land Use Element policies encourage housing development in the C-MU zoning district to create vibrant, walkable districts. The land inventory conservatively assumes that only 50 percent of each site, analyzed at 80 percent of maximum



density, will be developed for residential uses. In Yucca Valley, this density could facilitate housing that is readily affordable to lower-and moderate-income households.

The R-M-8 and R-M-10 zoning districts allow housing types between 8 and 10 units per acre. Potential development types include small lot subdivisions, condominiums, townhomes, stacked flats, and apartments. Based on existing rents, development at this density will be readily affordable to moderate income households and above moderate income households. The land inventory conservatively estimates that development in the R-M-10 zoning district will help to meet the moderate income RHNA.

The land inventory conservatively assumes that the units in the C-MU will be affordable to lower and moderate income households. Any site that cannot accommodate more than one unit is assumed to be affordable to only above moderate income households.

In addition to the zoning districts, the Corridor Residential Overlay, a land use overlay area in the General Plan, provides residential development potential between 14.1 and 25 units per acre on select sites designated for Commercial development. The General Plan Land Use Element policy direction encourages housing development to revitalize underperforming areas of a commercial corridor and improve walkability between homes and stores, medical offices, and other nonresidential uses. The land use inventory conservatively assumes that this land could be developed as entirely commercial development, and these sites are excluded from the Sites Inventory.

### Old Town Specific Plan

The Old Town Specific Plan was adopted by the Town Council in 2007. The Specific Plan includes land that allows residential development, with very flexible development standards to encourage creativity in design and a variety of housing types. One of the Specific Plan's goals is to "Provide a diversity of housing opportunities that responds to a variety of local needs, incomes, densities, and promote a vibrant Old Town area."

Residential uses are allowed as standalone buildings or in mixed-use structures on 25 vacant sites, or 2.3 acres, within the Specific Plan area that are readily available for residential development. The total residential development capacity for the Specific Plan is 58 units. Maximum densities range from 24 to 40 units per acre. Old Town is planned to be the densest area of the community. These high densities accommodate housing types that are typically affordable

to lower income households. The density is intended to bring residents closer to businesses and services, encourage walking, and create a bustling "main street" atmosphere that fits with Yucca Valley's small-town character.

### Single-Family Homes

Single-family detached homes are an important resource for large families, households seeking to build equity, households that are building wealth and need high-end housing opportunities to keep them in Yucca Valley, and retirees who may desire space and privacy.

There are 84.7 acres of vacant R-L-1 (1 unit per acre) sites and 0.9 acres of vacant R-L-2.5 (2.5 units per acre) sites in the land inventory. There are also 8.0 acres of vacant R-S-2 (2 units per acre) sites, and 68.8 acres of vacant R-S-5/R-S-5-Senior (5 units per acre) sites in the land inventory. These designations allow housing between one and five units per acre. All four of these low density designations are assumed to accommodate housing that is only affordable to above moderate income households.

The land inventory provides an ample surplus of sites to meet the RHNA for all income levels. A detailed land inventory is included in the Sites Inventory.

### Addressing the RHNA

Consideration of sites suitable for development of lower-income housing is based on properties that have suitable land designations, densities, and conditions to be considered likely to develop with multifamily housing. All properties listed in Table HTR-41 as potential sites for lower-income housing have the potential to develop at densities of 20 units per acre or greater, with adequate infrastructure, and within the time frame of the Housing Element. These properties have the regulatory and physical conditions suitable for facilitating affordable housing development and have not been included in the inventories of the past two housing elements. Multiple areas of the town are likely to accommodate higher-density residential development, some of which could be affordable housing, including sites within the Old Town Specific Plan area. The 2014 General Plan Update and Development Code update rezoned land, and many of those parcels are appropriate for accommodating the lower income RHNA. Parcels that were less than 0.5 acres and 10 acres or larger were excluded from consideration for the lower income RHNA.



None of the properties in the vacant land inventory are constrained by environmental conditions or a lack of access to water and sewer service. All the properties listed in the Sites Inventory and summarized above can be served by the Hi-Desert Water District (see the Constraints section for additional details.) However, some sites may need relatively minor additional work to connect with existing lines and services. Parcels lacking sewer or water service were excluded from the list of vacant properties appropriate for affordable housing.

As shown in Table HTR-41, the town currently has an abundance of parcels suitable for housing across all-income categories. The town currently has sufficient sites to meet its RHNA numbers, shown at the town scale in Figure HTR-13 and zoomed in to depict site details in Figures HTR-13 through -16. All sites shown in the maps are served by the Hi-Desert Water District.

Figure HTR-13 Vacant Land Inventory, Town Scale

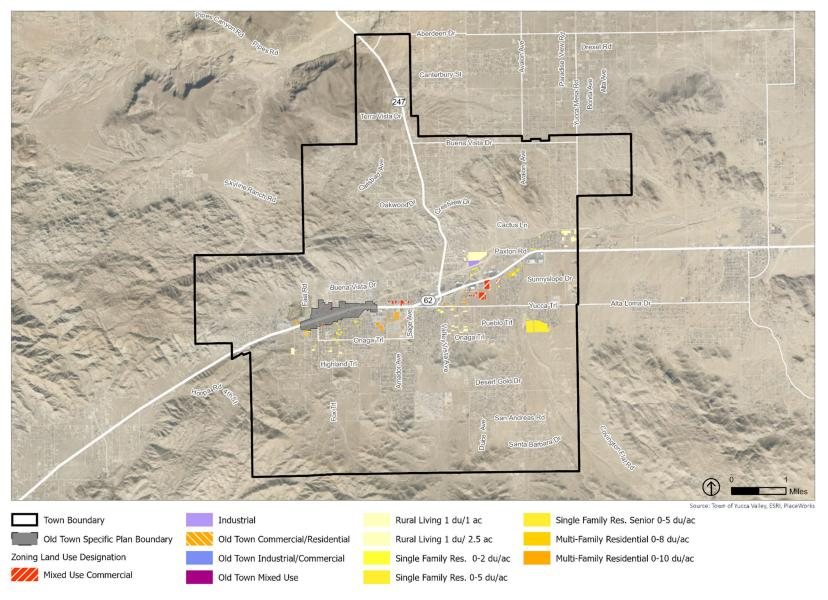




Figure HTR-14 Vacant Land Inventory, West Side Inventory Scale

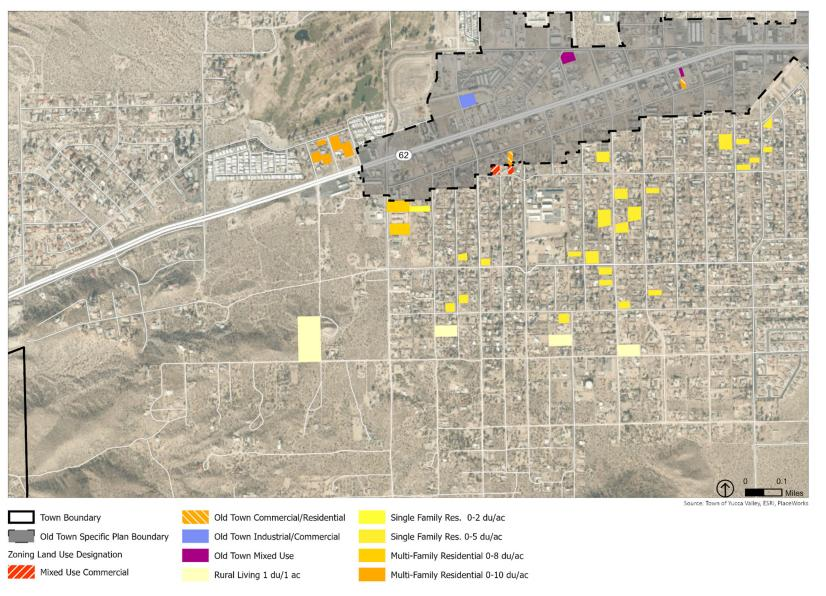


Figure HTR-15 Vacant Land Inventory, Central Inventory Scale

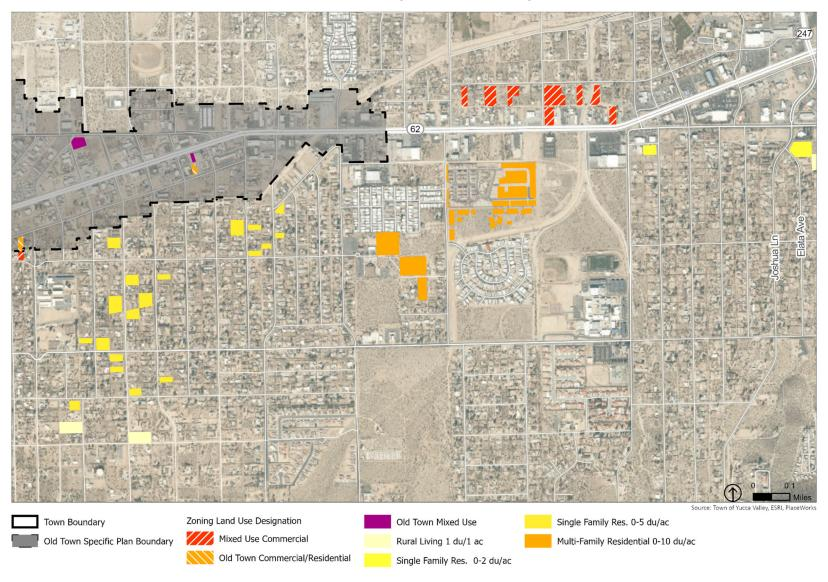
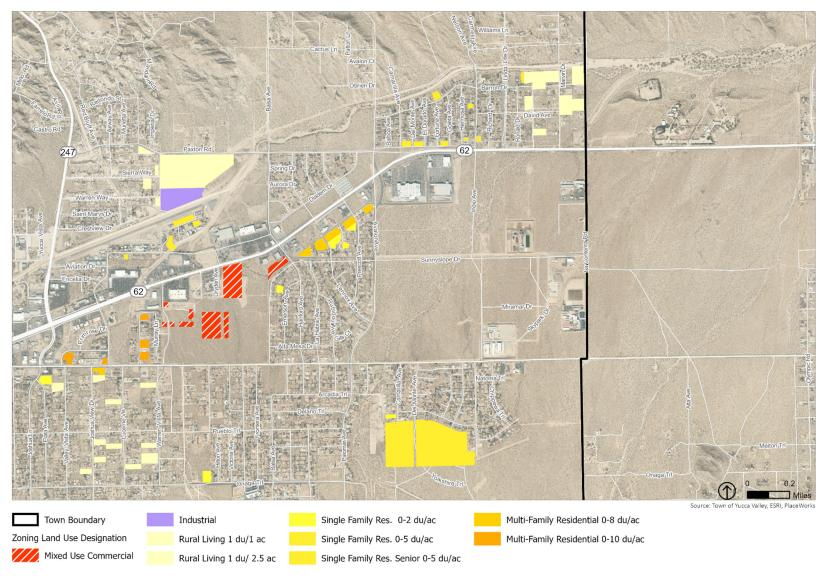




Figure HTR-16
Vacant Land Inventory, East Side Inventory Scale



### **PREVIOUS HOUSING** 5 **ELEMENT PROGRESS**

The 2014-2021 Housing Element established a series of goals, policies, and programs to meet the RHNA and address other housing issues. The Town's most significant accomplishment in implementing the 2014-2021 Housing Element was adopting the General Plan Update and incorporating most of the implementation items into the Development Code. In addition, the Town worked diligently to address the housing needs of special needs groups. Some of the accomplishments are highlighted below:

#### All Special Needs Groups:

- Adopted new land use designations that concentrate higher density residential development opportunities in accessible areas.
- Adopted new development standards that require new housing projects to have adequate public improvements.
- Processed several lot merger applications in the Old Town Specific Plan to streamline the approval process and encourage affordable housing.
- Obtained \$1.4 million in CDBG allocation funds in part for targeted code enforcement to ensure safe, habitable housing conditions.
- Updated the Density Bonus Ordinance in 2014 to encourage affordable housing development in compliance with State law.
- Participated as a member of the San Bernardino County Urban County Consortium to obtain federal funding for affordable housing and community development.

#### **Homeless Persons:**

Adopted new land use designations and development standards that allow transitional and supportive housing by right.



- Extremely Low Income Households and Small Households:
  - Adopted new land use designations and development standards that encourage housing types to address small, lower income households.

The adopted Housing Element set five goals:

- High quality housing with a variety of development types, sizes, and affordability levels to accommodate the diverse lifestyle and life stage needs of current and future residents.
- Stable, sustainable neighborhoods served by parks, infrastructure, and other public services and amenities.
- Affordable housing opportunities for extremely low, very low-, low-, and moderate-income households.
- Ensured longevity and quality of the affordable housing stock.
- Equal housing opportunities for all Yucca Valley residents.

Table HTR-42 describes the progress made toward implementing policies and programs designed to meet these goals.

Table HTR-42 2014–2021 Housing Element Progress

Housing Program	Progress	Continue/Modify/Delete	
Program H1-1  Maintain an inventory of all vacant land suitable for residential development to ensure adequate capacity to meet the Regional Housing Needs Assessment.	The Town included an inventory for all vacant land suitable for residential development in the Housing Technical Report of the General Plan. The Town will continue to include an inventory in its Housing Element when it is updated and will monitor and maintain sufficient sites to address the RHNA per State law.	Delete.	
Timing: Annually	sufficient sites to address the Kniva per State law.		
Program H1-2 Adopt the Corridor Residential Overlay, Mixed Use-Town Center, and Mixed Use-Civic Center land use designations in the General Plan and development standards in the Development Code to encourage and facilitate housing types up to 25 dwelling units per acre.	These land use designations and development standards were adopted in 2014 as part of the General Plan update. The Corridor Residential Overlay has not been codified.	Amend and continue.	
Timing: In progress as part of General Plan and Development Code updates; adopt in FY 2013/2014			
Program H1-3  Monitor building capacity of all sites within specific plans listed in the Land Inventory to help ensure that adequate lower income capacity is maintained throughout the planning period.	No permits were issued during the planning period in the Old Town Specific Plan area. Therefore, the building capacity has not changed.	Continue.	
Timing: Annually			
Program H1-4 Encourage housing types that address the housing needs of small, lower income households by continuing to permit second units by right in single-family detached residential-only zones and single room occupancy units through a conditional use permit in the Industrial zone.	Regulations to enforce this program were adopted in 2014 as part of the Development Code update. Regulations for ADUs were subsequently updated in 2018 to reflect changes to State law. The Town has not updated the ADU regulations since 2018 to reflect more recent State law changes but is implementing State law directly from State regulations.	Amend to reflect accomplishments and continue.	
Timing: Ongoing			
Program H1-5 Continue to allow emergency shelters by right, with approval of a Special Use Permit, in the Industrial zone. Transitional and supportive housing shall be subject to only those restrictions that apply to other residential uses in the same zone. This is in accordance with Government Code Section 65583(a)(7).	Regulations to address State law regarding transitional and supportive housing were adopted in 2014 as part of the Development Code update. Emergency shelters continue to be allowed by right in Industrial zones with a ministerial Special Use Permit.	Amend to reflect accomplishments, compliance with current State law and continue.	
Timing: Ongoing			



Table HTR-42

2014–2021 Housing Element Progress

2014–2021 Housing Element Progress  Housing Program	Progress	Continue/Modify/Delete
Program H1-6 Provide technical assistance to facilitate lot consolidation in the Old Town Specific Plan area and seek opportunities to streamline the approval process.	Seven applications for lot mergers were submitted between 2015 and 2018 for the Old Town Specific Plan Area.	Continue.
Timing: Ongoing		
Program H1-7 Encourage applicants of new multifamily and single-family attached projects to include units with two or more bedrooms to accommodate the housing needs of Yucca Valley families. Raise awareness of this need through pre-application meetings and through the Town's website.	No applications for multifamily or single-family attached projects were submitted during the planning period.	Continue.
Timing: Update the website by June 2014		
Program H1-8 Require multifamily projects with 16 or more units to provide an on-site property manager, per Government Code Section 65582.2. Timing: Ongoing	No applications for multifamily projects were submitted during the planning period. Therefore, the requirement for an on-site property manager has not been exercised. This program will not be proposed to continue in the updated Housing Element. Other programs will address multifamily housing.	Delete.
Program H2-1 Concentrate higher density residential development opportunities in proximity to public transit, public facilities, the first phase of wastewater service, and commercial uses. This will create an accessible and convenient living environment for seniors, persons with disabilities, and lower income families.	Regulations to enforce this program were adopted in 2014 as part of the General Plan update and the Development Code update. These regulations have not been codified.	Amend to reflect accomplishments and continue.
Timing: In progress as part of General Plan and Development Code updates; adopt in FY 2013/2014		
Program H2-2 Encourage developers of affordable or age-restricted housing to confer with local public transportation providers to ensure adequate service to the project area as feasible.	No applications for affordable or age-restricted projects were submitted during the planning period. Therefore, the Town has not had the opportunity to encourage affordable housing developers to confer with local public transportation providers.	Continue.
Timing: Ongoing, consultation typically occurs in the preapplication meeting		

## HOUSING TECHNICAL REPORT

Table HTR-42 2014–2021 Housing Element Progress

ns to enforce this program were adopted in 2014 as part of opment Code update.	Delete.
an Flandard was a war idad to the Hij Dagart West of District	
on Flores and come in manifold and the Alexa III. December 1971 1971	
ng Element was provided to the Hi-Desert Water District otion in 2014. The Town will take this action again when ousing Element is adopted.	Continue.
ations for subdivisions were submitted during the planning erefore, the Town has not had the opportunity to the use of LEED design principles or other energy programs.	Continue.
	Continue.
·	Continue.
r	e the use of LEED design principles or other energy programs.  Ins to enforce this program were adopted in 2014 as part of opment Code update.  Compliance Division continues to monitor substandard within town limits.



Table HTR-42

2014–2021 Housing Element Progress

Housing Program	Progress	Continue/Modify/Delete
Program H2-8 Encourage the formation of neighborhood watch programs to promote safety in residential areas.	The Town continues to support the expansion of Neighborhood Watch programs. This will not be continued as a Housing Element program.	Delete.
Timing: Ongoing		
Program H3-1 Continue to seek additional financial resources, including Low Income Housing Tax Credits, for the construction of select deed-restricted affordable housing projects.	No applications were submitted during the planning period for affordable housing projects.	Combine with Program H3-5 and continue.
Timing: Ongoing		
Program H3-2 Continue to update the Density Bonus Ordinance (when amended by the state) to incentivize affordable housing. Timing: Ongoing	Regulations to enforce this program were adopted in 2014 as part of the Development Code update. The Town has not updated the Density Bonus Ordinance since 2014 to comply with more recent updates to State law.	Amend and continue to reflect more recent changes to State law.
Program H3-3  Maintain membership in the San Bernardino County Urban County Consortium to participate in the County's efforts to obtain federal funding for affordable housing and community development.	The Town continues to be a member of the San Bernardino County Urban County Consortium. Since 2014, the Town has used \$1.4 million in CDBG allocation funds for targeted code enforcement and community development, including Community Center improvements.	Continue.
Timing: Ongoing		
Program H3-4 Coordinate with the San Bernardino County Housing Authority to ensure that Section 8 housing assistance, an important resource for lower income households, is provided in Yucca Valley. Timing: Annually as part of the HCD Annual Report preparation process	Information on Section 8 voucher availability is available to the public on the Town's website and at Town Hall. The Housing Authority of the County of San Bernardino receives an annual allocation of funding that provides the rental assistance payments for nearly 10,000 families in the county. Of those, 65 families have chosen to rent homes in Yucca Valley.	Continue.

### HOUSING TECHNICAL REPORT

Table HTR-42 2014–2021 Housing Element Progress

Housing Program	Progress	Continue/Modify/Delete
Program H3-5 Assist qualified developers, nonprofit organizations, and agencies in the preparation of applications for county, state, and federal housing grants and loans for the construction of lower and moderate income housing in Yucca Valley. The Town shall process requests that require supportive documentation within 30 days of receipt.	No applications were submitted during the planning period for low or moderate income projects. Therefore, the Town has not had the opportunity to assist developers, nonprofit organizations, and agencies in the preparation of grant or loan applications for affordable housing.	Combine with Program H3-1 and continue.
Timing: Ongoing		
Program H3-6 Distribute San Bernardino County lower and moderate income rental housing and homebuyer assistance program information at Town Hall and on the Town's website.	This information is available to the public on the Town's website and at Town Hall.	Combine with Program H4-2 and continue.
Timing: Ongoing		
Program H4-1 Facilitate the preservation of any deed-restricted affordable housing units by notifying the San Bernardino County Housing Authority and other qualified entities. The Town will be responsible for monitoring at-risk projects on an ongoing basis and will provide relevant information to tenants and the community as needed.	There are no at-risk, deed-restricted affordable housing units within the town limits. The Town will continue to monitor for at-risk units in compliance with State law throughout the upcoming Housing Element planning period.	Amend to comply with current State law and continue.
Timing: Ongoing, track through the Annual Report to HCD		
Program H4-2 Continue to distribute the County of San Bernardino's materials for developers and low income households which detail the programs available to both parties for assistance in the development and rehabilitation of low income housing. Materials will be available at Town Hall and online.  Timing: Ongoing	This information is available to the public on the Town's website and at Town Hall.	Combine with Program H3-6 and continue.



#### Table HTR-42 2014–2021 Housing Element Progress

**Progress Continue/Modify/Delete Housing Program Program H4-3** No applications were submitted during the planning period for the Continue. Continue to regulate the conversion of mobile home parks to conversion of mobile home parks. Therefore, the Town has not had permanent housing by ordinance to ensure that an appropriate the opportunity to regulate the conversion of mobile home parks to relocation plan for park residents is developed and implemented. permanent housing. Timing: Ongoing Delete because Program H4-2 **Program H4-4** The Town continues to monitor new funding sources for housing Seek new funding sources to continue the Home Rehabilitation projects. The Town continues to encourage home rehabilitation by will continue the coordination partnering with the County to operate the Home Rehabilitation Program to enable lower income and senior households to with the County as part of maintain and rehabilitate their homes. Once funding has been Program. Program H3-6. secured, the program shall be advertised on the Town's website and at Town Hall, the Community Center, the Library, and local churches and social service agencies. Timing: Ongoing; program was previously funded through the Redevelopment Agency Program H5-1 The Town continues to refer any housing complaints to the Inland Combine with Program H5-2 Refer local fair housing complaints to the Inland Fair Housing Fair Housing Mediation Board through the Code Compliance and HF-4 and continue. Also Mediation Board, which provides landlord and tenant conflict amend to address Assembly Division. resolution and other fair housing services. Bill 686 related to fair housing.

## Timing: Ongoing Program H5-2

Continue to distribute fair housing information from the San Bernardino Housing Authority, Inland Fair Housing Mediation Board, San Bernardino County Community Housing Resource Board, or other appropriate agency, at Town Hall, other public facilities, religious institutions, and on the Town's website.

This information is available to the public on the Town's website and at Town Hall. The Town has not distributed fair housing information at other public facilities or religious institutions during the planning period.

Combine with Program H5-1 and H5-4 and continue. Also amend to address Assembly Bill 686 related to fair housing.

## Timing: Ongoing Program H5-3

Timing: Ongoing

Continue reasonable accommodation procedures to accommodate modifications to, land use, zoning, and permitting processes to provide more housing options for people with disabilities.

Regulations to enforce this program were adopted in 2014 as part of the Development Code update.

Continue.

184 Town of Yucca Valley Housing Technical Report

### HOUSING TECHNICAL REPORT

#### Table HTR-42

2014–2021 Housing Element Progress

Housing Program	Progress	Continue/Modify/Delete
Program H5-4 Continue to enforce the Fair Housing Act, which sets forth accessibility standards for multifamily projects with four or more units.  Timing: Ongoing	The Town continues to enforce the Fair Housing Act through Building Division requirements.	Combine with Program H5-1 and H5-2 and continue. Also amend to address Assembly Bill 686 related to fair housing.



This page intentionally left blank.



						,	VACANT SI	TES THAT A	LLOW RESIDE	NTIAL DEVELO	PMENT							
Address/Intersection	Zip Code	APN	General Plan Land Use	Zoning	Minimum Density Allowed (units/acre)	Maximum Density Allowed (units/acre)	Parcel Size (Acres)	Maximum Units Allowed	Existing Use/Vacancy	Infrastructure	Ownership	Repeat Site?	Site Status <sup>1</sup>	Lower Income Capacity	Moderate Income Capacity	Above Moderate Capacity	Total Capacity	Environmental Constraints
0 CAMARILLA AVE	92284	058860117	RR-0.5	R-S-2	n/a	2	0.61	2	Vacant	Yes - Current	NO – Privately Owned	No	Available			1	1	No
UTE TRL AND HERMOSA AV	92284	058804140	LDR	R-S-5 Senior	n/a	5	49.81	250	Vacant	Yes - Current	NO – Privately Owned	No	Available			200	200	No
0 ONAGA TRL	92284	058802136	RR-0.5	R-S-2	n/a	2	1.42	3	Vacant	Yes - Current	NO – Privately Owned	No	Available			2	2	No
0 ELK TRL	92284	058625201	LDR	R-S-5	n/a	5	0.35	2	Vacant	Yes - Current	NO – Privately Owned	No	Available			1	1	No
7788 SHAWNEE TRL	92284	058618112	LDR	R-S-5	n/a	5	0.38	2	Vacant	Yes - Current	NO – Privately Owned	No	Available			1	1	No
0 WARREN VISTA AVE	92284	058727307	RR-1	R-L-1	n/a	1	1.24	2	Vacant	Yes - Current	NO – Privately Owned	No	Available			1	1	No
7681 FOX UNIT A & UNIT B	92284	058637205	LDR	R-S-5	n/a	5	0.78	4	Vacant	Yes - Current	NO – Privately Owned	No	Available			3	3	No
0 FOX TRL	92284	058637104	LDR	R-S-5	n/a	5	0.33	2	Vacant	Yes - Current	NO – Privately Owned	No	Available			1	1	No
0 MOUNTAIN VIEW TR	92284	058624103	RR-1	R-L-1	n/a	1	1.24	2	Vacant	Yes - Current	NO – Privately Owned	No	Available			1	1	No
0 LUCERNE VISTA AVE	92284	058727109	RR-1	R-L-1	n/a	1	1.24	2	Vacant	Yes - Current	NO – Privately Owned	No	Available			1	1	No
0 LUCERNE VISTA	92284	058727404	RR-1	R-L-1	n/a	1	1.23	2	Vacant	Yes - Current	NO – Privately Owned	No	Available			1	1	No
JOSHUA VIEW TRL AND ON	92284	058728407	RR-1	R-L-1	n/a	1	1.00	2	Vacant	Yes - Current	NO – Privately Owned	No	Available			1	1	No
0 ELK TRL	92284	058637308	LDR	R-S-5	n/a	5	0.61	4	Vacant	Yes - Current	NO – Privately Owned	No	Available			3	3	No
0 SHAWNEE TRL	92284	058616202	LDR	R-S-5	n/a	5	0.30	2	Vacant	Yes - Current	NO – Privately Owned	No	Available			1	1	No
0 ACOMA TRL	92284	058706304	LDR	R-S-5	n/a	5	0.23	2	Vacant	Yes - Current	NO – Privately Owned	No	Available			1	1	No
7607 KICKAPOO TR	92284	058617118	MDR	R-M-8	n/a	8	1.10	9	Vacant	Yes - Current	NO – Privately Owned	No	Available			7	7	No
0 YUCCA TRL	92284	058728315	MDR	R-M-8	n/a	8	0.62	5	Vacant	Yes - Current	NO – Privately Owned	No	Available			4	4	No
0 YUCCA TRL	92285	058728311	MDR	R-M-8	n/a	8	0.33	3	Vacant	Yes - Current	NO – Privately Owned	No	Available			2	2	No
INCA TRL AND ONAGA TRI	92284	058615101	LDR	R-S-5	n/a	5	0.31	2	Vacant	Yes - Current	NO – Privately Owned	No	Available			1	1	No
55685 NAVAJO TRL	92284	058619405	LDR	R-S-5	n/a	5	0.47	3	Vacant	Yes - Current	NO – Privately Owned	No	Available			2	2	No
0 DEER TRL	92284	058625403	LDR	R-S-5	n/a	5	0.35	2	Vacant	Yes - Current	NO – Privately Owned	No	Available			1	1	No
0 MT VIEW TRL	92284	058606130	RR-1	R-L-1	n/a	1	5.01	6	Vacant	Yes - Current	NO – Privately Owned	No	Available			4	4	No
7484 ACOMA TR	92284	058706209	LDR	R-S-5	n/a	5	0.24	2	Vacant	Yes - Current	NO – Privately Owned	No	Available			1	1	No
0 ONAGA TRL	92284	058637702	LDR	R-S-5	n/a	5	0.46	3	Vacant	Yes - Current	NO – Privately Owned	No	Available			2.	2.	No
LUCERNE VISTA AND ONAC	92284	058727319	RR-1	R-L-1	n/a	1	1.23	2	Vacant	Yes - Current	NO – Privately Owned	No	Available			1	1	No
7769 SHAWANEE TRL	92284	058618202	LDR	R-S-5	n/a	5	0.37	2	Vacant	Yes - Current	NO – Privately Owned	No	Available			1	1	No
JEMEZ TRL AND NAVAJO T	92284	058617139	RR-1	R-L-1	n/a	1	1.26	2	Vacant	Yes - Current	NO – Privately Owned	No	Available			2	2	No
7329 JOSHUA VIEW S	92284	058728309	RR-1	R-L-1	n/a	1	1.12	2	Vacant	Yes - Current	NO – Privately Owned	No	Available			1	1	No
7331 JOSHUA LN	92284	058711305	MHDR	R-S-2	n/a	2	0.65	2	Vacant	Yes - Current	NO – Privately Owned	No	Available			2	2	No
7336 ASTER AVE	92284	058710111	RR-0.5	R-S-2	n/a	2	0.60	2	Vacant	Yes - Current	NO – Privately Owned	No	Available			1	1	No
0 JOSHUA VIEW DR	92277	058728410	RR-1	R-5-2 R-L-1	n/a	1	1.00	2	Vacant	Yes - Current	NO – Privately Owned	No	Available			2	2	No
0 WARREN VISTA AVE	92284	058727309	RR-1	R-L-1	n/a	1	2.49	3	Vacant	Yes - Current	NO – Privately Owned	No	Available			2	2	No
0 ELK TR	92284	058625306	LDR	R-L-1 R-S-5	n/a	5	0.39	2	Vacant	Yes - Current	NO – Privately Owned	No	Available			1	1	No
FOX TRL AND MOUNTAIN V	92284	058620217	RR-1	R-S-3 R-L-1	n/a	1	1.26	2	Vacant	Yes - Current	ES – Special District-Owne	No No	Available			1	1	No
7349 JOSHUA	92284	058711304	MHDR	R-L-1 R-S-2	n/a	2	0.80	2	Vacant	Yes - Current	NO – Privately Owned	No	Available			2	2	No
0 JOSHUA VIEW SOUTH	92284	058728507	RR-1	R-S-2 R-L-1	n/a	1		2	Vacant	Yes - Current	NO – Privately Owned	No	Available			1	1	No
3				1	<u> </u>	1	1.01				,		-			2	2	
7364 WARREN VISTA AVE	92284	058727214	RR-1	R-L-1	n/a	1	1.24	2	Vacant	Yes - Current	NO – Privately Owned	No	Available			2	2	No
0 VALLEY VISTA AVE	92284	058728104	RR-1	R-L-1	n/a	- I	1.46	2	Vacant	Yes - Current	NO – Privately Owned	No	Available			2	1	No
56139 PAPAGO TRL	92284	058706309	LDR	R-S-5	n/a	5	0.28	2	Vacant	Yes - Current	NO – Privately Owned	No	Available			1	1	No
7445 APACHE TRL	92284	058629406	LDR	R-S-5	n/a	5	0.33	2	Vacant	Yes - Current	NO – Privately Owned	No	Available			1	1	No
0 APACHE TRL	92284	058629305	LDR	R-S-5	n/a	5	0.33	2	Vacant	Yes - Current	NO – Privately Owned	No	Available			1	1 1	No
APACHE TRL AND PUEBLO	92284	058629306	LDR	R-S-5	n/a	5	0.33	2	Vacant	Yes - Current	NO – Privately Owned	No	Available			1	1	No
7476 ELK UNIT A & UNIT B T	92284	058634204	LDR	R-S-5	n/a	5	0.65	4	Vacant	Yes - Current	NO – Privately Owned	No	Available			3	3	No
7566 KICKAPOO TR	92284	058617120	MDR	R-M-8	n/a	8	1.25	11	Vacant	Yes - Current	NO – Privately Owned	No	Available			8	8	No
0 ELK TRL	92284	058636211	LDR	R-S-5	n/a	5	1.06	6	Vacant	Yes - Current	NO – Privately Owned	No	Available			4	4	No
7493 APACHE TRL	92284	058629401	LDR	R-S-5	n/a	5	0.32	2	Vacant	Yes - Current	NO – Privately Owned	No	Available			1	1	No

						,	VACANT S	TES THAT A	LLOW RESIDE	NTIAL DEVELO	PMENT							
Address/Intersection	Zip Code	APN	General Plan Land Use	Zoning	Minimum Density Allowed (units/acre)	Maximum Density Allowed (units/acre)	Parcel Size (Acres)	Maximum Units Allowed	Existing Use/Vacancy	Infrastructure	Ownership	Repeat Site?	Site Status <sup>1</sup>	Lower Income Capacity	Moderate Income Capacity	Above Moderate Capacity	Total Capacity	Environmental Constraints
JEMEZ TRL AND SANTA FE	92284	058617122	RR-0.5	R-S-2	n/a	2	0.57	2	Vacant	Yes - Current	NO – Privately Owned	No	Available			1	1	No
0 DEER TRL	92284	058636310	LDR	R-S-5	n/a	5	0.88	5	Vacant	Yes - Current	NO – Privately Owned	No	Available			4	4	No
0 DEER TRL	92284	058636404	LDR	R-S-5	n/a	5	0.33	2	Vacant	Yes - Current	NO – Privately Owned	No	Available			1	1	No
7543 ELK TR	92284	058636304	LDR	R-S-5	n/a	5	0.65	4	Vacant	Yes - Current	NO – Privately Owned	No	Available			3	3	No
0 APACHE TRL	92284	058629304	LDR	R-S-5	n/a	5	0.33	2	Vacant	Yes - Current	NO – Privately Owned	No	Available			1	1	No
PAXTON RD AND OLD MILE	92284	059617402	RR-0.5	R-L-2.5	n/a	2.5	0.94	3	Vacant	Yes - Current	NO – Privately Owned	No	Available			2	2	No
WARREN WAY AND WARRE	92284	059539129	RR-0.5	R-L-1	n/a	1	0.64	1	Vacant	Yes - Current	NO – Privately Owned	No	Available			1	1	No
57573 SUNNYSLOPE DR	92284	059526205	LDR	R-S-5	n/a	5	0.30	2	Vacant	Yes - Current	NO – Privately Owned	No	Available			1	1	No
0 WARREN VISTA AVE	92284	059535126	RR-0.5	R-L-1	n/a	1	0.55	1	Vacant	Yes - Current	NO – Privately Owned	No	Available			1	1	No
0 SIERRA WAY	92284	059539132	RR-0.5	R-L-1	n/a	1	1.22	2	Vacant	Yes - Current	NO – Privately Owned	No	Available			1	1	No
0 PALISADE DR	92284	060150108	MDR	R-M-8	n/a	8	0.44	4	Vacant	Yes - Current	NO – Privately Owned	No	Available			3	3	No
0 PALISADE DR	92284	060150107	MDR	R-M-8	n/a	8	0.41	4	Vacant	Yes - Current	NO – Privately Owned	No	Available			3	3	No
0 PALISADE DR	92284	060150106	MDR	R-M-8	n/a	8	0.41	4	Vacant	Yes - Current	NO – Privately Owned	No	Available			3	3	No
PALISADE WAY AND PALISA	92284	060150109	RR-0.5	R-S-2	n/a	2	0.83	2	Vacant	Yes - Current	NO – Privately Owned	No	Available			1	1	No
0 PALISADE DR	92284	060150105	MDR	R-M-8	n/a	8	0.41	4	Vacant	Yes - Current	NO – Privately Owned	No	Available			4	4	No
6823 WARREN VISTA AVE	92284	060156163	LDR	R-S-5	n/a	5	0.18	1	Vacant	Yes - Current	NO – Privately Owned	No	Available			1	1	No
LENNOX AVE AND SUNNYS	92284	060150201	MDR	R-M-8	n/a	8	0.56	5	Vacant	Yes - Current	NO – Privately Owned	No	Available			4	4	No
6829 WARREN VISTA AVE	92284	060156164	LDR	R-S-5	n/a	5	0.20	1	Vacant	Yes - Current	NO – Privately Owned	No	Available			1	1	No
LENNOX AVE AND PALISAI	92284	060150104	RR-0.5	R-S-2	n/a	2	0.64	2	Vacant	Yes - Current	NO – Privately Owned	No	Available			1	1	No
CRESTVIEW DR AND AIRWA	92284	060101231	RR-1	R-L-1	n/a	1	40.56	41	Vacant	Yes - Current	NO – Privately Owned	No	Available			32	32	No
0 WARREN VISTA DR	92284	060156104	LDR	R-S-5	n/a	5	0.40	3	Vacant	Yes - Current	NO – Privately Owned	No	Available		+	2	2	No
LENNOX AVE AND SUNNYS	92284	060150202	MDR	R-M-8	n/a	8	0.40	5	Vacant	Yes - Current	NO – Privately Owned	No	Available		+	1	4	No
6839 PALISADE WAY	92284	060150202	RR-0.5	R-N1-6 R-S-2	n/a	2	0.55	2	Vacant	Yes - Current	NO – Privately Owned	No	Available		+	1	1	No
0 WARREN VISTA DR	92284	060151101	LDR	R-S-5	n/a	5	0.53	3	Vacant	Yes - Current	NO – Privately Owned	No	Available		+	2	2	No
AVALON AVE AND PALISAI		060150103	MDR	+		8		4			,		Available			3	2	
	92284	<b>!</b>		R-M-8	n/a		0.43	4	Vacant	Yes - Current	NO – Privately Owned	No				3	2	No
0 PALISADE DR	92284	060151212	MDR	R-M-8	n/a	8	0.42	4	Vacant	Yes - Current	NO – Privately Owned	No	Available			3	3	No
LENNOX AVE AND SUNNYS	-	060150203	MDR	R-M-8	n/a	8	0.45	4	Vacant	Yes - Current	NO – Privately Owned	No	Available		<u> </u>	3	3	No
0 SUNNYSLOPE DR	92284	060150207	MDR	R-M-8	n/a	8	0.53	5	Vacant	Yes - Current	NO – Privately Owned	No	Available		<u> </u>	4	4	No
0 SUNNYSLOPE DR.	92284	060150208	MDR	R-M-8	n/a	8	0.61	5	Vacant	Yes - Current	NO – Privately Owned	No	Available			4	4	No
0 LINDBERGH LN	92284	060156134	LDR	R-S-5	n/a	5	0.18	1	Vacant	Yes - Current	NO – Privately Owned	No	Available			1	1	No
0 LINDBERGH LN	92284	060156135	LDR	R-S-5	n/a	5	0.18	1	Vacant	Yes - Current	NO – Privately Owned	No	Available			1	1	No
0 LINDBERGH LN	92284	060156136	LDR	R-S-5	n/a	5	0.18	1	Vacant	Yes - Current	NO – Privately Owned	No	Available			1	1	No
0 PALISADE DR	92284	060151107	MDR	R-M-8	n/a	8	0.44	4	Vacant	Yes - Current	NO – Privately Owned	No	Available		1	3	3	No
0 LINDBERGH LN	92284	060156137	LDR	R-S-5	n/a	5	0.18	1	Vacant	Yes - Current	NO – Privately Owned	No	Available			1	1	No
0 EMERSON AVE	92284	060134112	RR-0.5	R-S-2	n/a	2	0.70	2	Vacant	Yes - Current	NO – Privately Owned	No	Available			1	1	No
0 LINDBERGH LN	92284	060156138	LDR	R-S-5	n/a	5	0.18	1	Vacant	Yes - Current	NO – Privately Owned	No	Available			1	1	No
0 PALISADE DR	92284	060151106	MDR	R-M-8	n/a	8	0.43	4	Vacant	Yes - Current	NO – Privately Owned	No	Available			3	3	No
0 LINDBERGH LN	92284	060156139	LDR	R-S-5	n/a	5	0.18	1	Vacant	Yes - Current	NO – Privately Owned	No	Available		]	1	1	No
0 LINDBERGH LN	92284	060156140	LDR	R-S-5	n/a	5	0.18	1	Vacant	Yes - Current	NO – Privately Owned	No	Available			1	1	No
LINDBERGH LN AND CRES	92284	060156160	LDR	R-S-5	n/a	5	0.18	1	Vacant	Yes - Current	NO – Privately Owned	No	Available			1	1	No
0 LINDBERGH LN	92284	060156141	LDR	R-S-5	n/a	5	0.18	1	Vacant	Yes - Current	NO – Privately Owned	No	Available			1	1	No
0 LINDBERGH LN	92284	060156123	LDR	R-S-5	n/a	5	0.18	1	Vacant	Yes - Current	NO – Privately Owned	No	Available			1	1	No
0 PALISADE DR	92284	060151105	MDR	R-M-8	n/a	8	0.43	4	Vacant	Yes - Current	NO – Privately Owned	No	Available			3	3	No
0 LINDBERGH LN	92284	060156142	LDR	R-S-5	n/a	5	0.18	1	Vacant	Yes - Current	NO – Privately Owned	No	Available			1	1	No
0 LINDBERGH LN	92284	060156122	LDR	R-S-5	n/a	5	0.18	1	Vacant	Yes - Current	NO – Privately Owned	No	Available			1	1	No
PRESCOTT AVE AND PALISA	92284	060151108	RR-0.5	R-S-2	n/a	2	0.66	2	Vacant	Yes - Current	NO – Privately Owned	No	Available		1	1	1	No

						,	VACANT SI	TES THAT A	LLOW RESIDE	NTIAL DEVELO	PMENT							
Address/Intersection	Zip Code	APN	Use	Zoning	Minimum Density Allowed (units/acre)	Maximum Density Allowed (units/acre)	Parcel Size (Acres)	Maximum Units Allowed	Existing Use/Vacancy	Infrastructure	Ownership	Repeat Site?	Site Status <sup>1</sup>	Lower Income Capacity	Moderate Income Capacity	Above Moderate Capacity	Total Capacity	Environmental Constraints
0 MARVIN DR	92284	060110132	RR-1	R-L-1	n/a	1	1.25	2	Vacant	Yes - Current	NO – Privately Owned	No	Available			1	1	No
DAVID AVE AND RUTH DR	92284	060112201	RR-1	R-L-1	n/a	1	1.59	2	Vacant	Yes - Current	NO – Privately Owned	No	Available			1	1	No
0 YUCCA MESA RD	92284	060110170	RR-1	R-L-1	n/a	1	2.07	3	Vacant	Yes - Current	NO – Privately Owned	No	Available			2	2	No
MARVIN DR AND DAVID AV	92284	060110131	RR-1	R-L-1	n/a	1	1.25	2	Vacant	Yes - Current	NO – Privately Owned	No	Available			1	1	No
0 INDIO AVE	92284	060116203	MDR	R-S-5	n/a	5	0.18	1	Vacant	Yes - Current	NO – Privately Owned	No	Available			1	1	No
6340 INDIO AVE	92284	060116204	MDR	R-S-5	n/a	5	0.18	1	Vacant	Yes - Current	NO – Privately Owned	No	Available			1	1	No
6474 DEL MONTE AVE	92284	060118313	MDR	R-S-5	n/a	5	0.20	1	Vacant	Yes - Current	NO – Privately Owned	No	Available			1	1	No
58630 PAXTON RD	92284	060118314	MDR	R-S-5	n/a	5	0.20	1	Vacant	Yes - Current	NO – Privately Owned	No	Available			1	1	No
0 PAXTON DR	92284	060118330	MDR	R-S-5	n/a	5	0.20	1	Vacant	Yes - Current	NO – Privately Owned	No	Available			1	1	No
0 CAMARILLA AVE	92284	060118316	MDR	R-S-5	n/a	5	0.20	1	Vacant	Yes - Current	NO – Privately Owned	No	Available			1	1	No
0 PAXTON OH	92284	060117218	MDR	R-S-5	n/a	5	0.18	1	Vacant	Yes - Current	NO – Privately Owned	No	Available			1	1	No
0 INDIO AVE	92284	060116303	MDR	R-S-5	n/a	5	0.36	2	Vacant	Yes - Current	NO – Privately Owned	No	Available			1	1	No
0 HERMOSA AVE	92284	060116221	MDR	R-S-5	n/a	5	0.18	1	Vacant	Yes - Current	NO – Privately Owned	No	Available			1	1	No
58766 PAXTON RD	92284	060117219	MDR	R-S-5	n/a	5	0.19	1	Vacant	Yes - Current	NO – Privately Owned	No	Available			1	1	No
58754 29 PALMS HWY	92284	060117220	MDR	R-S-5	n/a	5	0.19	1	Vacant	Yes - Current	NO – Privately Owned	No	Available			1	1	No
0 MARVIN DR	92284	060110130	RR-1	R-L-1	n/a	1	1.25	2	Vacant	Yes - Current	NO – Privately Owned	No	Available			1	1	No
0 29 PALMS HWY	92284	060118214	MDR	R-S-5	n/a	5	0.17	1	Vacant	Yes - Current	NO – Privately Owned	No	Available			1	1	No
0 PAXTON OH	92284	060118215	MDR	R-S-5	n/a	5	0.17	1	Vacant	Yes - Current	NO – Privately Owned	No	Available			1	1	No
0 PAXTON RD	92284	060118216	MDR	R-S-5	n/a	5	0.17	1	Vacant	Yes - Current	NO – Privately Owned	No	Available			1	1	No
0 PAXTON RD	92284	060118217	MDR	R-S-5	n/a	5	0.17	1	Vacant	Yes - Current	NO – Privately Owned	No	Available			1	1	No
0 RUTH DR	92284	060110217	RR-1	R-L-1	n/a	1	1.25	2	Vacant	Yes - Current	NO – Privately Owned	No	Available			1	1	No
59280 BARRON RD	92284	060110102	RR-1	R-L-1	n/a	1	3.14	4	Vacant	Yes - Current	ES – Special District-Owner	No.	Available			3	3	No
59190 BARRON AVE	92284	060110116	RR-1	R-L-1	n/a	1	2.15	3	Vacant	Yes - Current	NO – Privately Owned	No	Available			2	2	No
BARRON AVE AND RUTH D	92284	060110111	RR-1	R-L-1	n/a	1	2.13	3	Vacant	Yes - Current	NO – Privately Owned	No	Available			2.	2	No
DAVID AVE AND RUTH DR	92284	0601111105	RR-1	R-L-1	n/a	1	1.35	2	Vacant	Yes - Current	NO – Privately Owned	No	Available			1	1	No
59060 BARRON DR	92284	060111103	MDR	R-S-5	n/a	5	0.45	3	Vacant	Yes - Current	NO – Privately Owned	No	Available			2	2	No
BARRON AVE AND RUTH D	92284	060111111	RR-1	R-S-3 R-L-1	n/a	1	1.25	2	Vacant	Yes - Current	NO – Privately Owned	No	Available			1	1	No
58750 BARRON DR	92284	060115118	MDR	R-S-5		5	0.27	2	Vacant	Yes - Current	NO – Privately Owned	No	Available			1	1	
58748 BARRON DR	92284	060115118	MDR	R-S-5	n/a n/a	5	0.27	2	Vacant	Yes - Current	NO – Privately Owned	No	Available			1	1	No No
					,	Ü					,					1	1	
58738 BARRON DR  ABOVE MODERATE SUBTO	92284	060115120	MDR	R-S-5	n/a	5	0.27	2 585	Vacant	Yes - Current	NO – Privately Owned	No	Available			438	438	No
DESERT SKY DR AND VILLA	92284	058743121	MHDR	R-M-10	n/a	10	0.09	1.0	Vacant	Yes - Current	NO – Privately Owned	No	Available		1	436	1	No
7501 PALM AVE	92284	058739162	MHDR	R-M-10	n/a	10	0.09	1.0	Vacant	Yes - Current	NO – Privately Owned	No	Available		1		1	No
56335 PUEBLO TRL	92284	058708131	MHDR	R-M-10	n/a	10	0.80	8.0	Vacant	Yes - Current	NO – Privately Owned	No	Available		6		6	No
STARDUST TRL AND PALM	92284	058708131	MHDR	R-M-10	n/a	10	0.80	8.0	Vacant	Yes - Current	NO – Privately Owned	No	Available		6		6	No
STARDUST TRL AND PALM A	92284	058708130	MHDR	R-M-10 R-M-10	+	10	0.80	+	Vacant	Yes - Current Yes - Current	NO – Privately Owned	No	Available		6		6	No
	92284	058708129		1	n/a	10	0.80	8.0	1		NO – Privately Owned NO – Privately Owned	No	Available		1		1	No
7501 PALM AVE 7501 PALM AVE	92284		MHDR	R-M-10	n/a			1.0	Vacant	Yes - Current	· · · · · · · · · · · · · · · · · · ·				1		1	
CHURCH ST AND PUEBLO T	92284	058739141	MHDR	R-M-10	n/a	10	0.09	1.0	Vacant	Yes - Current	NO – Privately Owned	No	Available Available		20		20	No
		058708126	MHDR	R-M-10	n/a	10	2.51	26.0	Vacant	Yes - Current	NO – Privately Owned	No			20		20	No
7501 PALM AVE	92284	058739163	MHDR	R-M-10	n/a	10	0.09	1.0	Vacant	Yes - Current	NO – Privately Owned	No	Available		1		1	No
56690 DESERT SKY DR	92284	058743182	MHDR	R-M-10	n/a	10	0.17	2.0	Vacant	Yes - Current	NO – Privately Owned	No	Available		1		1	No
DESERT SKY DR AND VILLA	92284	058743117	MHDR	R-M-10	n/a	10	0.10	1.0	Vacant	Yes - Current	NO – Privately Owned	No	Available		1		1	No
DESERT SKY DR AND VILLA	92285	058743116	MHDR	R-M-10	n/a	10	0.09	1.0	Vacant	Yes - Current	NO – Privately Owned	No	Available		1		1	No
DESERT SKY DR AND VILLA	92286	058743115	MHDR	R-M-10	n/a	10	0.09	1.0	Vacant	Yes - Current	NO – Privately Owned	No	Available		1		1	No
DESERT SKY DR AND VILLA	92287	058743114	MHDR	R-M-10	n/a	10	0.09	1.0	Vacant	Yes - Current	NO – Privately Owned	No	Available		1		1	No
DESERT SKY DR AND VILLA	92288	058743122	MHDR	R-M-10	n/a	10	0.09	1.0	Vacant	Yes - Current	NO – Privately Owned	No	Available		1		1	No

						,	VACANT SI	TES THAT A	LLOW RESIDE	NTIAL DEVELO	PMENT							
Address/Intersection	Zip Code	APN	General Plan Land Use	Zoning	Minimum Density Allowed (units/acre)	Maximum Density Allowed (units/acre)	Parcel Size (Acres)	Maximum Units Allowed	Existing Use/Vacancy	Infrastructure	Ownership	Repeat Site?	Site Status <sup>1</sup>	Lower Income Capacity	Moderate Income Capacity	Above Moderate Capacity	Total Capacity	Environmental Constraints
7501 PALM AVE	92284	058739143	MHDR	R-M-10	n/a	10	0.10	2.0	Vacant	Yes - Current	NO – Privately Owned	No	Available		1		1	No
7501 PALM AVE	92284	058739144	MHDR	R-M-10	n/a	10	0.09	1.0	Vacant	Yes - Current	NO – Privately Owned	No	Available		1		1	No
7501 PALM AVE	92284	058739145	MHDR	R-M-10	n/a	10	0.09	1.0	Vacant	Yes - Current	NO – Privately Owned	No	Available		1		1	No
7501 PALM AVE	92284	058739146	MHDR	R-M-10	n/a	10	0.09	1.0	Vacant	Yes - Current	NO – Privately Owned	No	Available		1		1	No
7501 PALM AVE	92284	058739147	MHDR	R-M-10	n/a	10	0.09	1.0	Vacant	Yes - Current	NO – Privately Owned	No	Available		1		1	No
7501 PALM AVE	92284	058739148	MHDR	R-M-10	n/a	10	0.09	1.0	Vacant	Yes - Current	NO – Privately Owned	No	Available		1		1	No
DESERT SKY DR AND VILLA	92284	058743113	MHDR	R-M-10	n/a	10	0.09	1.0	Vacant	Yes - Current	NO – Privately Owned	No	Available		1		1	No
DESERT SKY DR AND VILLA	92284	058743112	MHDR	R-M-10	n/a	10	0.09	1.0	Vacant	Yes - Current	NO – Privately Owned	No	Available		1		1	No
DESERT SKY DR AND VILLA	92284	058743111	MHDR	R-M-10	n/a	10	0.09	1.0	Vacant	Yes - Current	NO – Privately Owned	No	Available		1		1	No
0 DESERT SKY DR	92284	058743110	MHDR	R-M-10	n/a	10	0.09	1.0	Vacant	Yes - Current	NO – Privately Owned	No	Available		1		1	No
DESERT SKY DR AND VILLA	92284	058743177	MHDR	R-M-10	n/a	10	0.14	2.0	Vacant	Yes - Current	NO – Privately Owned	No	Available		2		2	No
PALM AVE AND DESERT SK	92284	058743168	MHDR	R-M-10	n/a	10	0.16	2.0	Vacant	Yes - Current	NO – Privately Owned	No	Available		2		2	No
DESERT SKY DR AND VILL	92284	058743213	MHDR	R-M-10	n/a	10	0.09	1.0	Vacant	Yes - Current	NO – Privately Owned	No	Available		1		1	No
DESERT SKY DR AND VILLA	92284	058743214	MHDR	R-M-10	n/a	10	0.10	1.0	Vacant	Yes - Current	NO – Privately Owned	No	Available		1		1	No
DESERT SKY DR AND VILLA	92284	058743215	MHDR	R-M-10	n/a	10	0.10	1.0	Vacant	Yes - Current	NO – Privately Owned	No	Available		1		1	No
DESERT SKY DR AND VILLA	92284	058743216	MHDR	R-M-10	n/a	10	0.10	1.0	Vacant	Yes - Current	NO – Privately Owned	No	Available		1		1	No
DESERT SKY DR AND VILLA	92284	058743217	MHDR	R-M-10	n/a	10	0.10	1.0	Vacant	Yes - Current	NO – Privately Owned	No	Available		1		1	No
DESERT SKY DR AND VILL	92284	058743219	MHDR	R-M-10	n/a	10	0.10	1.0	Vacant	Yes - Current	NO – Privately Owned	No	Available		1		1	No
DESERT SKY DR AND VILL	92284	058743220	MHDR	R-M-10	n/a	10	0.10	1.0	Vacant	Yes - Current	NO – Privately Owned	No	Available		1		1	No
DESERT SKY DR AND VILLA	92284	058743123	MHDR	R-M-10	n/a	10	0.09	1.0	Vacant	Yes - Current	NO – Privately Owned	No	Available		1		1	No
7501 PALM AVE	92284	058739153	MHDR	R-M-10	n/a	10	0.09	1.0	Vacant	Yes - Current	NO – Privately Owned	No	Available		1		1	No
7501 PALM AVE	92284	058739142	MHDR	R-M-10	n/a	10	0.10	2.0	Vacant	Yes - Current	NO – Privately Owned	No	Available		1		1	No
7501 PALM AVE	92284	058739154	MHDR	R-M-10	n/a	10	0.09	1.0	Vacant	Yes - Current	NO – Privately Owned	No	Available		1		1	No
7501 PALM AVE	92284	058739155	MHDR	R-M-10	n/a	10	0.09	1.0	Vacant	Yes - Current	NO – Privately Owned	No	Available		1		1	No
7501 PALM AVE	92284	058739156	MHDR	R-M-10	n/a	10	0.10	2.0	Vacant	Yes - Current	NO – Privately Owned	No	Available		2		2.	No
7501 PALM AVE	92284	058739157	MHDR	R-M-10	n/a	10	0.09	1.0	Vacant	Yes - Current	NO – Privately Owned	No	Available		1		1	No
7501 PALM AVE	92284	058739164	MHDR	R-M-10	n/a	10	0.09	1.0	Vacant	Yes - Current	NO – Privately Owned	No	Available		1		1	No
7501 PALM AVE	92284	058739158	MHDR	R-M-10	n/a	10	0.09	1.0	Vacant	Yes - Current	NO – Privately Owned	No	Available		1		1	No
7419 PALM AVE	92284	058743169	MHDR	R-M-10	n/a	10	0.17	2.0	Vacant	Yes - Current	NO – Privately Owned	No	Available		2		2	No
DESERT SKY DR AND VILLA	92284	058743118	MHDR	R-M-10	n/a	10	0.10	1.0	Vacant	Yes - Current	NO – Privately Owned	No	Available		1		1	No
DESERT SKY DR AND VILLA	92284	058743212	MHDR	R-M-10	n/a	10	0.10	1.0	Vacant	Yes - Current	NO – Privately Owned	No	Available		1		1	No
DESERT SKY DR AND VILLA	92284	058743124	MHDR	R-M-10	n/a	10	0.10	1.0	Vacant	Yes - Current	NO – Privately Owned	No	Available		1		1	No
7501 PALM AVE	92284	058739125	MHDR	R-M-10	n/a	10	0.10	2.0	Vacant	Yes - Current	NO – Privately Owned	No	Available		2		2.	No
7501 PALM AVE	92284	058739124	MHDR	R-M-10	n/a	10	0.10	2.0	Vacant	Yes - Current	NO – Privately Owned	No	Available		2		2	No
DESERT SKY DR AND VILLA	92284	058743230	MHDR	R-M-10	n/a	10	0.10	2.0	Vacant	Yes - Current	NO – Privately Owned	No	Available		2		2	No
7501 PALM AVE	92284	058743230	MHDR	R-M-10	n/a	10	0.09	1.0	Vacant	Yes - Current	NO – Privately Owned	No	Available		1		1	No
7501 PALM AVE	92284	058739139	MHDR	R-M-10	n/a	10	0.09	2.0	Vacant	Yes - Current	NO – Privately Owned	No	Available		2		2	No
					+		1				·		Available		-		2	
VIA REAL LN AND DESERT	92284 92284	058743231 058743232	MHDR MHDR	R-M-10	n/a	10	0.10	2.0	Vacant	Yes - Current	NO – Privately Owned	No	Available Available		2 2		2	No
VIA REAL LN AND DESERT				R-M-10	n/a	10	0.10	2.0	Vacant	Yes - Current	NO – Privately Owned	No					2	No
VIA REAL LN AND DESERT	92284	058743233	MHDR	R-M-10	n/a	10	0.10	2.0	Vacant	Yes - Current	NO – Privately Owned	No	Available		2		4	No
VIA REAL LN AND DESERT	92284	058743234	MHDR	R-M-10	n/a	10	0.10	2.0	Vacant	Yes - Current	NO – Privately Owned	No	Available		1		1 2	No
VIA REAL LN AND DESERT	92284	058743235	MHDR	R-M-10	n/a	10	0.10	2.0	Vacant	Yes - Current	NO – Privately Owned	No	Available		2		2	No
VIA REAL LN AND DESERT	92284	058743210	MHDR	R-M-10	n/a	10	0.09	1.0	Vacant	Yes - Current	NO – Privately Owned	No	Available		1		1	No
VIA REAL LN AND DESERT	92284	058743209	MHDR	R-M-10	n/a	10	0.10	1.0	Vacant	Yes - Current	NO – Privately Owned	No	Available		1		1	No
VIA REAL LN AND DESERT	92284	058743208	MHDR	R-M-10	n/a	10	0.10	1.0	Vacant	Yes - Current	NO – Privately Owned	No	Available		1		1	No
VIA REAL LN AND DESERT	92284	058743207	MHDR	R-M-10	n/a	10	0.10	1.0	Vacant	Yes - Current	NO – Privately Owned	No	Available		1		1	No

						,	VACANT SI	TES THAT A	LLOW RESIDE	NTIAL DEVELO	PMENT							
Address/Intersection	Zip Code	APN	General Plan Land Use	Zoning	Minimum Density Allowed (units/acre)	Maximum Density Allowed (units/acre)	Parcel Size (Acres)	Maximum Units Allowed	Existing Use/Vacancy	Infrastructure	Ownership	Repeat Site?	Site Status <sup>1</sup>	Lower Income Capacity	Moderate Income Capacity	Above Moderate Capacity	Total Capacity	Environmental Constraints
VIA REAL LN AND DESERT	92284	058743206	MHDR	R-M-10	n/a	10	0.10	1.0	Vacant	Yes - Current	NO – Privately Owned	No	Available		1		1	No
VIA REAL LN AND DESERT	92284	058743205	MHDR	R-M-10	n/a	10	0.10	1.0	Vacant	Yes - Current	NO – Privately Owned	No	Available		1		1	No
VIA REAL LN AND DESERT	92284	058743204	MHDR	R-M-10	n/a	10	0.10	1.0	Vacant	Yes - Current	NO – Privately Owned	No	Available		1		1	No
VIA REAL LN AND DESERT	92284	058743211	MHDR	R-M-10	n/a	10	0.09	1.0	Vacant	Yes - Current	NO – Privately Owned	No	Available		1		1	No
VIA REAL LN AND DESERT	92284	058743125	MHDR	R-M-10	n/a	10	0.09	1.0	Vacant	Yes - Current	NO – Privately Owned	No	Available		1		1	No
7501 PALM AVE	92284	058739130	MHDR	R-M-10	n/a	10	0.09	1.0	Vacant	Yes - Current	NO – Privately Owned	No	Available		1		1	No
7501 PALM AVE	92284	058739126	MHDR	R-M-10	n/a	10	0.09	1.0	Vacant	Yes - Current	NO – Privately Owned	No	Available		1		1	No
7501 PALM AVE	92284	058739123	MHDR	R-M-10	n/a	10	0.09	1.0	Vacant	Yes - Current	NO – Privately Owned	No	Available		1		1	No
7501 PALM AVE	92284	058739160	MHDR	R-M-10	n/a	10	0.09	1.0	Vacant	Yes - Current	NO – Privately Owned	No	Available		1		1	No
VIA REAL LN AND DESERT	92284	058743119	MHDR	R-M-10	n/a	10	0.09	1.0	Vacant	Yes - Current	NO – Privately Owned	No	Available		1		1	No
VIA REAL LN AND DESERT	92284	058743126	MHDR	R-M-10	n/a	10	0.10	1.0	Vacant	Yes - Current	NO – Privately Owned	No	Available		1		1	No
7501 PALM AVE	92284	058739122	MHDR	R-M-10	n/a	10	0.09	1.0	Vacant	Yes - Current	NO – Privately Owned	No	Available		1		1	No
VIA REAL LN AND DESERT	92284	058743120	MHDR	R-M-10	n/a	10	0.09	1.0	Vacant	Yes - Current	NO – Privately Owned	No	Available		1		1	No
VIA REAL LN AND DESERT	92284	058743229	MHDR	R-M-10	n/a	10	0.11	2.0	Vacant	Yes - Current	NO – Privately Owned	No	Available		2		2	No
VIA REAL LN AND DESERT	92284	058743127	MHDR	R-M-10	n/a	10	0.09	1.0	Vacant	Yes - Current	NO – Privately Owned	No	Available		1		1	No
VIA REAL LN AND DESERT	92284	058743128	MHDR	R-M-10	n/a	10	0.09	1.0	Vacant	Yes - Current	NO – Privately Owned	No	Available		1		1	No
VIA REAL LN AND DESERT	92284	058743129	MHDR	R-M-10	n/a	10	0.09	1.0	Vacant	Yes - Current	NO – Privately Owned	No	Available		1		1	No
VIA REAL LN AND DESERT	92284	058743130	MHDR	R-M-10	n/a	10	0.09	1.0	Vacant	Yes - Current	NO – Privately Owned	No	Available		1		1	No
VIA REAL LN AND DESERT	92284	058743131	MHDR	R-M-10	n/a	10	0.09	1.0	Vacant	Yes - Current	NO – Privately Owned	No	Available		1		1	No
VIA REAL LN AND DESERT	92284	058743132	MHDR	R-M-10	n/a	10	0.09	1.0	Vacant	Yes - Current	NO – Privately Owned	No	Available		1		1	No
VIA REAL LN AND DESERT	92284	058743132	MHDR	R-M-10	n/a	10	0.09	1.0	Vacant	Yes - Current	NO – Privately Owned	No	Available		1		1	No
VIA REAL LN AND DESERT	92284	058743134	MHDR	R-M-10	n/a	10	0.09	1.0	Vacant	Yes - Current	NO – Privately Owned	No	Available		1		1	No
VIA REAL LN AND DESERT	92284	058743134	MHDR	R-M-10	n/a	10	0.09	1.0	Vacant	Yes - Current	NO – Privately Owned	No	Available		1		1	No
0 STARDUST	92284	058708138	MHDR	R-M-10	<b>-</b>	10	0.09	10.0	1		,	No	Available		8		0	No
VIA REAL LN AND DESERT		058743228	MHDR	+	n/a				Vacant	Yes - Current	NO – Privately Owned NO – Privately Owned		Available		Ü		0	
	92284			R-M-10	n/a	10	0.10	2.0	Vacant	Yes - Current	,	No			2		2	No
VIA REAL LN AND DESERT	92284	058743227	MHDR	R-M-10	n/a	10	0.10	2.0	Vacant	Yes - Current	NO – Privately Owned	No	Available		2		2	No
VIA REAL LN AND DESERT	92284	058743226	MHDR	R-M-10	n/a	10	0.10	2.0	Vacant	Yes - Current	NO – Privately Owned	No	Available					No
VIA REAL LN AND DESERT	92284	058743225	MHDR	R-M-10	n/a	10	0.10	2.0	Vacant	Yes - Current	NO – Privately Owned	No	Available		2		2	No
VIA REAL LN AND DESERT	92284	058743224	MHDR	R-M-10	n/a	10	0.10	2.0	Vacant	Yes - Current	NO – Privately Owned	No	Available		2		2	No
VIA REAL LN AND DESERT	92284	058743223	MHDR	R-M-10	n/a	10	0.10	2.0	Vacant	Yes - Current	NO – Privately Owned	No	Available		2		2	No
VIA REAL LN AND DESERT	92284	058743222	MHDR	R-M-10	n/a	10	0.09	1.0	Vacant	Yes - Current	NO – Privately Owned	No	Available		1		1	No
VIA REAL LN AND DESERT	92284	058743136	MHDR	R-M-10	n/a	10	0.09	1.0	Vacant	Yes - Current	NO – Privately Owned	No	Available		1		1	No
VIA REAL LN AND DESERT	92284	058743137	MHDR	R-M-10	n/a	10	0.09	1.0	Vacant	Yes - Current	NO – Privately Owned	No	Available		1		1	No
7426 CHEMEHUEVI WAY	92284	058607301	MHDR	R-M-10	n/a	10	0.21	3.0	Vacant	Yes - Current	NO – Privately Owned	No	Available		3		3	No
0 CHEMEHUEVI WAY	92284	058607213	MHDR	R-M-10	n/a	10	0.22	3.0	Vacant	Yes - Current	NO – Privately Owned	No	Available		2		2	No
0 KATJE WAY	92284	058607203	MHDR	R-M-10	n/a	10	0.22	3.0	Vacant	Yes - Current	NO – Privately Owned	No	Available		3		3	No
0 CHEMEHUEVI WAY	92284	058607212	MHDR	R-M-10	n/a	10	0.22	3.0	Vacant	Yes - Current	NO – Privately Owned	No	Available		2		2	No
0 KATJE WAY	92284	058607215	MHDR	R-M-10	n/a	10	0.43	5.0	Vacant	Yes - Current	NO – Privately Owned	No	Available		4		4	No
0 SANTA FE TRL	92284	058613113	OTCR	OTC/R	n/a	24	0.35	9.0	Vacant	Yes - Current	NO – Privately Owned	No	Available		7		7	No
7455 LA HONDA	92284	058607312	MHDR	R-M-10	n/a	10	0.22	3.0	Vacant	Yes - Current	NO – Privately Owned	No	Available		2		2	No
7460 CHEMEHUEVI WAY	92284	058607304	MHDR	R-M-10	n/a	10	0.22	3.0	Vacant	Yes - Current	NO – Privately Owned	No	Available		2		2	No
0 LA HONDA WAY	92284	058607311	MHDR	R-M-10	n/a	10	0.22	3.0	Vacant	Yes - Current	NO – Privately Owned	No	Available		2		2	No
7470 CHEMEHUEVI WAY	92284	058607305	MHDR	R-M-10	n/a	10	0.22	3.0	Vacant	Yes - Current	NO – Privately Owned	No	Available		2		2	No
55540 PUEBLO TRL	92284	058613112	MDR	C-MU	n/a	40	0.37	15.0	Vacant	Yes - Current	NO – Privately Owned	No	Available		12		12	No
0 PUEBLO TRL	92284	058613109	MDR	C-MU	n/a	40	0.24	10.0	Vacant	Yes - Current	NO – Privately Owned	No	Available		8		8	No
55975 TWENTYNINE PALMS	92284	058631204	OTMU	OTMU	n/a	40	0.15	7.0	Vacant	Yes - Current	NO – Privately Owned	No	Available		5		5	No

		_					VACAINT SI	IES INALA	LLOW KESIDE	NTIAL DEVELO	PIVIEINI							-
Address/Intersection	Zip Code	APN	General Plan Land Use	Zoning	Minimum Density Allowed (units/acre)	Maximum Density Allowed (units/acre)	Parcel Size (Acres)	Maximum Units Allowed	Existing Use/Vacancy	Infrastructure	Ownership	Repeat Site?	Site Status <sup>1</sup>	Lower Income Capacity	Moderate Income Capacity	Above Moderate Capacity	Total Capacity	Environmental Constraints
55944 SANTA FE TRL	92284	058630204	OTCR	OTC/R	n/a	24	0.21	6.0	Vacant	Yes - Current	NO – Privately Owned	No	Available		4		4	No
0 AIRLANE DRIVE	92284	058607214	MHDR	R-M-10	n/a	10	0.21	3.0	Vacant	Yes - Current	NO – Privately Owned	No	Available		2		2	No
PALO ALTO AVE AND YUCC	92284	059528202	MHDR	R-M-10	n/a	10	0.50	6.0	Vacant	Yes - Current	NO – Privately Owned	No	Available		4		4	No
0 YUCCA TRL	92284	059518202	MHDR	R-M-10	n/a	10	0.41	5.0	Vacant	Yes - Current	ES – Other Publicly-Owne	No	Available		4		4	No
7257 PALO ALTO AVE	92284	059528205	MHDR	R-M-10	n/a	10	0.50	6.0	Vacant	Yes - Current	NO – Privately Owned	No	Available		4		4	No
0 YUCCA TRL	92284	059518209	MHDR	R-M-10	n/a	10	0.41	5.0	Vacant	Yes - Current	NO – Privately Owned	No	Available		4		4	No
PALO ALTO AVE AND YUCO	92284	059528253	MHDR	R-M-10	n/a	10	0.06	1.0	Vacant	Yes - Current	NO – Privately Owned	No	Available		1		1	No
0 PALO ALTO AVE	92284	059528203	MHDR	R-M-10	n/a	10	0.50	6.0	Vacant	Yes - Current	NO – Privately Owned	No	Available		4		4	No
57367 LUPINE DR	92284	059518213	MHDR	R-M-10	n/a	10	0.41	5.0	Vacant	Yes - Current	NO – Privately Owned	No	Available		4		4	No
57353 LUPINE DR	92284	059518212	MHDR	R-M-10	n/a	10	0.27	3.0	Vacant	Yes - Current	NO – Privately Owned	No	Available		2		2	No
0 LUPINE DR	92284	059518211	MHDR	R-M-10	n/a	10	0.23	3.0	Vacant	Yes - Current	NO – Privately Owned	No	Available		2		2	No
PALO ALTO AVE AND YUCC	92284	059528206	MHDR	R-M-10	n/a	10	0.50	6.0	Vacant	Yes - Current	NO – Privately Owned	No	Available		4		4	No
7120 PALO ALTO AVE	92284	059528212	MHDR	R-M-10	n/a	10	0.67	7.0	Vacant	Yes - Current	NO – Privately Owned	No	Available		5		5	No
0 WARREN VISTA AVE	92284	060160101	MU-TC	C-MU	n/a	40	0.34	14.0	Vacant	Yes - Current	NO – Privately Owned	No	Available		11		11	No
0 WARREN VISTA AVE	92284	060160102	MU-TC	C-MU	n/a	40	0.34	14.0	Vacant	Yes - Current	NO – Privately Owned	No	Available		12		12	No
0 WARREN VISTA AVE	92284	060160103	MU-TC	C-MU	n/a	40	0.34	14.0	Vacant	Yes - Current	NO – Privately Owned	No	Available		11		11	No
0 WARREN VISTA AVE	92284	060160105	MU-TC	C-MU	n/a	40	0.33	14.0	Vacant	Yes - Current	NO – Privately Owned	No	Available		11		11	No
0 WARREN VISTA AVE	92284	060160106	MU-TC	C-MU	n/a	40	0.37	15.0	Vacant	Yes - Current	NO – Privately Owned	No	Available		12		12	No
0 WARREN VISTA AVE	92284	060160119	MU-TC	C-MU	n/a	40	0.34	14.0	Vacant	Yes - Current	NO – Privately Owned	No	Available		11		11	No
0 WARREN VISTA AVE	92284	060160113	MU-TC	C-MU	n/a	40	0.32	13.0	Vacant	Yes - Current	NO – Privately Owned	No	Available		11		11	No
0 WARREN VISTA AVE	92284	060160112	MU-TC	C-MU	n/a	40	0.35	15.0	Vacant	Yes - Current	NO – Privately Owned	No	Available		12		12	No
MODERATE SUBTOTAL								417			, and y a manual				343		343	
0 ANTELOPE TRL	92284	059508105	С	C-MU	n/a	40	1.10	44.0	Vacant	Yes - Current	NO – Privately Owned	No	Available	17			17	Fire hazards
0 ANTELOPE TRL	92284	059508107	С	C-MU	n/a	40	0.76	31.0	Vacant	Yes - Current	NO – Privately Owned	No	Available	12			12	Fire hazards, floodir
SAGE AVE AND TWENTYNI	92284	059511103	С	C-MU	n/a	40	0.60	24.0	Vacant	Yes - Current	NO – Privately Owned	No	Available	10			10	Fire hazards
0 TWENTYNINE PALMS HW	92284	059511113	С	C-MU	n/a	40	0.80	33.0	Vacant	Yes - Current	NO – Privately Owned	No	Available	13			13	Fire hazards
RABBIT TRL AND GRAND A	92284	059511114	С	C-MU	n/a	40	1.83	74.0	Vacant	Yes - Current	NO – Privately Owned	No	Available	30			30	Fire hazards
56781 ANTELOPE TRL	92284	059511126	С	C-MU	n/a	40	0.55	22.0	Vacant	Yes - Current	NO – Privately Owned	No	Available	9			9	Fire hazards, flooding
0 ANTELOPE TR	92284	059511130	С	C-MU	n/a	40	0.68	28.0	Vacant	Yes - Current	NO – Privately Owned	No	Available	11			11	Fire hazards, flooding
0 HILTON AVE	92284	060101104	MU-TC	C-MU	n/a	40	3.95	158.0	Vacant	Yes - Current	NO – Privately Owned	No	Available	12			12	Flooding
YUCCA TRL AND WARREN V	92284	060101105	MU-TC	C-MU	n/a	40	5.01	201.0	Vacant	Yes - Current	NO – Privately Owned	No	Available	23			23	Flooding
0 29 PALMS HWY	92284	060101114	MU-TC	C-MU	n/a	40	1.12	45.0	Vacant	Yes - Current	NO – Privately Owned	No	Available	18			18	No
0 TWENTYNINE PALMS HW	92284	060101115	MU-TC	C-MU	n/a	40	5.54	222.0	Vacant	Yes - Current	NO – Privately Owned	No	Available	89			89	No
0 BALSA AVE	92284	060141603	MU-TC	C-MU	n/a	40	0.85	34.0	Vacant	Yes - Current	NO – Privately Owned	No	Available	14	1		14	No
0 ANTELOPE TRL	92284	059508102	С	C-MU	n/a	40	0.55	22.0	Vacant	Yes - Current	NO – Privately Owned	No	Available	9			9	Fire hazards, flooding
0 BALSA AVE	92284	060141604	MU-TC	C-MU	n/a	40	1.46	59.0	Vacant	Yes - Current	NO – Privately Owned	No	Available	24			24	No
0 TWENTYNINE PALMS HW	92284	060101126	MU-TC	C-MU	n/a	40	2.32	93.0	Vacant	Yes - Current	NO – Privately Owned	No	Available	37	1		37	No
7345 INCA TRL	92284	058608108	OTIC	OTI/C	n/a	30	0.87	27.0	Vacant	Yes - Current	NO – Privately Owned	No	Available	9	1		9	Fire hazards, floodin
WAMEGO TRL AND YUCCA	92284	058632112	OTMU	OTMU	n/a	40	0.67	27.0	Vacant	Yes - Current	YES – Town-Owned	No	Available	21	1		21	Fire hazards
LOWER SUBTOTAL								1144						356			356	
TOTAL								2146				1		356	343	438	1137	

Note 1: Available means the site has not been entitled for development









3 MacArthur Place, Suite 1100 Santa Ana, California 92707 t: 714.966.9220

www.placeworks.com

# Please Start Here, Instructions in Cell A2, Table in A3:B15

**Form Fields** 

Site Inventory Forms must be submitted to HCD for a housing element or amendment adopted on or after January 1, 2021. The following form is to be used for satisfying this requirement. To submit the form, complete the Excel spreadsheet and submit to HCD at sitesinventory@hcd.ca.gov. Please send the Excel workbook, not a scanned or PDF copy of the tables.

. ,		
General Information		
Jurisidiction Name	Yucca Valley	
Housing Element Cycle	6th	
Contact Information		
First Name	Shane	
Last Name	Stueckle	
Title	Deputy Town Mana	ger
Email	sstueckle@yucca-v	alley.org
Phone	760-369-1265	
Mailing Address		
Street Address	58928 Bus Center	
Circle / (daress	<u>Dr</u>	
City	Yucca Valley	
Zip Code	92284	

Table A: Housing Element Sites Inventory, Table Starts in Cell A2

Table A: Housing		Site Sites Invo		Assessor Par		General Plan	Zoning	Minimum Density	Max Density	Parcal Size (Acres) Existing	la for a tour a tour	Bublish Owned	Cita Ctatua	Identified in Last/Last	Lower Income	Moderate	Above Moderate	P Total Compain	Optional	Optional	Optional
Jurisdiction Name Yucca Valley	Addres  0 CAMARIL	s/Intersection	Code			ed Sites Designation (Current)	Designation (Current)	Allowed (units/acre)	Allowed (units/acre	Parcel Size (Acres) Use/Vacancy  0.60743 Vacant	Infrastructure Yes - Current	Publicly-Owned  NO – Privately Owned	Site Status  Available	Two Planning Cycle(s)	Capacity	Income Capaci	ity Income Capacity	y Total Capacity	Information1	Information2	Information3
Yucca Valley Yucca Valley		ID HERMOSA AVE		284 05880	04140	LC RR-0	OR R-S-5 Senio	or n/a	1	5 49.812807 Vacant 2 1.421297 Vacant	Yes - Current	NO – Privately Owned NO – Privately Owned NO – Privately Owned	Available Available Available	No No			20	0 200			
Yucca Valley Yucca Valley	0 ELK TRL 7788 SHAW		92		18112	LC	DR R-S- DR R-S-	5 n/a	1	5 0.348983 Vacant 5 0.381648 Vacant	Yes - Current	NO – Privately Owned NO – Privately Owned	Available Available	No No				1 1 1 1			
Yucca Valley Yucca Valley		VISTA AVE JNIT A & UNIT B	TF 92	284 05872 284 05863	37205	RR LE	OR R-S-	5 n/a		1 1.242323 Vacant 5 0.78316 Vacant	Yes - Current	NO – Privately Owned NO – Privately Owned	Available Available	No No				1 1 3 3			
Yucca Valley Yucca Valley Yucca Valley	0 FOX TRL 0 MOUNTA 0 LUCERNE	IN VIEW TR	92	284 05863 284 05862 284 05872	24103	RR RR		1 n/a		5 0.327134 Vacant 1 1.241349 Vacant 1 1.23633 Vacant	Yes - Current	NO – Privately Owned NO – Privately Owned NO – Privately Owned	Available Available Available	No No				1 1 1 1			
Yucca Valley Yucca Valley	0 LUCERNE		92		27404	RR RR	-1 R-L-	1 n/a		1 1.228427 Vacant 1 1.004796 Vacant	Yes - Current	NO – Privately Owned NO – Privately Owned	Available Available Available	No No				1 1 1 1 1 1 1 1 1 1 1 1 1 1 1 1 1 1 1			
Yucca Valley Yucca Valley	0 ELK TRL 0 SHAWNE		_	284 05863	37308	LC	OR R-S-	5 n/a		5 0.610532 Vacant 5 0.302172 Vacant	Yes - Current	NO – Privately Owned NO – Privately Owned	Available Available	No No				3 3 1 1			
Yucca Valley Yucca Valley	0 ACOMA 1 7607 KICKA	POO TR	92 92	284 05861	17118	LC MC	11 111	8 n/a		5 0.232276 Vacant 8 1.103064 Vacant	Yes - Current	NO – Privately Owned NO – Privately Owned	Available Available	No No				1 1 7 7			
Yucca Valley Yucca Valley	0 YUCCA TE	RL		285 05872	28311	MC MC	OR R-M-	8 n/a	1	8 0.620929 Vacant 8 0.331494 Vacant	Yes - Current	NO – Privately Owned NO – Privately Owned	Available Available	No No				4 4 2 2			
Yucca Valley Yucca Valley Yucca Valley	55685 NAV		92	284 05861 284 05861 284 05862	19405	LL LC	OR R-S- OR R-S- OR R-S-	5 n/a	1	5 0.308309 Vacant 5 0.465293 Vacant 5 0.348943 Vacant	Yes - Current	NO – Privately Owned NO – Privately Owned NO – Privately Owned	Available Available Available	No No				1 1 2 2 1 1			
Yucca Valley Yucca Valley	0 MT VIEW 7484 ACON	TRL		284 05860	06130	RR LI		1 n/a		1 5.01166 Vacant 5 0.236683 Vacant	Yes - Current	NO – Privately Owned NO – Privately Owned NO – Privately Owned	Available Available Available	No No				4 4			
Yucca Valley Yucca Valley	0 ONAGA T		92		37702	LC RR	OR R-S-	5 n/a		5 0.455945 Vacant 1 1.228391 Vacant	Yes - Current	NO – Privately Owned NO – Privately Owned	Available Available	No No				2 2 1 1			
Yucca Valley Yucca Valley	7769 SHAW JEMEZ TRL	/ANEE TRL AND NAVAJO TRI	92 L 92	284 05861 284 05861		LC RR	OR R-S- -1 R-L-		1	0.372565 Vacant 1 1.257433 Vacant		NO – Privately Owned NO – Privately Owned	Available Available	No No				1 1 2 2			
Yucca Valley Yucca Valley	7329 JOSH 7331 JOSH	JA LN	92 92	284 05871	11305	RR MHE	OR R-S-	2 n/a	1	1 1.117449 Vacant 2 0.650127 Vacant	Yes - Current	NO – Privately Owned NO – Privately Owned	Available Available	No No				1 1 2 2			
Yucca Valley Yucca Valley	0 JOSHUA	/IEW DR	92 92	277 05872	28410	RR-0	-1 R-L-	1 n/a	1	2 0.595527 Vacant 1 1.004992 Vacant	Yes - Current	NO – Privately Owned NO – Privately Owned	Available Available	No No				1 1 2 2			
Yucca Valley Yucca Valley Yucca Valley	0 WARREN 0 ELK TR	ID MOUNTAIN VI	92	284 05872 284 05862 284 05862	25306	RR LC RR	OR R-S-	5 n/a		1 2.488968 Vacant 5 0.387118 Vacant 1 1.256028 Vacant	Yes - Current	NO – Privately Owned NO – Privately Owned YES – Special District-Own	Available Available	No No				1 1 1			
Yucca Valley Yucca Valley	7349 JOSH		92		L1304	MHE RR	OR R-S-	2 n/a		2 0.800917 Vacant 1 1.005006 Vacant	Yes - Current	NO – Privately Owned NO – Privately Owned	Available Available Available	No No				2 2			
Yucca Valley Yucca Valley		REN VISTA AVE		284 05872	27214	RR RR		1 n/a		1 1.240552 Vacant 1 1.456027 Vacant	Yes - Current	NO – Privately Owned NO – Privately Owned	Available Available	No No				2 2 2			
Yucca Valley Yucca Valley	56139 PAPA 7445 APAC	AGO TRL	92		06309		OR R-S-	5 n/a		5 0.283811 Vacant 5 0.327365 Vacant	Yes - Current	NO – Privately Owned NO – Privately Owned	Available Available	No No				1 1 1 1			
Yucca Valley Yucca Valley		L AND PUEBLO TI	RI 92	284 05862 284 05862	29306	LC LC	DR R-S- DR R-S-	5 n/a	a .	5 0.327129 Vacant 5 0.327128 Vacant	Yes - Current	NO – Privately Owned NO – Privately Owned	Available Available	No No				1 1 1 1			
Yucca Valley Yucca Valley	7566 KICKA	NIT A & UNIT B T POO TR	92	284 05863 284 05861	17120	LI MI	71 11 11	8 n/a		5 0.654272 Vacant 8 1.254275 Vacant	Yes - Current	NO – Privately Owned NO – Privately Owned	Available Available	No No				3 8 8			
Yucca Valley Yucca Valley	0 ELK TRL 7493 APAC		92	284 05863 284 05862	29401		OR R-S-	5 n/a	1	5 1.062018 Vacant 5 0.324189 Vacant	Yes - Current	NO – Privately Owned NO – Privately Owned	Available Available	No No				4 4 1 1			
Yucca Valley Yucca Valley Yucca Valley	0 DEER TRL		92	284 05861 284 05863 284 05863	36310	RR-0	0.5 R-S- OR R-S- OR R-S-	5 n/a		2 0.570224 Vacant 5 0.881066 Vacant 5 0.326606 Vacant	Yes - Current	NO – Privately Owned NO – Privately Owned NO – Privately Owned	Available Available Available	No No				1 1 4 4 1 1 1 1 1 1 1 1 1 1 1 1 1 1 1 1			
Yucca Valley Yucca Valley	7543 ELK T	R		284 05863	36304		OR R-S- OR R-S-	5 n/a		5 0.326006 Vacant 5 0.654268 Vacant 5 0.327128 Vacant	Yes - Current	NO – Privately Owned NO – Privately Owned NO – Privately Owned	Available Available Available	No No				3 3			
Yucca Valley Yucca Valley	PAXTON RI	O AND OLD MILL F YAY AND WARREI	RI 92		L7402	RR-0	).5 R-L-2.	5 n/a	2.	5 0.943953 Vacant 1 0.644611 Vacant	Yes - Current	NO – Privately Owned NO – Privately Owned	Available Available	No No				2 2			
Yucca Valley Yucca Valley		NYSLOPE DR	92	284 05952 284 05953	26205	LC RR-0	OR R-S-	5 n/a		5 0.298172 Vacant 1 0.547625 Vacant	Yes - Current	NO – Privately Owned NO – Privately Owned	Available Available	No No				1 1 1 1			
Yucca Valley Yucca Valley	0 SIERRA W 0 PALISADE		92 92			RR-0		· ·		1 1.221139 Vacant 8 0.439166 Vacant		NO – Privately Owned NO – Privately Owned	Available Available	No No				1 1 3 3			
Yucca Valley Yucca Valley	0 PALISADE	DR	92	284 06015 284 06015	50106	ME ME	DR R-M-	8 n/a	a .	8 0.41322 Vacant 8 0.41322 Vacant	Yes - Current	NO – Privately Owned NO – Privately Owned	Available Available	No No				3 3			
Yucca Valley Yucca Valley	0 PALISADE		92	284 06015 284 06015	50105	RR-0	OR R-M-	8 n/a	a a	2 0.826154 Vacant 8 0.411253 Vacant	Yes - Current	NO – Privately Owned NO – Privately Owned	Available Available	No No				1 1 4 4			
Yucca Valley Yucca Valley	LENNOX A	REN VISTA AVE	O 92	284 06015 284 06015	50201	ME		8 n/a	a	5 0.177384 Vacant 8 0.56103 Vacant	Yes - Current	NO – Privately Owned NO – Privately Owned	Available Available	No No				1 1 4 4			
Yucca Valley Yucca Valley Yucca Valley	LENNOX A	REN VISTA AVE /E AND PALISADE / DR AND AIRWA\	92	284 06015 284 06015 284 06010	50104	RR-0		2 n/a		5 0.195121 Vacant 2 0.638557 Vacant 1 40.562617 Vacant	Yes - Current	NO – Privately Owned NO – Privately Owned NO – Privately Owned	Available Available Available	No No			3	1 1 2 32			
Yucca Valley Yucca Valley	0 WARREN		92	284 06015 284 06015	56104	LE	OR R-S-	5 n/a		5 0.404147 Vacant 8 0.623314 Vacant	Yes - Current	NO – Privately Owned NO – Privately Owned	Available Available	No No			3.	2 2 2			
Yucca Valley Yucca Valley	6839 PALIS	ADE WAY	92	284 06015 284 06015	51101	RR-0		2 n/a	1	2 0.55053 Vacant 5 0.50568 Vacant	Yes - Current	NO – Privately Owned NO – Privately Owned	Available Available	No No				1 1 2 2			
Yucca Valley Yucca Valley	AVALON AV 0 PALISADE	/E AND PALISADE DR	92	284 06015 284 06015	51213	ME ME				8 0.433336 Vacant 8 0.424304 Vacant		NO – Privately Owned NO – Privately Owned	Available Available	No No				3 3			
Yucca Valley Yucca Valley	0 SUNNYSL		92	284 06015	50207	ME ME	OR R-M-	8 n/a	3	8 0.451908 Vacant 8 0.52829 Vacant	Yes - Current	NO – Privately Owned NO – Privately Owned	Available Available	No No				3 3 4			
Yucca Valley Yucca Valley	0 SUNNYSL	GH LN	92		6134	MC LC	OR R-S-	5 n/a	a .	8 0.606038 Vacant 5 0.178213 Vacant	Yes - Current	NO – Privately Owned NO – Privately Owned	Available Available	No No				4 4 1 1			
Yucca Valley Yucca Valley	0 LINDBERG 0 LINDBERG 0 PALISADE	GH LN	92	284 06015 284 06015 284 06015	6136	LL LC	OR R-S- OR R-S- OR R-M-	5 n/a	1	5 0.178235 Vacant 5 0.178257 Vacant 8 0.437142 Vacant	Yes - Current	NO – Privately Owned NO – Privately Owned NO – Privately Owned	Available Available Available	No No				1 1 1			
Yucca Valley Yucca Valley Yucca Valley	0 LINDBERG	GH LN		284 06015	6137	LC RR-0	OR R-S-	5 n/a		5 0.437142 Vacant 5 0.178279 Vacant 2 0.702689 Vacant	Yes - Current	NO – Privately Owned NO – Privately Owned NO – Privately Owned	Available Available Available	No No				1 1 1 1			
Yucca Valley Yucca Valley	0 LINDBERG 0 PALISADE	GH LN	92	284 06015 284 06015	56138	LC ME	OR R-S-	5 n/a		5 0.178302 Vacant 8 0.433882 Vacant	Yes - Current	NO – Privately Owned NO – Privately Owned NO – Privately Owned	Available Available Available	No No				1 1 3			
Yucca Valley Yucca Valley	O LINDBERG	GH LN	_	284 06015	6139	LC	OR R-S-	5 n/a		5 0.178324 Vacant 5 0.178346 Vacant	Yes - Current	NO – Privately Owned NO – Privately Owned	Available Available	No No				1 1 1 1			
Yucca Valley Yucca Valley	0 LINDBERG		TE 92	284 06015 284 06015	6160 66141		OR R-S- OR R-S-	5 n/a		5 0.179034 Vacant 5 0.178368 Vacant	Yes - Current Yes - Current	NO – Privately Owned NO – Privately Owned	Available Available	No No				1 1 1 1			
Yucca Valley Yucca Valley	0 LINDBERG	DR		284 06015 284 06015	51105	LC MC		8 n/a	a .	5 0.179033 Vacant 8 0.433882 Vacant	Yes - Current	NO – Privately Owned NO – Privately Owned	Available Available	No No				1 1 3 3			
Yucca Valley Yucca Valley	0 LINDBERG	GH LN	92		56122		OR R-S- OR R-S-	5 n/a	1	5 0.17839 Vacant 5 0.179032 Vacant 2 0.662403 Vacant	Yes - Current	NO – Privately Owned NO – Privately Owned	Available Available	No No				1 1 1			
Yucca Valley Yucca Valley Yucca Valley	0 MARVIN	AVE AND PALISAI DR AND RUTH DR	92	284 06015 284 06011 284 06011	10132	RR-0 RR	-1 R-L-	n/a		2 0.662402 Vacant 1 1.252479 Vacant 1 1.587575 Vacant	Yes - Current	NO – Privately Owned NO – Privately Owned NO – Privately Owned	Available Available Available	No No				1 1 1			
Yucca Valley Yucca Valley	0 YUCCA M		92	284 06011	10170	RR RR	-1 R-L-	1 n/a	1	1	Yes - Current	NO – Privately Owned NO – Privately Owned NO – Privately Owned	Available Available	No No				2 2 1			
Yucca Valley Yucca Valley	0 INDIO AV	E		284 06011	16203	ME ME		5 n/a		5 0.178937 Vacant 5 0.17894 Vacant	Yes - Current	NO – Privately Owned NO – Privately Owned NO – Privately Owned	Available Available Available	No No				1 1 1 1 1 1 1 1 1 1 1 1 1 1 1 1 1 1 1			
Yucca Valley Yucca Valley	6474 DEL N 58630 PAX	ONTE AVE	92 92	284 06011 284 06011	18313 18314	ME	OR R-S- OR R-S-	5 n/a 5 n/a	a	5 0.19763 Vacant 5 0.199619 Vacant	Yes - Current Yes - Current	NO – Privately Owned NO – Privately Owned	Available Available	No No				1 1 1 1			
Yucca Valley Yucca Valley	0 PAXTON 0 CAMARIL	LA AVE	92	284 06011 284 06011	18316	ME ME	OR R-S-	5 n/a	1	5 0.199621 Vacant 5 0.197638 Vacant	Yes - Current	NO – Privately Owned NO – Privately Owned	Available Available	No No				1 1 1 1			
Yucca Valley Yucca Valley	0 PAXTON 0 INDIO AV	E	92		16303	MI MI	OR R-S-	5 n/a	1	5 0.184401 Vacant 5 0.357769 Vacant	Yes - Current	NO – Privately Owned NO – Privately Owned	Available Available	No No				1 1 1			
Yucca Valley Yucca Valley	0 HERMOS 58766 PAX	ΓON RD	92		17219	ME ME	OR R-S-	5 n/a	1	5 0.178947 Vacant 5 0.186374 Vacant	Yes - Current	NO – Privately Owned NO – Privately Owned	Available Available	No No				1 1 1			
Yucca Valley Yucca Valley Yucca Valley	58754 29 P 0 MARVIN 0 29 PALMS	DR	92	284 06011 284 06011 284 06011	L0130	RR ME	-1 R-L-	n/a		5 0.186376 Vacant 1 1.252421 Vacant 5 0.170097 Vacant	Yes - Current	NO – Privately Owned NO – Privately Owned NO – Privately Owned	Available Available Available	No No				1 1 1			
Yucca Valley Yucca Valley	0 PAXTON	ОН	92	284 06011 284 06011 284 06011	18215	ME ME	OR R-S-	5 n/a		5 0.170097 Vacant 5 0.172069 Vacant 5 0.172072 Vacant	Yes - Current	NO – Privately Owned NO – Privately Owned NO – Privately Owned	Available Available Available	No No				1 1			
Yucca Valley Yucca Valley	0 PAXTON 0 RUTH DR	RD	92	284 06011	18217	ME RR	OR R-S-	5 n/a		5 0.170106 Vacant 1 1.253304 Vacant	Yes - Current	NO – Privately Owned NO – Privately Owned	Available Available Available	No No				1 1 1 1			
Yucca Valley Yucca Valley	59280 BAR 59190 BAR	RON RD		284 06011	L0148	RR RR	-1 R-L-	1 n/a		1 3.136783 Vacant 1 2.148689 Vacant	Yes - Current	YES – Special District-Own NO – Privately Owned		No No				3 3 2 2			
Yucca Valley Yucca Valley	DAVID AVE	/E AND RUTH DR AND RUTH DR	92	284 06011 284 06011	11105	RR RR	-1 R-L-	1 n/a		1 2.10954 Vacant 1 1.350139 Vacant	Yes - Current	NO – Privately Owned NO – Privately Owned	Available Available	No No				2 2 1 1			
Yucca Valley	59060 BAR	RON DR	92	284 06011	11111	ME	OR R-S-	5 n/a	a l	5 0.448246 Vacant	Yes - Current	NO – Privately Owned	Available	No				2 2	!		

,		Code	Number	ed Sites Designation (Current)	Designation (Current)	Minimum Density Allowed (units/acre)	Max Density Allowed (units/acre)	Parcel Size (Acres) Existing Use/Vacancy	Infrastructure	Publicly-Owned	Site Status	Identified in Last/Last Two Planning Cycle(s)	Lower Income Capacity	Moderate Income Capacit	Above Moderate Income Capacity		Optional Information1	Optional Information2	Optional Information3
,	ARRON AVE AND RUTH DR 3750 BARRON DR 3748 BARRON DR	92284 92284 92284	060110110 060115118 060115119	RR-1 MDR MDR	R-L-1 R R-S-5 R R-S-5	n/a	1 5	0.270223 Vacant	Yes - Current	NO – Privately Owned NO – Privately Owned NO – Privately Owned	Available Available Available	No No			1 1	1 1			
Yucca Valley 58	3738 BARRON DR ESERT SKY DR AND VILLAGE	92284 92284	060113119 060115120 058743121	MDR MHDR		n/a	5 10	0.270186 Vacant	Yes - Current	NO – Privately Owned NO – Privately Owned NO – Privately Owned	Available Available Available	No No			1	1			
Yucca Valley 750	501 PALM AVE 5335 PUEBLO TRL	92284 92284	058739162 058708131	MHDR MHDR	R R-M-10 R R-M-10	n/a	10 10	0.094696 Vacant	Yes - Current	NO – Privately Owned NO – Privately Owned	Available Available	No No			1	1 6			
· · · · · · · · · · · · · · · · · · ·	TARDUST TRL AND PALM AV TARDUST TRL AND PALM AV	92284 92284	058708130 058708129	MHDR MHDR	R R-M-10 R R-M-10	, , ,	10 10		Yes - Current Yes - Current	NO – Privately Owned NO – Privately Owned	Available Available	No No			6	6			
Yucca Valley 750	501 PALM AVE 501 PALM AVE	92284 92284	058739140 058739141	MHDR MHDR	R R-M-10 R R-M-10	n/a	10 10			NO – Privately Owned NO – Privately Owned	Available Available	No No			1	1			
Yucca Valley 750	HURCH ST AND PUEBLO TRL 501 PALM AVE	92284 92284	058708126 058739163	MHDR MHDR	R R-M-10 R R-M-10	n/a	10	0.094697 Vacant	Yes - Current	NO – Privately Owned NO – Privately Owned	Available Available	No		2	20	20			
Yucca Valley DE	6690 DESERT SKY DR ESERT SKY DR AND VILLAGE	92284 92284		MHDR MHDR	R R-M-10 R R-M-10	n/a	10 10	0.097593 Vacant	Yes - Current	NO – Privately Owned NO – Privately Owned	Available Available	No No			1	1 1			
Yucca Valley DE	ESERT SKY DR AND VILLAGE ESERT SKY DR AND VILLAGE ESERT SKY DR AND VILLAGE	92285 92286 92287	058743116 058743115 058743114	MHDR MHDR MHDR	R R-M-10 R R-M-10 R R-M-10	n/a	10		Yes - Current Yes - Current Yes - Current	NO – Privately Owned NO – Privately Owned NO – Privately Owned	Available Available Available	No			1	1 1			
Yucca Valley DE	ESERT SKY DR AND VILLAGE 501 PALM AVE	92288 92284	058743114 058743122 058739143	MHDR MHDR	R R-M-10 R R-M-10	n/a	10	0.093333 Vacant	Yes - Current	NO – Privately Owned NO – Privately Owned	Available Available Available	No No			1	1			
Yucca Valley 750	501 PALM AVE 501 PALM AVE	92284 92284	058739144 058739145	MHDR MHDR	R R-M-10 R R-M-10	n/a	10 10	0.094697 Vacant	Yes - Current	NO – Privately Owned  NO – Privately Owned	Available Available	No No			1	1			
,	501 PALM AVE 501 PALM AVE	92284 92284	058739146 058739147	MHDR MHDR	R R-M-10 R R-M-10	,	10 10		Yes - Current Yes - Current	NO – Privately Owned NO – Privately Owned	Available Available	No No			1	1			
,	501 PALM AVE ESERT SKY DR AND VILLAGE	92284 92284	058739148 058743113	MHDR MHDR	R R-M-10 R R-M-10	· '	10 10	0.094697 Vacant 0.086142 Vacant		NO – Privately Owned NO – Privately Owned	Available Available	No No			1	1 1			
Yucca Valley DE	ESERT SKY DR AND VILLAGE ESERT SKY DR AND VILLAGE	92284 92284	058743112 058743111	MHDR MHDR	R R-M-10 R R-M-10	n/a	10 10	0.086135 Vacant	Yes - Current	NO – Privately Owned NO – Privately Owned	Available Available	No No			1	1			
Yucca Valley DE	DESERT SKY DR ESERT SKY DR AND VILLAGE	92284 92284	058743110 058743177	MHDR MHDR	R R-M-10 R R-M-10	n/a	10	0.142008 Vacant	Yes - Current	NO – Privately Owned NO – Privately Owned	Available Available	No No			2	1 2			
Yucca Valley DE	ALM AVE AND DESERT SKY D ESERT SKY DR AND VILLAGE	92284 92284	058743213	MHDR		n/a	10	0.091731 Vacant	Yes - Current	NO – Privately Owned NO – Privately Owned	Available Available	No No			1	1			
Yucca Valley DE	ESERT SKY DR AND VILLAGE ESERT SKY DR AND VILLAGE ESERT SKY DR AND VILLAGE	92284 92284 92284	058743214 058743215 058743216	MHDR MHDR MHDR	R R-M-10 R R-M-10 R R-M-10	n/a	10 10	0.095499 Vacant	Yes - Current	NO – Privately Owned NO – Privately Owned NO – Privately Owned	Available Available Available	No No			1	1 1			
Yucca Valley DE	ESERT SKY DR AND VILLAGE ESERT SKY DR AND VILLAGE ESERT SKY DR AND VILLAGE	92284 92284 92284	058743217	MHDR MHDR	R R-M-10 R R-M-10	n/a	10	0.095487 Vacant	Yes - Current	NO – Privately Owned NO – Privately Owned NO – Privately Owned	Available Available	No No			1	1			
Yucca Valley DE	ESERT SKY DR AND VILLAGE ESERT SKY DR AND VILLAGE	92284 92284	058743220 058743220 058743123	MHDR MHDR	R R-M-10 R R-M-10	n/a	10	0.095468 Vacant	Yes - Current	NO – Privately Owned NO – Privately Owned NO – Privately Owned	Available Available Available	No No			1	1			
Yucca Valley 750	501 PALM AVE	92284 92284	058739153 058739142	MHDR	R R-M-10 R R-M-10	n/a	10	0.094697 Vacant	Yes - Current	NO – Privately Owned NO – Privately Owned	Available Available	No No			1	1			
,	501 PALM AVE 501 PALM AVE	92284 92284	058739154 058739155	MHDR MHDR	R R-M-10 R R-M-10	, -	10 10			NO – Privately Owned NO – Privately Owned	Available Available	No No			1	1			
Yucca Valley 750	501 PALM AVE 501 PALM AVE	92284 92284	058739156 058739157	MHDR MHDR	R R-M-10 R R-M-10	n/a	10 10			NO – Privately Owned NO – Privately Owned	Available Available	No No			2	2			
Yucca Valley 750	501 PALM AVE 501 PALM AVE	92284 92284	058739164 058739158	MHDR MHDR	R R-M-10 R R-M-10	n/a	10		Yes - Current	NO – Privately Owned NO – Privately Owned	Available Available	No No			1	1			
Yucca Valley DE	419 PALM AVE ESERT SKY DR AND VILLAGE	92284 92284	058743169 058743118	MHDR MHDR	R R-M-10 R R-M-10	n/a	10	0.098365 Vacant	Yes - Current	NO – Privately Owned NO – Privately Owned	Available Available	No			1	1			
Yucca Valley DE	ESERT SKY DR AND VILLAGE ESERT SKY DR AND VILLAGE 501 PALM AVE	92284 92284	058743212 058743124 058739125	MHDR MHDR MHDR	R R-M-10 R R-M-10 R R-M-10	n/a	10 10	0.093324 Vacant	Yes - Current	NO – Privately Owned NO – Privately Owned NO – Privately Owned	Available Available Available	No No			1	1 1			
Yucca Valley 750	501 PALM AVE ESERT SKY DR AND VILLAGE	92284 92284 92284	058739124 058743230	MHDR MHDR	R R-M-10 R R-M-10	n/a	10	0.101964 Vacant	Yes - Current	NO – Privately Owned NO – Privately Owned	Available Available Available	No No			2	2			
Yucca Valley 750	501 PALM AVE	92284 92284	058743230 058739159 058739106	MHDR	R R-M-10 R R-M-10	n/a	10	0.094697 Vacant	Yes - Current	NO – Privately Owned NO – Privately Owned NO – Privately Owned	Available Available Available	No No			1 2	1			
Yucca Valley VIA	A REAL LN AND DESERT SKY A REAL LN AND DESERT SKY	92284 92284		MHDR MHDR	R R-M-10 R R-M-10	n/a	10 10		Yes - Current	NO – Privately Owned NO – Privately Owned	Available Available	No No			2 2	2			
Yucca Valley VIA	A REAL LN AND DESERT SKY A REAL LN AND DESERT SKY	92284 92284		MHDR MHDR	R R-M-10 R R-M-10	n/a	10 10		Yes - Current	NO – Privately Owned NO – Privately Owned	Available Available	No No			2	2			
	A REAL LN AND DESERT SKY A REAL LN AND DESERT SKY	92284 92284	058743235 058743210	MHDR MHDR	R R-M-10 R R-M-10	,	10 10			NO – Privately Owned NO – Privately Owned	Available Available	No No			2	2			
Yucca Valley VIA	A REAL LN AND DESERT SKY A REAL LN AND DESERT SKY	92284 92284	058743209 058743208	MHDR MHDR	R R-M-10 R R-M-10	n/a	10 10	0.095183 Vacant	Yes - Current	NO – Privately Owned NO – Privately Owned	Available Available	No No			1	1			
Yucca Valley VIA	A REAL LN AND DESERT SKY A REAL LN AND DESERT SKY	92284 92284			R R-M-10 R R-M-10	n/a	10	0.095416 Vacant	Yes - Current	NO – Privately Owned NO – Privately Owned	Available Available	No No			1	1 1			
Yucca Valley VIA	A REAL LN AND DESERT SKY A REAL LN AND DESERT SKY A REAL LN AND DESERT SKY	92284 92284 92284	058743205 058743204 058743211	MHDR MHDR MHDR	R R-M-10 R R-M-10 R R-M-10	n/a	10	0.095652 Vacant	Yes - Current	NO – Privately Owned NO – Privately Owned NO – Privately Owned	Available Available Available	No No			1	1			
Yucca Valley VIA	A REAL LN AND DESERT SKY 501 PALM AVE	92284 92284 92284	058743125 058739130	MHDR MHDR	R R-M-10 R R-M-10	n/a	10	0.093924 Vacant	Yes - Current	NO – Privately Owned NO – Privately Owned NO – Privately Owned	Available Available Available	No No			1	1			
Yucca Valley 750	501 PALM AVE 501 PALM AVE	92284 92284	058739126 058739123	MHDR MHDR	R R-M-10 R R-M-10	n/a	10	0.086088 Vacant	Yes - Current	NO – Privately Owned NO – Privately Owned	Available Available	No No			1	1			
Yucca Valley 750	501 PALM AVE A REAL LN AND DESERT SKY	92284 92284	058739160 058743119	MHDR	R R-M-10	n/a	10	0.094697 Vacant	Yes - Current	NO – Privately Owned NO – Privately Owned	Available Available	No No			1 1	1			
	A REAL LN AND DESERT SKY 501 PALM AVE	92284 92284	058743126 058739122	MHDR MHDR	R R-M-10 R R-M-10	, -	10 10	0.095254 Vacant 0.086088 Vacant		NO – Privately Owned NO – Privately Owned	Available Available	No No			1	1			
Yucca Valley VIA Yucca Valley VIA	A REAL LN AND DESERT SKY A REAL LN AND DESERT SKY	92284 92284	058743120 058743229	MHDR	R R-M-10 R R-M-10	n/a n/a	10 10	0.09334 Vacant 0.110689 Vacant	Yes - Current Yes - Current	NO – Privately Owned NO – Privately Owned	Available Available	No No			2	1 2			
Yucca Valley VIA	A REAL LN AND DESERT SKY A REAL LN AND DESERT SKY	92284 92284	058743127 058743128	MHDR MHDR	R R-M-10 R R-M-10	n/a	10 10	0.086195 Vacant	Yes - Current	NO – Privately Owned NO – Privately Owned	Available Available	No No			1	1			
Yucca Valley VIA	A REAL LN AND DESERT SKY A REAL LN AND DESERT SKY	92284 92284	058743129 058743130	MHDR MHDR	R R-M-10 R R-M-10	n/a	10 10	0.086185 Vacant	Yes - Current	NO – Privately Owned NO – Privately Owned	Available Available	No No			1	1 1			
Yucca Valley VIA	A REAL LN AND DESERT SKY A REAL LN AND DESERT SKY	92284 92284	058743131 058743132 058743133	MHDR MHDR MHDR	R R-M-10 R R-M-10 R R-M-10	n/a	10 10	0.086178 Vacant	Yes - Current	NO – Privately Owned NO – Privately Owned	Available Available Available	No No			1	1 1			
Yucca Valley VIA	A REAL LN AND DESERT SKY A REAL LN AND DESERT SKY A REAL LN AND DESERT SKY	92284 92284 92284	058743133 058743134 058743135		R R-M-10	n/a	10	<u> </u>	Yes - Current	NO – Privately Owned NO – Privately Owned NO – Privately Owned	Available Available Available	No No			1	1 1			
Yucca Valley 0 S	STARDUST A REAL LN AND DESERT SKY	92284 92284	058743133 058708138 058743228	MHDR MHDR	R R-M-10 R R-M-10	n/a	10	0.973927 Vacant	Yes - Current	NO – Privately Owned NO – Privately Owned NO – Privately Owned	Available Available Available	No No			8 2	8			
Yucca Valley VIA	A REAL LN AND DESERT SKY A REAL LN AND DESERT SKY	92284 92284	058743227 058743226	MHDR MHDR	R R-M-10 R R-M-10	n/a	10	0.103409 Vacant	Yes - Current	NO – Privately Owned NO – Privately Owned	Available Available	No No			2 2	2			
Yucca Valley VIA Yucca Valley VIA	A REAL LN AND DESERT SKY A REAL LN AND DESERT SKY	92284 92284	058743225 058743224	MHDR MHDR	R R-M-10 R R-M-10	n/a n/a	10	0.103394 Vacant 0.103386 Vacant	Yes - Current Yes - Current	NO – Privately Owned NO – Privately Owned	Available Available	No No			2	2			
Yucca Valley VIA	A REAL LN AND DESERT SKY A REAL LN AND DESERT SKY	92284 92284	058743223 058743222	MHDR MHDR	R R-M-10 R R-M-10	n/a	10 10	0.086147 Vacant	Yes - Current	NO – Privately Owned NO – Privately Owned	Available Available	No No			2	2			
Yucca Valley VIA	A REAL LN AND DESERT SKY A REAL LN AND DESERT SKY	92284 92284	058743136 058743137	MHDR MHDR	R R-M-10 R R-M-10	n/a	10 10	0.08615 Vacant	Yes - Current	NO – Privately Owned NO – Privately Owned	Available Available	No No			1	1			
Yucca Valley 0 C	126 CHEMEHUEVI WAY CHEMEHUEVI WAY	92284 92284	058607301 058607213	MHDR	R R-M-10 R R-M-10	n/a	10 10	0.216943 Vacant	Yes - Current	NO – Privately Owned NO – Privately Owned	Available Available	No No			2	3			
Yucca Valley 0 C	KATJE WAY CHEMEHUEVI WAY	92284 92284	058607203 058607212	MHDR MHDR	R R-M-10 R R-M-10	n/a	10 10	0.216942 Vacant	Yes - Current	NO – Privately Owned NO – Privately Owned	Available Available	No No			2	2			
Yucca Valley 0 S	KATJE WAY SANTA FE TRL	92284 92284	058607215 058613113 058607312	MHDR OTCR MHDR	R R-M-10 R OTC/R R R-M-10	n/a	10 24	0.351879 Vacant	Yes - Current	NO – Privately Owned NO – Privately Owned	Available Available	No No			7	7			
Yucca Valley 746	455 LA HONDA 460 CHEMEHUEVI WAY LA HONDA WAY	92284 92284 92284	058607312 058607304 058607311	MHDR MHDR	R R-M-10 R R-M-10 R R-M-10	n/a	10 10	0.21582 Vacant	Yes - Current	NO – Privately Owned NO – Privately Owned NO – Privately Owned	Available Available Available	No No			2 2	2			
Yucca Valley 74	470 CHEMEHUEVI WAY	92284 92284 92284	058607305	MHDR MDR	R R-M-10	n/a	10	0.21582 Vacant	Yes - Current	NO – Privately Owned NO – Privately Owned NO – Privately Owned	Available Available	No No		1	2	2			
Yucca Valley 0 P	PUEBLO TRL 5975 TWENTYNINE PALMS H	92284 92284	058613112 058613109 058631204	MDR	R C-MU	n/a	40 40	0.23873 Vacant	Yes - Current	NO – Privately Owned NO – Privately Owned NO – Privately Owned	Available Available Available	No No		1	8	8			
Yucca Valley 559	5944 SANTA FE TRL AIRLANE DRIVE	92284 92284	058630204	OTCR MHDR	R OTC/R R-M-10	n/a	24	0.20883 Vacant	Yes - Current	NO – Privately Owned NO – Privately Owned	Available Available	No No			4 2	4			
Yucca Valley PA	ALO ALTO AVE AND YUCCA T	92284 92284	059528202 059518202	MHDR MHDR	R R-M-10 R R-M-10	n/a	10 10	0.504439 Vacant	Yes - Current	NO – Privately Owned YES – Other Publicly-Owne	Available	No No			4	4			
Yucca Valley 725 Yucca Valley 0 Y	257 PALO ALTO AVE YUCCA TRL	92284 92284	059528205 059518209	MHDR	R R-M-10 R R-M-10	n/a	10 10	0.504393 Vacant 0.413187 Vacant	Yes - Current Yes - Current	NO – Privately Owned NO – Privately Owned	Available Available	No No			4	4			
	ALO ALTO AVE AND YUCCA T PALO ALTO AVE	92284 92284					10 10			NO – Privately Owned NO – Privately Owned	Available Available	No No			1 4	1 4			

Jurisdiction Name	Site Address/Intersection	5 Digit ZIP Code	Assessor Parcel Number	Consolidat ed Sites  General Plan Designation (Current)	Zoning Designation (Current)	Minimum Density Allowed (units/acre)	Max Density Allowed (units/acre)	Parcel Size (Acres) Existing Use/Vacancy	Infrastructure	e Publicly-Owned	Site Status	Identified in Last/Last Two Planning Cycle(s)	Lower Income Mode Capacity Income C	rate Above Moderate apacity Income Capacit		Optional Information1	Optional Information2	Optional Information3
Yucca Valley Yucca Valley Yucca Valley	57367 LUPINE DR 57353 LUPINE DR 0 LUPINE DR	92284 92284 92284	059518213 059518212 059518211	2 MH	DR R-M-10	n/a	10	0.411245 Vacant 0.266215 Vacant 0.230641 Vacant	Yes - Current	NO – Privately Owned NO – Privately Owned NO – Privately Owned	Available Available Available	No No No		2 2	2			
Yucca Valley Yucca Valley	PALO ALTO AVE AND YUCCA T 7120 PALO ALTO AVE	92284 92284	059528206 059528212	2 MH	DR R-M-10	n/a	10	0.50439 Vacant 0.672174 Vacant	Yes - Current	NO – Privately Owned NO – Privately Owned	Available Available	No No		5	5			
Yucca Valley Yucca Valley Yucca Valley	0 WARREN VISTA AVE 0 WARREN VISTA AVE 0 WARREN VISTA AVE	92284 92284 92284	060160101 060160102 060160103	MU-	-TC C-ML	n/a	40	0.343999 Vacant 0.341481 Vacant 0.341481 Vacant	Yes - Current	NO – Privately Owned NO – Privately Owned NO – Privately Owned	Available Available Available	No No		11 12 11	11 12			
Yucca Valley Yucca Valley	0 WARREN VISTA AVE 0 WARREN VISTA AVE	92284 92284	060160105 060160106	MU- MU-	-TC C-MU	n/a n/a	40 40	0.334913 Vacant 0.37118 Vacant	Yes - Current Yes - Current	NO – Privately Owned NO – Privately Owned	Available Available	No No		11 12	11 12			
Yucca Valley Yucca Valley Yucca Valley	0 WARREN VISTA AVE 0 WARREN VISTA AVE 0 WARREN VISTA AVE	92284 92284 92284	060160119 060160113 060160112	MU-	-TC C-ML	n/a	40	0.342204 Vacant 0.317388 Vacant 0.350273 Vacant	Yes - Current	NO – Privately Owned NO – Privately Owned NO – Privately Owned	Available Available Available	No No		11 11	11 11			
Yucca Valley Yucca Valley	0 ANTELOPE TRL 0 ANTELOPE TRL	92284 92284	059508105 059508107	5	C C-ML	n/a	40	1.095518 Vacant 0.762412 Vacant	Yes - Current	NO – Privately Owned NO – Privately Owned NO – Privately Owned	Available Available Available	No No	17 12	12		Fire hazards Fire hazards, flooding		
Yucca Valley Yucca Valley	SAGE AVE AND TWENTYNINE  0 TWENTYNINE PALMS HWY	92284 92284	059511103 059511113	3	C C-MU	n/a	40	0.596574 Vacant 0.804989 Vacant	Yes - Current	NO – Privately Owned NO – Privately Owned	Available Available	No No	10		13	Fire hazards Fire hazards		
Yucca Valley Yucca Valley Yucca Valley	RABBIT TRL AND GRAND AVE 56781 ANTELOPE TRL 0 ANTELOPE TR	92284 92284 92284	059511114 059511126 059511130	5	C C-MU C C-MU C C-MU	n/a	40	1.831099 Vacant 0.547271 Vacant 0.682968 Vacant	Yes - Current	NO – Privately Owned NO – Privately Owned NO – Privately Owned	Available Available Available	No No	9		g	Fire hazards Fire hazards, flooding Fire hazards, flooding		
Yucca Valley Yucca Valley	0 HILTON AVE YUCCA TRL AND WARREN VIS	92284 92284	060101104 060101105	MU- MU-	-TC C-MU	n/a n/a	40 40	3.949762 Vacant 5.005968 Vacant	Yes - Current Yes - Current	NO – Privately Owned NO – Privately Owned	Available Available	No No	12 23		12	Flooding Flooding		
Yucca Valley Yucca Valley Yucca Valley	0 29 PALMS HWY 0 TWENTYNINE PALMS HWY 0 BALSA AVE	92284 92284 92284	060101114 060101115 060141603	MU-	-TC C-ML	n/a	40	1.116846 Vacant 5.537489 Vacant 0.846097 Vacant		NO – Privately Owned NO – Privately Owned NO – Privately Owned	Available Available Available	No No	18 89 14		18 89			
Yucca Valley Yucca Valley	0 ANTELOPE TRL 0 BALSA AVE	92284 92284	059508102 060141604	MU-	C C-MU	n/a n/a	40	0.548059 Vacant 1.464003 Vacant	Yes - Current Yes - Current	NO – Privately Owned NO – Privately Owned	Available Available	No No	9 24		24	Fire hazards, flooding		
Yucca Valley Yucca Valley	0 TWENTYNINE PALMS HWY 7345 INCA TRL	92284 92284 92284	060101126 058608108 058632112	0	TIC OTI/O	n/a	30	2.319538 Vacant 0.87335 Vacant	Yes - Current	NO – Privately Owned NO – Privately Owned YES – Town-Owned	Available Available Available	No No	37 9			Fire hazards, flooding Fire hazards		
Yucca Valley Yucca Valley Yucca Valley	WAMEGO TRL AND YUCCA TR	92264	058032112	Z OTK	VIO OTIVIC	ilya	40	0.666876 Vacant	Yes - Current	YES - TOWII-OWIIEd	Available	INO	21		21	Fire fidzarus		
Yucca Valley Yucca Valley																		
Yucca Valley Yucca Valley Yucca Valley																		
Yucca Valley Yucca Valley																		
Yucca Valley Yucca Valley Yucca Valley																		
Yucca Valley Yucca Valley																		
Yucca Valley Yucca Valley																		
Yucca Valley Yucca Valley Yucca Valley																		
Yucca Valley Yucca Valley																		
Yucca Valley Yucca Valley Yucca Valley																		
Yucca Valley Yucca Valley																		
Yucca Valley Yucca Valley																		
Yucca Valley Yucca Valley Yucca Valley																		
Yucca Valley Yucca Valley																		
Yucca Valley Yucca Valley Yucca Valley																		
Yucca Valley Yucca Valley																		
Yucca Valley Yucca Valley Yucca Valley																		
Yucca Valley Yucca Valley																		
Yucca Valley Yucca Valley																		
Yucca Valley Yucca Valley Yucca Valley																		
Yucca Valley Yucca Valley																		
Yucca Valley Yucca Valley Yucca Valley																		
Yucca Valley Yucca Valley																		
Yucca Valley Yucca Valley Yucca Valley																		
Yucca Valley Yucca Valley Yucca Valley																		
Yucca Valley Yucca Valley																		
Yucca Valley Yucca Valley Yucca Valley																		
Yucca Valley Yucca Valley																		
Yucca Valley Yucca Valley Yucca Valley																		
Yucca Valley Yucca Valley Yucca Valley																		
Yucca Valley Yucca Valley																		
Yucca Valley Yucca Valley Yucca Valley																		
Yucca Valley Yucca Valley																		
Yucca Valley Yucca Valley																		
Yucca Valley Yucca Valley Yucca Valley																		
Yucca Valley Yucca Valley																		
Yucca Valley Yucca Valley																		
Yucca Valley						L			1	1		1			1			

Jurisdiction Name	Site 5 Digit ZIP	Assessor Parcel (	Consolidat General Plan Designation	Zoning Designation	Minimum Density	Max Density Allowed (units/acre)	Existing Infrastructure	Publicly-Owned	Site Status	Identified in Last/Last Two Planning Cycle(s)	Lower Income	Moderate	Above Moderate Income Capacity	Total Capacity	Optional	Optional	Optional
Yucca Valley	Address/Intersection Code	Number	ed Sites Designation (Current)	(Current)	Allowed (units/acre) A	Allowed (units/acre)	Use/Vacancy			Two Planning Cycle(s)	Capacity	Income Capacity	Income Capacity	- com capacity	Information1	Information2	Information3
Yucca Valley Yucca Valley Yucca Valley																	
Yucca Valley Yucca Valley																	
Yucca Valley Yucca Valley Yucca Valley																	
Yucca Valley Yucca Valley																	
Yucca Valley Yucca Valley Yucca Valley																	
Yucca Valley Yucca Valley Yucca Valley																	
Yucca Valley Yucca Valley Yucca Valley																	
Yucca Valley Yucca Valley																	
Yucca Valley Yucca Valley Yucca Valley																	
Yucca Valley Yucca Valley Yucca Valley Yucca Valley																	
Yucca Valley Yucca Valley Yucca Valley																	
Yucca Valley Yucca Valley Vucca Valley																	
Yucca Valley Yucca Valley Yucca Valley																	
Yucca Valley Yucca Valley Yucca Valley																	
Yucca Valley Yucca Valley																	
Yucca Valley Yucca Valley Yucca Valley																	
Yucca Valley Yucca Valley																	
Yucca Valley Yucca Valley Yucca Valley																	
Yucca Valley Yucca Valley																	
Yucca Valley Yucca Valley Yucca Valley																	
Yucca Valley Yucca Valley Yucca Valley																	
Yucca Valley Yucca Valley																	
Yucca Valley Yucca Valley Yucca Valley																	
Yucca Valley Yucca Valley																	
Yucca Valley Yucca Valley Yucca Valley																	
Yucca Valley Yucca Valley																	
Yucca Valley Yucca Valley Yucca Valley																	
Yucca Valley Yucca Valley Yucca Valley																	
Yucca Valley Yucca Valley																	
Yucca Valley Yucca Valley Yucca Valley																	
Yucca Valley Yucca Valley																	
Yucca Valley Yucca Valley Yucca Valley																	
Yucca Valley Yucca Valley																	
Yucca Valley Yucca Valley Yucca Valley																	
Yucca Valley Yucca Valley Yucca Valley																	
Yucca Valley Yucca Valley																	
Yucca Valley Yucca Valley Yucca Valley																	
Yucca Valley Yucca Valley																	
Yucca Valley Yucca Valley Yucca Valley																	
Yucca Valley Yucca Valley																	
Yucca Valley Yucca Valley Yucca Valley																	
Yucca Valley Yucca Valley Yucca Valley																	
Yucca Valley Yucca Valley																	
Yucca Valley Yucca Valley Yucca Valley																	
Yucca Valley Yucca Valley																	
Yucca Valley Yucca Valley Yucca Valley																	
Yucca Valley																	

Jurisdiction Name	Site Address/Intersection	5 Digit ZIP Code	Assessor Parcel Number	Consolidat ed Sites	General Plan Designation (Current)	Zoning Designation (Current)	Minimum Density Allowed (units/acre)	Max Density Allowed (units/acre)	Parcel Size (Acres)	Existing Use/Vacancy	Infrastructure	Publicly-Owned	Site Status	Identified in Last/Last Two Planning Cycle(s)	Lower Income Capacity	Moderate Income Capacit	Above Moderate Income Capacity	Total Capacity	Optional Information1	Optional Information2	Optional Information3
Yucca Valley																					
Yucca Valley																					
Yucca Valley																					
Yucca Valley																					
Yucca Valley																					
Yucca Valley																					
Yucca Valley																					
Yucca Valley																					
Yucca Valley																					
Yucca Valley																					
Yucca Valley																					
Yucca Valley																					
Yucca Valley																					
Yucca Valley																					
Yucca Valley																					
Yucca Valley																					
Yucca Valley																					
Yucca Valley																					
Yucca Valley																					
Yucca Valley Yucca Valley																					
Yucca Valley																					
Yucca Valley																					
Yucca Valley																					
Yucca Valley																					
Yucca Valley																					

Table B: Candidate Sites Identified to be Rezoned to Accommodate Shortfall Housing Need, Table Starts in Cell A2

Series	Table B: Candid	date Sites Identified to be Rezon	ed to Accommodate Shortfall Housing	Need, Table	Starts in Co	ell A2												
	Jurisdiction		Assessor Very Low-		Moderate-	Above	Type of Shortfall	Parcel Size	Current General Plan		Proposed General Plan Pro	oposed Minimum	Maximum		Vacant/	Description	Optional	Optional Optional
		Site Address/Intersection	5 Digit ZIP Code Parcel Number Income	Low-Income	Income	Moderate-	Type of official		Designation	Current Zoning	(GP) Ze	Coning Density		Total Capacity	Nonvacant		Information1	Information2 Information
March   Marc						income					Designation	Allowed				Uses		
Market																		
No series																		
MAY 16	Yucca Valley																	
SCHOOL STATE OF THE COLUMN	Yucca Valley																	
Sentence																		
Service	Yucca Valley																	
Section	Yucca Valley																	
March   Marc	Yucca Valley																	
Color	Yucca Valley																	
### Company	Yucca Valley																	
Company	Yucca Valley																	
Company																		
Treeses																		
Company																		
	Yucca Valley																	
Company   Comp	Yucca Valley																	
STANDAY	Yucca Valley																	
March																		
No. 14	Yucca Valley																	
Care	Yucca Valley																	
No. 10																		
Second																		
March	Yucca Valley																	
No. 100																		
No. 19																		
Second																		
Name																		
Second	Yucca Valley																	
Second   S																		
Campaigness																		
March																		
Marchest																		
Tready	Yucca Valley																	
TROMER STATE OF THE PROPERTY O																		
The content																		
The state																		
No. 1965																		
No. 20   N	Yucca Valley																	
No. 20   N	Yucca Valley																	
Company   Comp	Yucca Valley																	
Case	Yucca Valley																	
Case Mark	Yucca Valley																	
Case Story																		
New York																		
Nace States  Nace																		
Mace Seller																		
Nees Mery	Yucca Valley																	
Neer Strikey	Yucca Valley																	
Manual	Yucca Valley																	
Your Grey																		
Year	Yucca Valley																	
Nace Visity Nace V	Yucca Valley																	
Yacca Viewy																		
Year Valley	rucca valley																	
Yacea Valley	Yucca Vallev																	
Yogo Valley	Yucca Valley																	
Vacca Valley	Yucca Valley																	
Yoca Valley Yoca V																		
Yucca Valley   <t< td=""><td></td><td></td><td></td><td></td><td></td><td></td><td></td><td></td><td></td><td></td><td></td><td></td><td></td><td></td><td></td><td></td><td></td><td></td></t<>																		
Yoca Valley																		
Yucoa Valley	Yucca Valley																	
Yuca Valley	Yucca Valley																	
Yuca Valley	Yucca Valley																	
Yuca Valley	Yucca Valley																	
Yuca Valley   <td< td=""><td>Yucca Valley</td><td></td><td></td><td></td><td></td><td></td><td></td><td></td><td></td><td></td><td></td><td></td><td></td><td></td><td></td><td></td><td></td><td></td></td<>	Yucca Valley																	
Yuca Valley   <td< td=""><td>Yucca Valley</td><td></td><td></td><td></td><td></td><td></td><td></td><td></td><td></td><td></td><td></td><td></td><td></td><td></td><td></td><td></td><td></td><td></td></td<>	Yucca Valley																	
Yucca Valley   <t< td=""><td>Yucca Valley</td><td></td><td></td><td></td><td></td><td></td><td></td><td></td><td></td><td></td><td></td><td></td><td></td><td></td><td></td><td></td><td></td><td></td></t<>	Yucca Valley																	
Yuca Valley   <td< td=""><td>rucca Valley</td><td></td><td></td><td></td><td></td><td></td><td></td><td></td><td></td><td></td><td></td><td></td><td></td><td></td><td></td><td></td><td></td><td></td></td<>	rucca Valley																	
Yucca Valley   <t< td=""><td>Yucca Valley</td><td></td><td></td><td></td><td></td><td></td><td></td><td></td><td></td><td></td><td></td><td></td><td></td><td></td><td></td><td></td><td></td><td></td></t<>	Yucca Valley																	
Yuca Valley         9 <td< td=""><td>Yucca Valley</td><td></td><td></td><td></td><td></td><td></td><td></td><td></td><td></td><td></td><td></td><td></td><td></td><td></td><td></td><td></td><td></td><td></td></td<>	Yucca Valley																	
Yucca Valley         6 <t< td=""><td>Yucca Valley</td><td></td><td></td><td></td><td></td><td></td><td></td><td></td><td></td><td></td><td></td><td></td><td></td><td></td><td></td><td></td><td></td><td></td></t<>	Yucca Valley																	
Yucca Valley   <t< td=""><td>Yucca Valley</td><td></td><td></td><td></td><td></td><td></td><td></td><td></td><td></td><td></td><td></td><td></td><td></td><td></td><td></td><td></td><td></td><td></td></t<>	Yucca Valley																	
Yucca Valley         9 <t< td=""><td>Yucca Valley</td><td></td><td></td><td></td><td></td><td></td><td></td><td></td><td></td><td></td><td></td><td></td><td></td><td></td><td></td><td></td><td></td><td></td></t<>	Yucca Valley																	
Yucca Valley	rucca Valley																	
Yucca Valley   <t< td=""><td>Yucca Vallev</td><td></td><td></td><td></td><td></td><td></td><td></td><td></td><td></td><td></td><td></td><td></td><td></td><td></td><td></td><td></td><td></td><td></td></t<>	Yucca Vallev																	
Yucca Valley   <t< td=""><td>Yucca Valley</td><td></td><td></td><td></td><td></td><td></td><td></td><td></td><td></td><td></td><td></td><td></td><td></td><td></td><td></td><td></td><td></td><td></td></t<>	Yucca Valley																	
Yucca Vallev	Yucca Valley																	
Yucca Valley Yucca Valley Yucca Valley Yucca Valley Yucca Valley	Yucca Valley																	
Yucca Valley Yucca Valley	rucca Valley																	
Yucca Valley	Yucca Vallev																	
	Yucca Valley																	

Jurisdiction	Cita Addysas/Interpretion	E Digit ZID Codo	Assessor	Very Low-	Moderate-	Above Moderate-	Type of Shortfall	Parcel Size	Current General Plan	Current Zoning	Proposed General Plan	Proposed	Minimum Density Allowed	Maximum	Total Canasity	Vacant/	Description of Existing	Optional	Optional	Optional
Name	Site Address/Intersection	5 Digit ZIP Code	Parcel Number	Very Low- Income	e Income	Income		(Acres)	Current General Plan Designation	Current Zoning	(GP) Designation	Proposed Zoning	Allowed	Density Allowed	Total Capacity	Nonvacant	Uses	Information1	Optional Information2	nformation3
Yucca Valley											Designation									
Yucca Valley																				
Yucca Valley																				
Yucca Valley Yucca Valley																				
Yucca Valley																				
Yucca Valley Yucca Valley																				
Yucca Valley Yucca Valley Yucca Valley Yucca Valley Yucca Valley Yucca Valley																				
Yucca Valley Yucca Valley																				
Yucca Valley																				
Yucca Valley Yucca Valley																				
Yucca Valley Yucca Valley																				
Yucca Valley																				
Yucca Valley Yucca Valley																				
Yucca Valley																				
Yucca Valley Yucca Valley																				
Yucca Valley Yucca Valley																				
Yucca Valley Yucca Valley																				
Yucca Valley																				
Yucca Valley Yucca Valley																				
Yucca Valley Yucca Valley																				
Yucca Valley																				
Yucca Valley Yucca Valley																				
Yucca Valley																				
Yucca Valley Yucca Valley																				
Yucca Valley																				
Yucca Valley Yucca Valley																				
Yucca Valley																				
Yucca Valley Yucca Valley																				
Yucca Valley																				
Yucca Valley Yucca Valley																				
Yucca Valley Yucca Valley																				
Yucca Valley																				
Yucca Valley Yucca Valley																				
Yucca Valley																				
Yucca Valley Yucca Valley																				
Yucca Valley Yucca Valley																				
Yucca Valley																				
Yucca Valley Yucca Valley																				
Yucca Valley																				
Yucca Valley Yucca Valley																				
Yucca Valley																				
Yucca Valley Yucca Valley																				
Yucca Valley Yucca Valley																				
Yucca Valley																				
Yucca Valley Yucca Valley																				
Yucca Valley																				
Yucca Valley Yucca Valley																				
Yucca Valley																				
Yucca Valley Yucca Valley																				
Yucca Valley Yucca Valley																				
Yucca Valley																				
Yucca Valley Yucca Valley																				
Yucca Valley Yucca Valley																				
Yucca Valley Yucca Valley																				
Yucca Valley																				
Yucca Valley Yucca Vallev																				
Yucca Valley																				
Yucca Valley Yucca Valley																				
Yucca Valley																				
Yucca Valley																				
Yucca Valley																				
Yucca Valley																				
Yucca Valley Yucca Valley																				
Yucca Valley																				
Yucca Valley Yucca Valley																				
Yucca Valley																				
Yucca Valley																				
Yucca Valley Yucca Valley																				
rucca valley																				

L. Carllaga				West La		Madazeta	Above	T (Ob. (fell	D 10'	0		Proposed	B	Minimum	Marker or		Variation 1	Description	0.11	0.00	0.11
Jurisdiction Name	Site Address/Intersection	5 Digit ZIP Code	Assessor Parcel Number	Income Lov	v-Income	Moderate- Income	Above Moderate- Income	Type of Shortfall	Parcel Size (Acres)	Current General Plan Designation	Current Zonling	General Plan (GP) Designation	Proposed Zoning	Density Allowed	Maximum Density Allowed	Total Capacity	Vacant/ Nonvacant	Description of Existing Uses	Optional Information1	Optional Information2	Optional Information3
Yucca Valley Yucca Valley												Besignation									
Yucca Valley Yucca Valley																					
Yucca Valley Yucca Valley																					
Yucca Valley Yucca Valley Yucca Valley																					
Yucca Valley Yucca Valley																					
Yucca Valley Yucca Valley Yucca Valley																					
Yucca Valley																					
Yucca Valley Yucca Valley																					
Yucca Valley Yucca Valley																					
Yucca Valley Yucca Valley																					
Yucca Valley Yucca Valley																					
Yucca Valley Yucca Valley																					
Yucca Valley																					
Yucca Valley Yucca Valley																					
Yucca Valley Yucca Valley																					
Yucca Valley Yucca Valley																					
Yucca Valley																					
Yucca Valley Yucca Valley																					
Yucca Valley Yucca Valley																					
Yucca Valley Yucca Valley																					
Yucca Valley Yucca Valley																					
Yucca Valley Yucca Valley																					
Yucca Valley																					
Yucca Valley Yucca Valley																					
Yucca Valley Yucca Valley																					
Yucca Valley Yucca Valley																					
Yucca Valley																					
Yucca Valley Yucca Valley																					
Yucca Valley Yucca Valley																					
Yucca Valley Yucca Valley Yucca Valley																					
Yucca Valley Yucca Valley																					
Yucca Valley																					
Yucca Valley Yucca Valley																					
Yucca Valley Yucca Valley Yucca Valley																					
Yucca Valley Yucca Valley																					
Yucca Valley Yucca Valley Yucca Valley																					
Yucca Valley Yucca Valley Yucca Valley																					
Yucca Valley																					
Yucca Valley Yucca Valley																					
Yucca Valley Yucca Valley																					
Yucca Valley Yucca Valley																					
Yucca Valley Yucca Valley																					
Yucca Valley																					
Yucca Valley Yucca Valley																					
Yucca Valley Yucca Valley																					
Yucca Valley Yucca Valley																					
Yucca Valley																					
Yucca Valley																					
Yucca Valley Yucca Valley																					
Yucca Valley																					
Yucca Valley Yucca Valley																					
Yucca Valley																					
Yucca Valley Yucca Valley Yucca Valley Yucca Valley																					
Yucca Valley Yucca Valley Yucca Valley																					
Yucca Valley Yucca Valley																					
Yucca Valley Yucca Valley Yucca Valley Yucca Valley																					
Yucca Valley																					
Yucca Valley Yucca Valley Yucca Valley Yucca Valley																					
Yucca Valley Yucca Valley																					

Jurisdiction	Cita Addysas/Interpretion	E Digit ZID Codo	Assessor	Very Low-	Moderate-	Above Moderate-	Type of Shortfall	Parcel Size	Current General Plan	Current Zoning	Proposed General Plan	Proposed	Minimum Density Allowed	Maximum	Total Canasity	Vacant/	Description of Existing	Optional	Optional	Optional
Name	Site Address/Intersection	5 Digit ZIP Code	Parcel Number	Very Low- Income	e Income	Income		(Acres)	Current General Plan Designation	Current Zoning	(GP) Designation	Proposed Zoning	Allowed	Density Allowed	Total Capacity	Nonvacant	Uses	Information1	Optional Information2	nformation3
Yucca Valley											Designation									
Yucca Valley																				
Yucca Valley																				
Yucca Valley Yucca Valley																				
Yucca Valley																				
Yucca Valley Yucca Valley																				
Yucca Valley Yucca Valley Yucca Valley Yucca Valley Yucca Valley Yucca Valley																				
Yucca Valley Yucca Valley																				
Yucca Valley																				
Yucca Valley Yucca Valley																				
Yucca Valley Yucca Valley																				
Yucca Valley																				
Yucca Valley Yucca Valley																				
Yucca Valley																				
Yucca Valley Yucca Valley																				
Yucca Valley Yucca Valley																				
Yucca Valley Yucca Valley																				
Yucca Valley																				
Yucca Valley Yucca Valley																				
Yucca Valley Yucca Valley																				
Yucca Valley																				
Yucca Valley Yucca Valley																				
Yucca Valley																				
Yucca Valley Yucca Valley																				
Yucca Valley																				
Yucca Valley Yucca Valley																				
Yucca Valley																				
Yucca Valley Yucca Valley																				
Yucca Valley																				
Yucca Valley Yucca Valley																				
Yucca Valley Yucca Valley																				
Yucca Valley																				
Yucca Valley Yucca Valley																				
Yucca Valley																				
Yucca Valley Yucca Valley																				
Yucca Valley Yucca Valley																				
Yucca Valley																				
Yucca Valley Yucca Valley																				
Yucca Valley																				
Yucca Valley Yucca Valley																				
Yucca Valley																				
Yucca Valley Yucca Valley																				
Yucca Valley Yucca Valley																				
Yucca Valley																				
Yucca Valley Yucca Valley																				
Yucca Valley																				
Yucca Valley Yucca Valley																				
Yucca Valley																				
Yucca Valley Yucca Valley																				
Yucca Valley Yucca Valley																				
Yucca Valley																				
Yucca Valley Yucca Valley																				
Yucca Valley Yucca Valley																				
Yucca Valley Yucca Valley																				
Yucca Valley																				
Yucca Valley Yucca Vallev																				
Yucca Valley																				
Yucca Valley Yucca Valley																				
Yucca Valley																				
Yucca Valley																				
Yucca Valley																				
Yucca Valley																				
Yucca Valley Yucca Valley																				
Yucca Valley																				
Yucca Valley Yucca Valley																				
Yucca Valley																				
Yucca Valley																				
Yucca Valley Yucca Valley																				
rucca valley																				

							Above					Proposed		Minimum				Description			
Jurisdiction Name	Site Address/Intersection	5 Digit ZIP Code	Assessor Parcel Number	Very Low- per Income	Low-Income	Moderate- Income	Above Moderate- Income	Type of Shortfall	Parcel Size (Acres)	Current General Plan Designation	Current Zoning	General Plan (GP) Designation	Proposed Zoning	Density Allowed	Maximum Density Allowed	Total Capacity	Vacant/ Nonvacant	Description of Existing Uses	Optional Information1	Optional Information2	Optional Information3
Yucca Valley																					
Yucca Valley																					
Yucca Valley Yucca Valley																					
Yucca Valley Yucca Valley																					
Yucca Valley																					
Yucca Valley Yucca Valley																					
Yucca Valley Yucca Valley																					
Yucca Valley																					
Yucca Valley Yucca Valley Yucca Valley Yucca Valley																					
Yucca Valley																					
Yucca Valley Yucca Valley																					
Yucca Valley																					
Yucca Valley Yucca Valley																					
Yucca Valley																					
Yucca Valley Yucca Valley																					
Yucca Valley																					
Yucca Valley																					
Yucca Valley																					
Yucca Valley Yucca Valley Yucca Valley Yucca Valley																					
Yucca Valley Yucca Valley																					
Yucca Valley																					
Yucca Valley																					
Yucca Valley																					
Yucca Valley Yucca Valley																					
Yucca Valley																					
Yucca Valley																					
Yucca Valley Yucca Valley																					
Yucca Valley Yucca Valley																					
Yucca Valley																					
Yucca Valley Yucca Valley																					
Yucca Valley																					
Yucca Valley																					
Yucca Valley Yucca Valley																					
Yucca Valley																					
Yucca Valley																					
Yucca Valley Yucca Valley																					
Yucca Valley																					
Yucca Valley																					
Yucca Valley Yucca Valley																					
Yucca Valley																					
Yucca Valley																					
Yucca Valley																					
Yucca Valley																					
Yucca Valley																					
Yucca Valley																					
Yucca Valley																					
Yucca Valley																					
Yucca Valley Yucca Valley Yucca Valley Yucca Valley																					
Yucca Valley																					
Yucca Valley																					
Yucca Valley Yucca Vallev																					
Yucca Valley																					
Yucca Valley																					
Yucca Valley Yucca Valley																					
Yucca Valley																					
Yucca Valley																					
Yucca Valley Yucca Valley																					
Yucca Valley																					
			•	•	•							•								<u> </u>	

Table C: Land Use, Table Starts in A2

Table C	Zoning Designation	
	(From Table A, Column G)	General Land Uses Allowed
R-HR		Hillside Residential (HR)
R-L-10		Rural Living (RL-10 or RL-5)
R-L-5		Rural Living (RL-10 or RL-5)
R-L-2.5		Rural Residential (RR-2.5, RR-1, RR-0.5)
R-L-1		Rural Residential (RR-2.5, RR-1, RR-0.5)
R-S-2		Low Density Residential (LDR)
R-S-3.5		Low Density Residential (LDR)
R-S-5		Low Density Residential (LDR)
R-M-4		Medium Density Residential (MDR)
R-M-8		Medium Density Residential (MDR)
R-M-10		Medium High Density Residential (MHDR)
R-M-14		Medium High Density Residential (MHDR)
C-MU		Mixed Use – Town Center (MU)
C-MU		Mixed Use – Civic Center (MU)
C-G		Commercial (C)
C-N		Commercial (C)

Zoning Designation (From Table A, Column G)	General Land Uses Allowed

Zoning Designation (From Table A, Column G)	General Land Uses Allowed

Zoning Designation (From Table A, Column G)	General Land Uses Allowed

Zoning Designation (From Table A, Column G)	General Land Uses Allowed

Zoning Designation (From Table A, Column G)	General Land Uses Allowed

Zoning Designation (From Table A, Column G)	General Land Uses Allowed

Zoning Designation (From Table A, Column G)	General Land Uses Allowed

Zoning Designation (From Table A, Column G)	General Land Uses Allowed

Zoning Designation (From Table A, Column G)	General Land Uses Allowed

Zoning Designation (From Table A, Column G)	General Land Uses Allowed

Zoning Designation (From Table A, Column G)	General Land Uses Allowed

Zoning Designation (From Table A, Column G)	General Land Uses Allowed